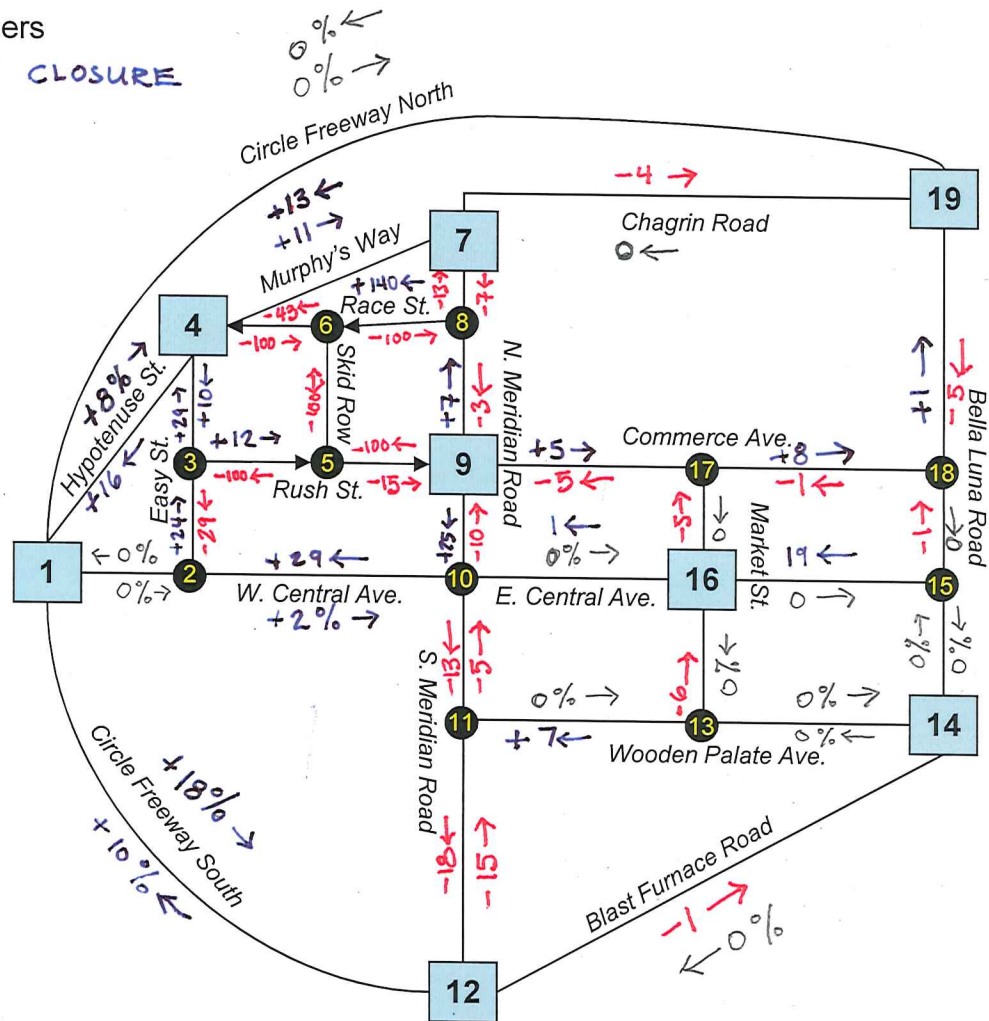


COMPLET SCENARIO + SKID ROW CLOSURE

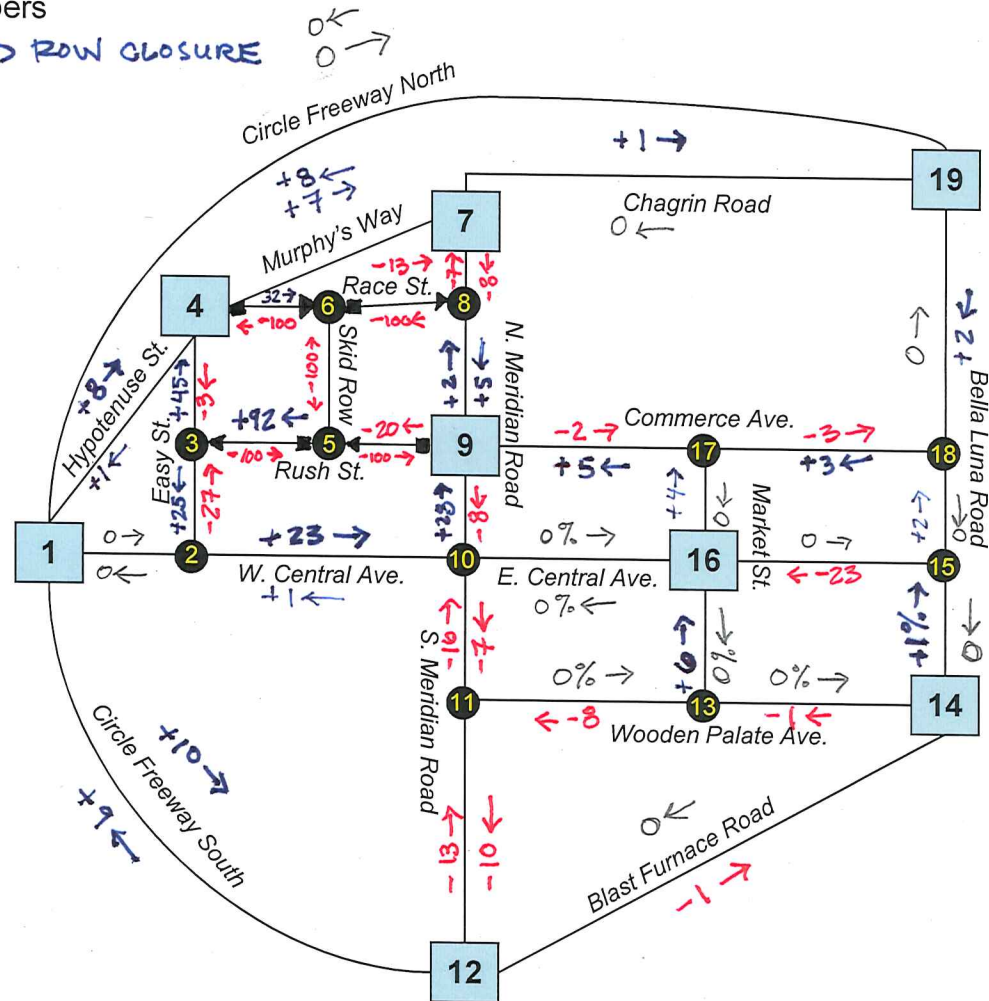
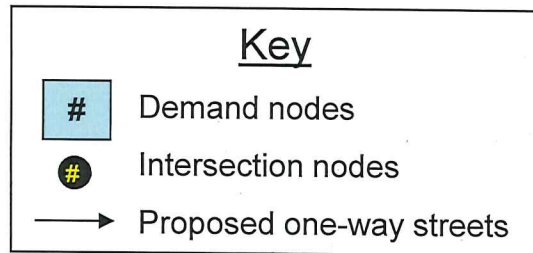


NUMBERS DEPICT % CHANGE IN VOLUME FROM BASELINE

Simpletown, Oregon

Roadway Network Names and Node Numbers

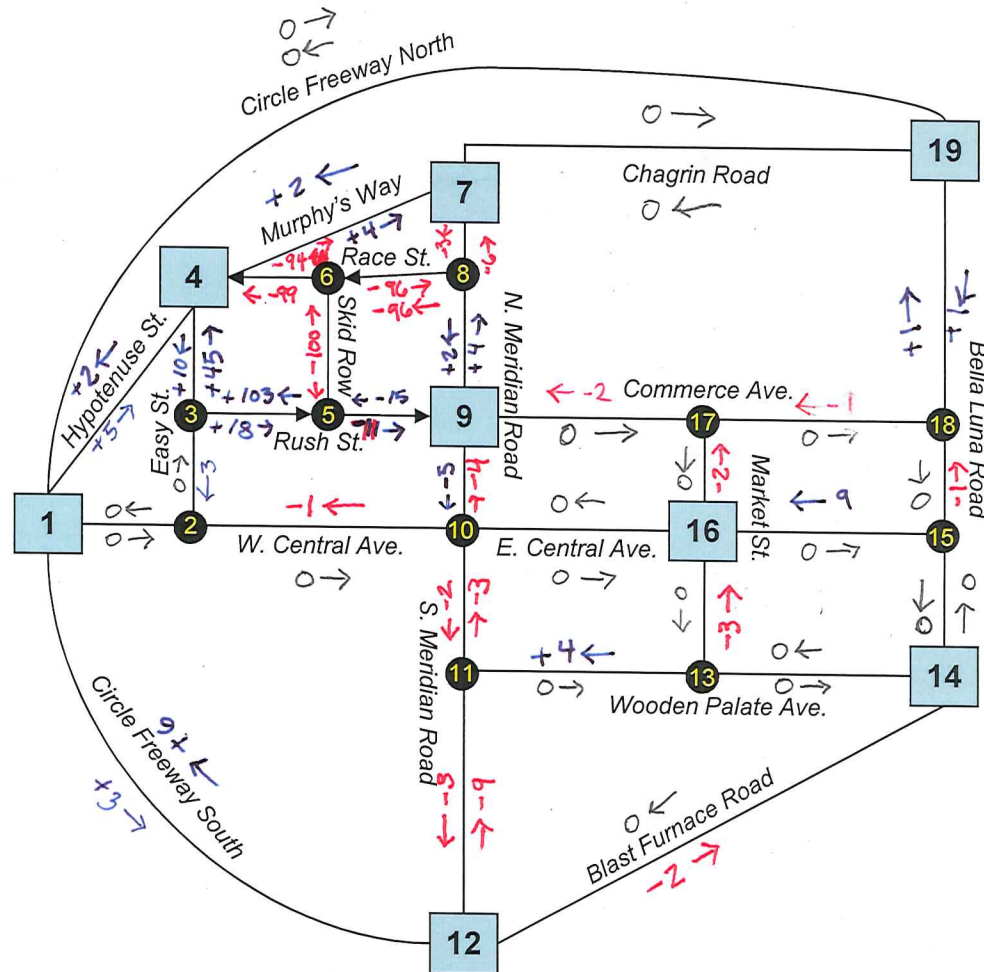
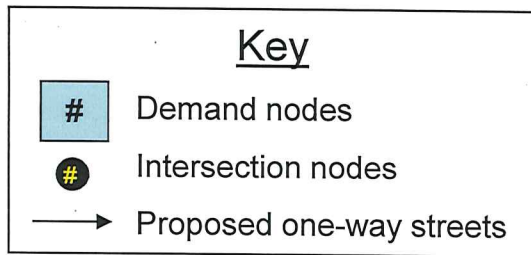
REVERSE COUPLET SCENARIO + SKID ROW CLOSURE



NUMBERS DEPICT % CHANGE IN VOLUME FROM BASELINE

Simpletown, Oregon

Roadway Network Names and Node Numbers



NUMBERS DEPICT % CHANGE IN VOLUME FROM BASELINE