

Login.html

Total Mapping Solutions- Login

totalyeti.com

NPTEL - Civil Engin... Build Fuzzy Systems... Java SE Developme... Traffic simulation in... scmilburn/traffic_si... Eclipse Packages | T... Eclipse + Java Deve... https://nptel.ac.in/c... Developing Real-TL...

Login

Email Address

Password

☐ Remember Me

[Forgot your password?](#)

LOGIN

Dashboard.html

Total Mapping Solutions

totalyeti.com

NPTEL - Civil Engin... Build Fuzzy Systems... Java SE Developme... Traffic simulation in... scmilburn/traffic_si... Eclipse Packages | T... Eclipse + Java Deve... https://nptel.ac.in/c... Developing Real-TL...

YETI

Home Well Data Configure Well Well Details

Search

Well Locations

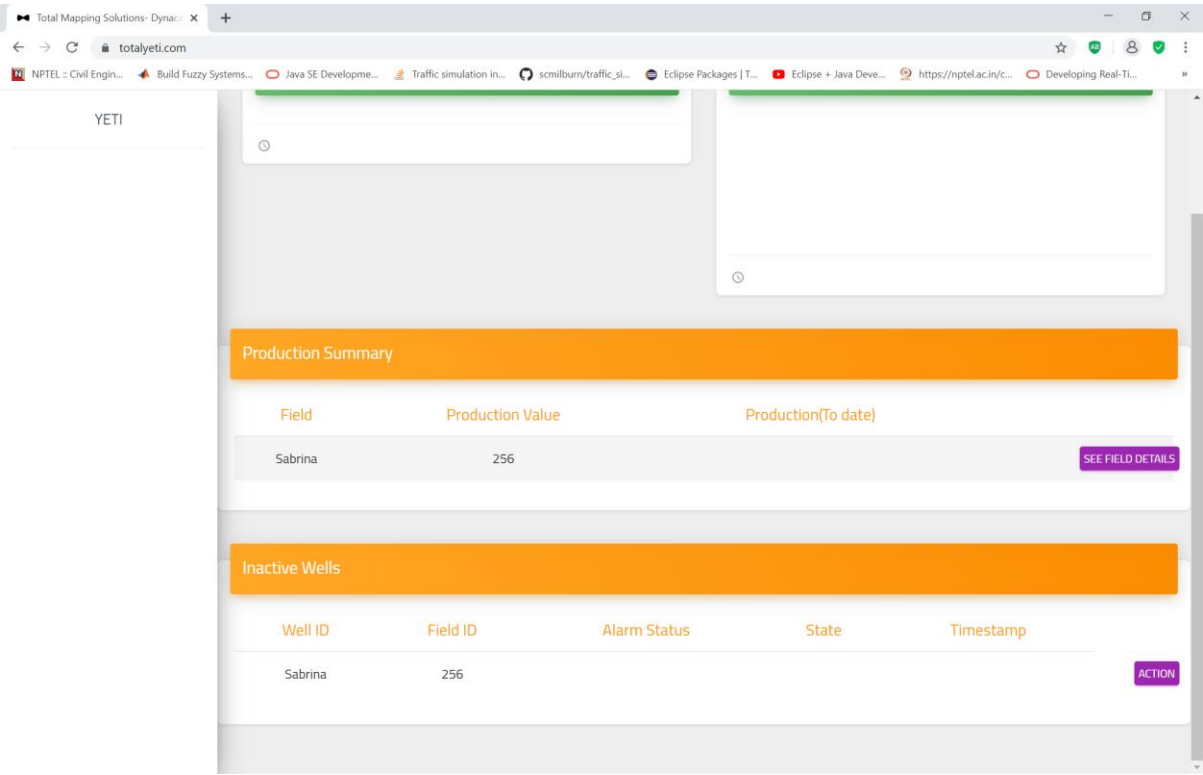
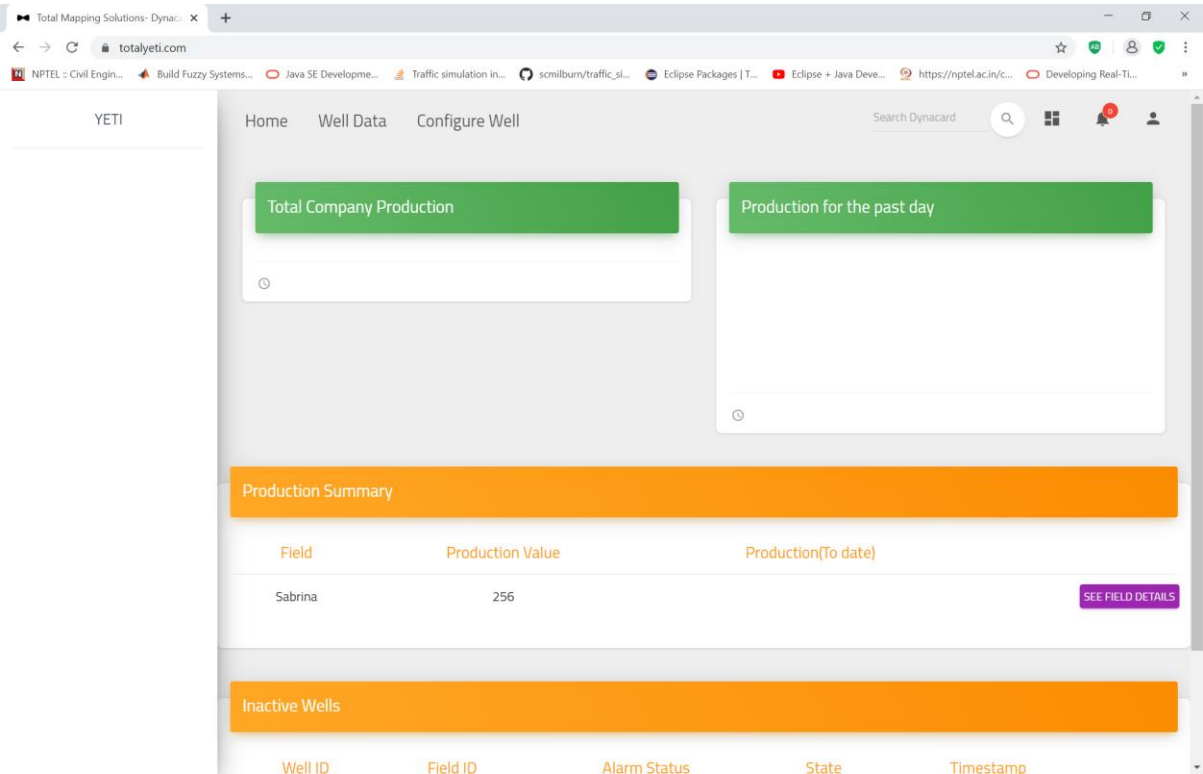
Total Production
25

VIEW PRODUCTION SUMMARY

Active Wells
25

Inactive Wells
25

Production_summary



Field-level-view.html (per field page)

Heritage Petroleum Company

Field 1

Well Information

Well ID	Status	Gross Production	Oil Content	Water Content	Production Method
A749	Inactive(display clear)	8748	74	96	Specify
A789	Active(display red)	250	251	252	Specify

GENERATE REPORT

Well Information

Well ID	Status	Gross Production	Oil Content	Water Content	Production Method
A749	Inactive(display clear)	8748	74	96	Specify
A789	Active(display red)	250	251	252	Specify

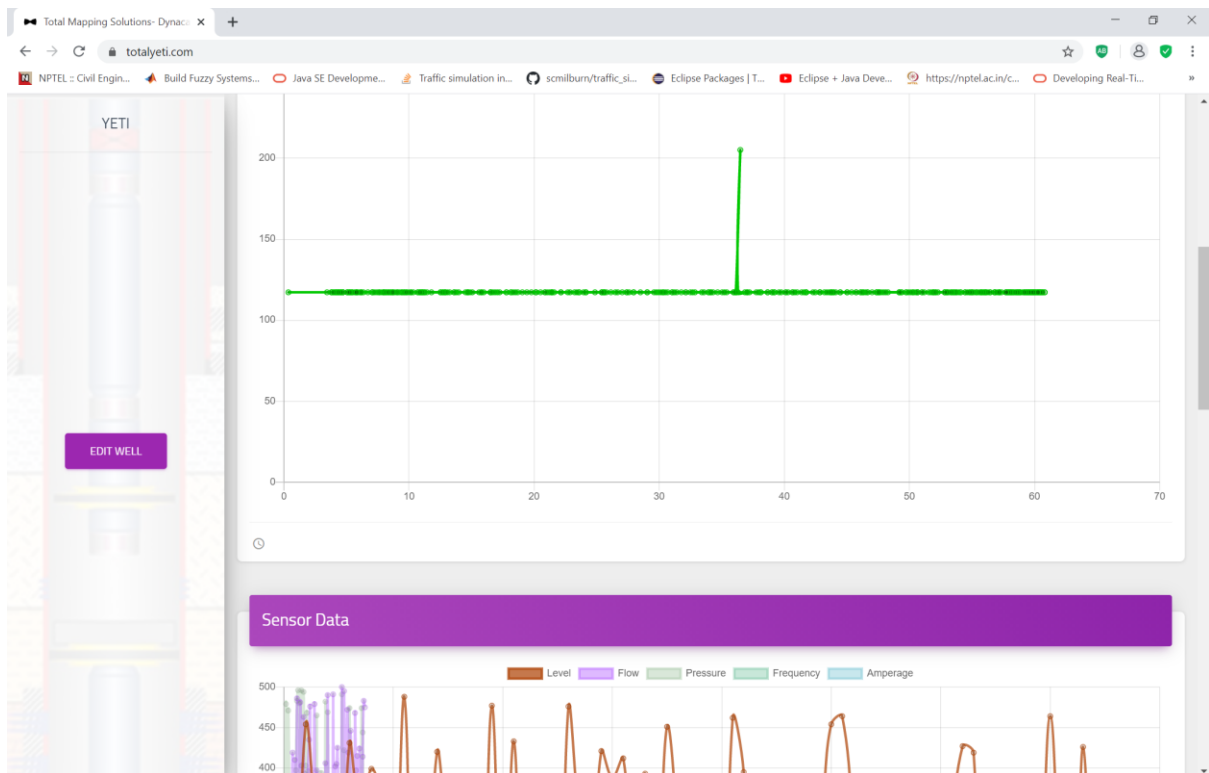
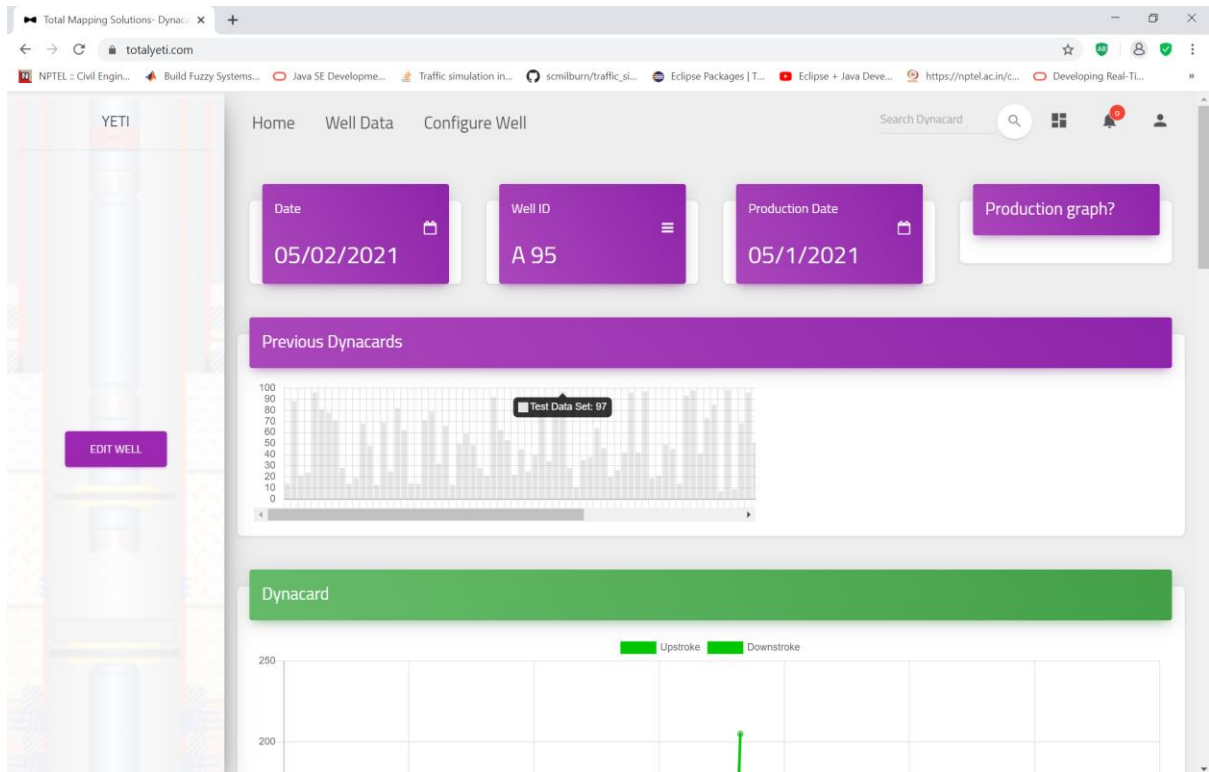
GENERATE REPORT

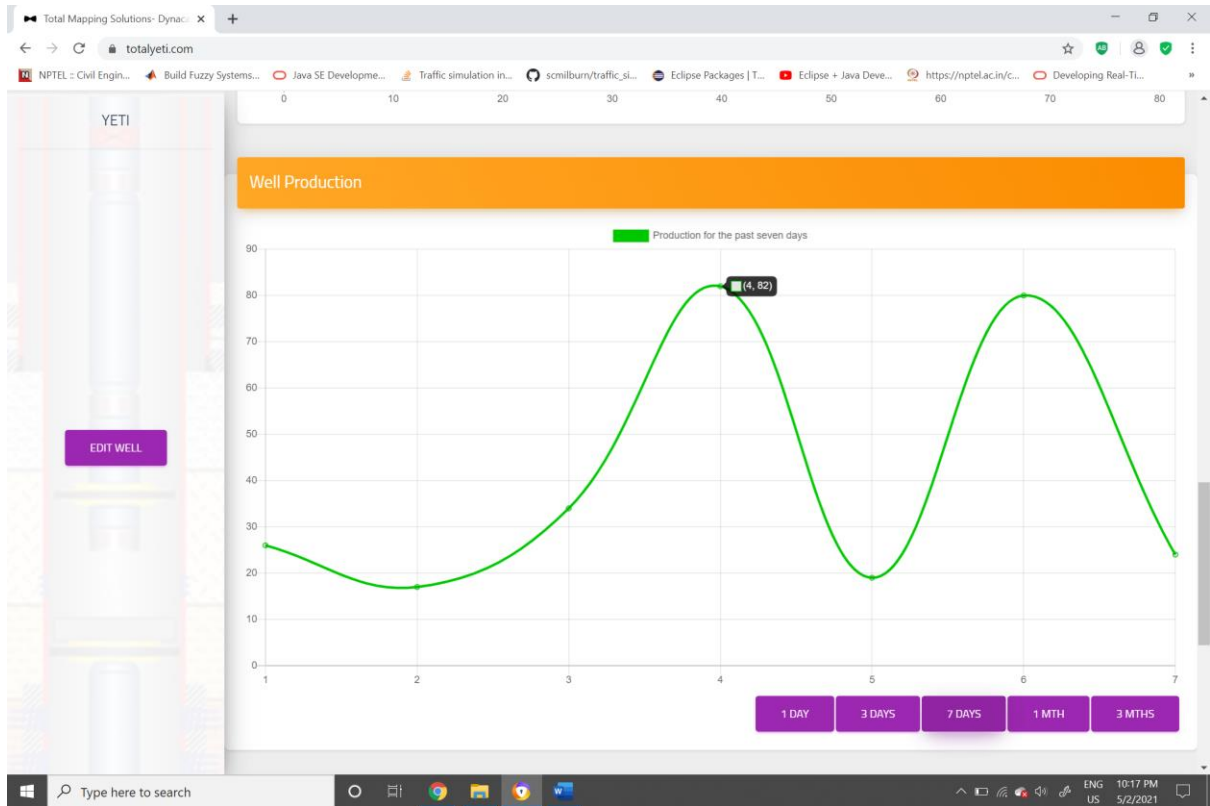
Alarm History

Severity	Alarm ID	Well ID	Name	Value	Date/Time	Change	Info
Critical	Specify	Specify	Specify an issue	Specify a value		ON/OFF	i
Critical	Specify	Specify	Specify an issue	Specify a value		ON/OFF	i

© 2021

Dynacard.html (per well page)





YETI

5

0

0 0.2 0.4 0.6 0.8 1.0 1.2 1.4 1.6 1.8 2.0

1 DAY 3 DAYS 7 DAYS 1 MTH 3 MTHS

Alarm History

Severity	Alarm ID	Name	Value	Date/Time	Change	Info
Critical	Specify	Specify an issue	Specify a value		ON/OFF	i
Critical	Specify	Specify an issue	Specify a value		ON/OFF	i

Leave your comment below:

SEND

EDIT WELL

Edit_well.html

Home Well Data Configure Well

Search Dynacard

Add/Edit Well Information

Well Number	
Field	
Coordinates	Northing
	Easting
	Surface
	Size (inches)
	Wt/Grade (lb/ft)
	Depth (feet)
	Top of Cement (feet)
	Intermediate
	Size (inches)
	Wt/Grade (lb/ft)
	Depth (feet)
	Top of Cement (feet)
Casing Details	

Total Mapping Solutions- Dynac

+

totalyeti.com

NPTEL - Civil Engin...

Build Fuzzy Systems...

Java SE Developme...

Traffic simulation in...

scmilburn/traffic.si...

Eclipse Packages | T...

Eclipse + Java Deve...

https://nptel.ac.in/c...

Developing Real-TL...

Casing Details	intermediate	Depth (feet)	
		Top of Cement (feet)	
	Production	Size (inches)	
		Wt/Grade (lb/ft)	
		Depth (feet)	
		Top of Cement (feet)	
		Well TD (feet)	
		Plug Depth (feet)	
	Perforation Details	Current Stage	
		Top Perf (feet)	
Bottom Perf (feet)			
NOS (feet)			
Liner Details	Liner Top (feet)		
	Liner Bottom (feet)		
	Liner Size (inches)		
	Wt/ Grade (lb/ft)		

Type here to search

ENG US

10:18 PM

5/2/2021

Total Mapping Solutions- Dynac

+

totalyeti.com

NPTEL - Civil Engin...

Build Fuzzy Systems...

Java SE Developme...

Traffic simulation in...

scmilburn/traffic.si...

Eclipse Packages | T...

Eclipse + Java Deve...

https://nptel.ac.in/c...

Developing Real-TL...

Sub-surface Equipment	Pump Fit	
	Tubing Size	
	CTSN (Set Depth)	
	Tail Pipe	
	Mud Anchor	
	Bull Plug	
	Rod String Details	
	Centralizer Details	
	Strainer/ Filter	
	Additional Equipment	
Work-over History Details	Oil API Gravity	
	Water S.G.	
	Water Content (%)	

CANCEL

SAVE

EDIT

Type here to search

ENG US

10:18 PM

5/2/2021