

Saeed Moghimi - NOAA Affiliate <saeed.moghimi@noaa.gov>

Global Extratropical Surge and Tide Operational Forecast System (G-ESTOFS) Buckets

10 messages

Patrick Keown - NOAA Federal <patrick.keown@noaa.gov>

Wed, Dec 2, 2020 at 10:56 AM

To: Jonathan Brannock - NOAA Affiliate < jonathan.brannock@noaa.gov>

Cc: Gregory Seroka - NOAA Federal <gregory.seroka@noaa.gov>, Jason Greenlaw - NOAA Affiliate <jason.greenlaw@noaa.gov>, Edward Myers - NOAA Federal <EDWARD.MYERS@noaa.gov>, John Kelley - NOAA Federal <john.kelley@noaa.gov>, Leland Snyder - NOAA Federal <leland.snyder@noaa.gov>, Saeed Moghimi - NOAA Affiliate <saeed.moghimi@noaa.gov>, Yuji Funakoshi - NOAA Affiliate <yuji.funakoshi@noaa.gov>

Jonathan,

Can you put this on your to-do list. Zac agreed to take on this data set from the Office of Coast Survey. The following buckets would be set up on the AWS account. I have included all the technical folks on this email so you can send the credentials to them once it is complete.

noaa-gestofs-pds NetCDF, GRIB2 and SHEF files

noaa-s104-gestofs-pds HDF5 files

Let me know if you have any questions. I know you are swamped catching up on things so no rush.

Thanks,

Patrick Keown
Geospatial Program Manager
Office of Coast Survey (OCS)
Program Manager, NOAA Big Data Program (Temporary Detail)
Office of the Chief Information Officer (OCIO)
National Oceanic & Atmospheric Administration
(615) 319-5906 | Patrick.Keown@noaa.gov

"Be sure when you step, step with care and great tact" - Dr. Seuss



50 Years of Science, Service, and Stewardship

Jonathan Brannock - NOAA Affiliate <jonathan.brannock@noaa.gov>

Mon, Dec 14, 2020 at 11:33 AM

To: Patrick Keown - NOAA Federal <patrick.keown@noaa.gov>

Cc: Gregory Seroka - NOAA Federal <gregory.seroka@noaa.gov>, Jason Greenlaw - NOAA Affiliate

<jason.greenlaw@noaa.gov>, Edward Myers - NOAA Federal <EDWARD.MYERS@noaa.gov>, John Kelley - NOAA Federal <john.kelley@noaa.gov>, Saeed Moghimi - NOAA Affiliate

<saeed.moghimi@noaa.gov>, Yuji Funakoshi - NOAA Affiliate <yuji.funakoshi@noaa.gov>

I have a few questions to knock out this request.

First I created a bucket previously called noaa-s104-pds. Do you want me to:

- a) keep the old bucket and create a new bucket as described?
- b) Use noaa-s104-pds
- c) Use noaa-s104-gestofs-pds (Delete the old bucket?)

Second, With the S111 data Jason set up a Role to push data. Do you want me to:

- a) Setup the new buckets to match the existing S111 bucket.
- b) Setup similar to S111 but with a different Role.
- c) Setup a new IAM account along with the buckets and provide the credentials.

Thanks,

Jonathan Brannock
IT System Administrator
North Carolina State University
North Carolina Institute for Climate Studies (NCICS)
Cooperative Institute Satellite Earth System Studies (CISESS)
151 Patton Ave, Asheville, NC 28801
o: +1 828 257 3165
c: +1 828 337 4169

Can you put this on your to-do list. Zac agreed to take on this data set from the Office of Coast Survey. The following buckets would be set up on the AWS account. I have included all the technical folks on this email so you can send the credentials to them once it is complete.

noaa-gestofs-pds NetCDF, GRIB2 and SHEF files

noaa-s104-gestofs-pds HDF5 files

Let me know if you have any questions. I know you are swamped catching up on things so no rush.

Thanks,

Patrick Keown

Geospatial Program Manager

Office of Coast Survey (OCS)

Program Manager, NOAA Big Data Program (Temporary Detail)

Office of the Chief Information Officer (OCIO)

National Oceanic & Atmospheric Administration

(615) 319-5906 | Patrick.Keown@noaa.gov

"Be sure when you step, step with care and great tact" - Dr. Seuss



50 Years of Science, Service, and Stewardship

Mon, Dec 14, 2020 at 11:49 AM

Patrick Keown - NOAA Federal <patrick.keown@noaa.gov>

To: Jonathan Brannock - NOAA Affiliate <jonathan.brannock@noaa.gov>

Cc: Gregory Seroka - NOAA Federal <gregory.seroka@noaa.gov>, Jason Greenlaw - NOAA Affiliate <jason.greenlaw@noaa.gov>, Edward Myers - NOAA Federal <EDWARD.MYERS@noaa.gov>, John Kelley - NOAA Federal <john.kelley@noaa.gov>, Leland Snyder - NOAA Federal <leland.snyder@noaa.gov>, Saeed Moghimi - NOAA Affiliate <saeed.moghimi@noaa.gov>, Yuji Funakoshi - NOAA Affiliate <yuji.funakoshi@noaa.gov>

Jonathan,

For the first part, I think there should be a bucket called noaa-gestofs-pds for the base products. Then a noaa-s104-gestofs-pds bucket for gestofs products specific to Precision Navigation. Keep noaa-s104-pds for later use by PN team.

Everyone else, please provide input.

(615) 319-5906 | Patrick.Keown@noaa.gov

Patrick Keown

Program Manager, NOAA Big Data Program (Temporary Detail)
Office of the Chief Information Officer (OCIO)
Geospatial Program Manager
Office of Coast Survey (OCS)
National Oceanic & Atmospheric Administration

"Be sure when you step, step with care and great tact" - Dr. Seuss



50 Years of Science, Service, and Stewardship

On Mon, Dec 14, 2020 at 11:33 AM Jonathan Brannock - NOAA Affiliate <jonathan.brannock@noaa.gov> wrote: | I have a few questions to knock out this request.

First I created a bucket previously called noaa-s104-pds. Do you want me to:

- a) keep the old bucket and create a new bucket as described?
- b) Use noaa-s104-pds
- c) Use noaa-s104-gestofs-pds (Delete the old bucket?)

Second, With the S111 data Jason set up a Role to push data. Do you want me to:

- a) Setup the new buckets to match the existing S111 bucket.
- b) Setup similar to S111 but with a different Role.
- c) Setup a new IAM account along with the buckets and provide the credentials.

Thanks,

c: +1 828 337 4169

Jonathan Brannock IT System Administrator North Carolina State University North Carolina Institute for Climate Studies (NCICS) Cooperative Institute Satellite Earth System Studies (CISESS) 151 Patton Ave, Asheville, NC 28801 o: +1 828 257 3165

Can you put this on your to-do list. Zac agreed to take on this data set from the Office of Coast Survey. The following buckets would be set up on the AWS account. I have included all the technical folks on this email so you can send the credentials to them once it is complete.

noaa-gestofs-pds NetCDF, GRIB2 and SHEF files

noaa-s104-gestofs-pds HDF5 files

Let me know if you have any guestions. I know you are swamped catching up on things so no rush.

Thanks,

Patrick Keown

Geospatial Program Manager

Office of Coast Survey (OCS)

Program Manager, NOAA Big Data Program (Temporary Detail)

Office of the Chief Information Officer (OCIO)

National Oceanic & Atmospheric Administration

(615) 319-5906 | Patrick.Keown@noaa.gov

"Be sure when you step, step with care and great tact" - Dr. Seuss



50 Years of Science, Service, and Stewardship

Jason Greenlaw - NOAA Affiliate <jason.greenlaw@noaa.gov>
To: Patrick Keown - NOAA Federal <patrick.keown@noaa.gov>

Mon, Dec 14, 2020 at 12:24 PM

Cc: Jonathan Brannock - NOAA Affiliate <jonathan.brannock@noaa.gov>, Gregory Seroka - NOAA Federal <gregory.seroka@noaa.gov>, Edward Myers - NOAA Federal <EDWARD.MYERS@noaa.gov>, John Kelley - NOAA Federal <john.kelley@noaa.gov>, Leland Snyder - NOAA Federal <leland.snyder@noaa.gov>, Saeed Moghimi - NOAA Affiliate <saeed.moghimi@noaa.gov>, Yuji Funakoshi - NOAA Affiliate <yuji.funakoshi@noaa.gov>

Jonathan and Patrick,

For the noaa-s104-pds and noaa-s104-gestofs-pds buckets, yes those can be set up similar to the noaa-s111-pds bucket. I believe you just had to give the proper permissions to our IAM Role (arn:aws:iam::196114544244:role/ocs-pn-bdptransfer-data-transfer-lambda), and I had to do the same on our side, as well as ensure that all objects written to the bucket give full permissions to your canonical ID (07cd0b2bd0f30623096b9275946be8ed8f210ec3ec83f15b416f8296c4e7e947).

Regarding the noaa-gestofs-pds bucket - I'm not sure how the data will be transferred from the supercomputer systems to AWS - Greg, do you know the plans for that?

Jason

Jason Greenlaw Software Engineer, ERT, Inc. NOAA/NOS/OCS/CSDL https://nowcoast.noaa.gov Jason.Greenlaw@noaa.gov

For the first part, I think there should be a bucket called noaa-gestofs-pds for the base products. Then a noaa-s104-gestofs-pds bucket for gestofs products specific to Precision Navigation. Keep noaa-s104-pds for later use by PN team.

Everyone else, please provide input.

Patrick Keown

Program Manager, NOAA Big Data Program (Temporary Detail)

Office of the Chief Information Officer (OCIO)

Geospatial Program Manager

Office of Coast Survey (OCS)

National Oceanic & Atmospheric Administration

(615) 319-5906 | Patrick.Keown@noaa.gov

"Be sure when you step, step with care and great tact" - Dr. Seuss



50 Years of Science, Service, and Stewardship

On Mon, Dec 14, 2020 at 11:33 AM Jonathan Brannock - NOAA Affiliate <jonathan.brannock@noaa.gov> wrote: I have a few questions to knock out this request.

First I created a bucket previously called noaa-s104-pds. Do you want me to:

- a) keep the old bucket and create a new bucket as described?
- b) Use noaa-s104-pds
- c) Use noaa-s104-gestofs-pds (Delete the old bucket?)

Second, With the S111 data Jason set up a Role to push data. Do you want me to:

- a) Setup the new buckets to match the existing S111 bucket.
- b) Setup similar to S111 but with a different Role.
- c) Setup a new IAM account along with the buckets and provide the credentials.

Thanks,

c: +1 828 337 4169

Jonathan Brannock
IT System Administrator
North Carolina State University
North Carolina Institute for Climate Studies (NCICS)
Cooperative Institute Satellite Earth System Studies (CISESS)
151 Patton Ave, Asheville, NC 28801
o: +1 828 257 3165

Can you put this on your to-do list. Zac agreed to take on this data set from the Office of Coast Survey. The following buckets would be set up on the AWS account. I have included all the technical folks on this email so you can send the credentials to them once it is complete.

noaa-gestofs-pds NetCDF, GRIB2 and SHEF files

noaa-s104-gestofs-pds HDF5 files

Let me know if you have any questions. I know you are swamped catching up on things so no rush.

Thanks,

Patrick Keown

Geospatial Program Manager

Office of Coast Survey (OCS)

Program Manager, NOAA Big Data Program (Temporary Detail)

Office of the Chief Information Officer (OCIO)

National Oceanic & Atmospheric Administration

(615) 319-5906 | Patrick.Keown@noaa.gov

"Be sure when you step, step with care and great tact" - Dr. Seuss



50 Years of Science, Service, and Stewardship

Greg Seroka - NOAA Federal <gregory.seroka@noaa.gov>

Mon, Dec 14, 2020 at 12:30 PM

To: Jason Greenlaw - NOAA Affiliate <jason.greenlaw@noaa.gov>

Cc: Patrick Keown - NOAA Federal <patrick.keown@noaa.gov>, Jonathan Brannock - NOAA Affiliate <jonathan.brannock@noaa.gov>, Edward Myers - NOAA Federal <EDWARD.MYERS@noaa.gov>, John Kelley - NOAA Federal <john.kelley@noaa.gov>, Leland Snyder - NOAA Federal <leland.snyder@noaa.gov>, Saeed Moghimi - NOAA Affiliate <saeed.moghimi@noaa.gov>, Yuji Funakoshi - NOAA Affiliate <yuji.funakoshi@noaa.gov>

Hi all,

Agree with Patrick's response regarding the First item. Thanks for the response on the Second item, Jason.

Regarding the Second item and noaa-gestofs-pds bucket, the transfer will be a push from WCOSS to the S3 bucket. We will use the same or similar push mechanism that Dana Strom is using for pushing NBM data from WCOSS to S3 bucket (see below). I'm not sure how that will work for Roles/credentials (haven't done this before). Perhaps you can model it off of Dana's NBM data S3 bucket setup?

- a. Using a local (not operational via Dataflow) cron on WCOSS, Dana uses:
 - i. the aws cli, and after some minor configuration, is able to sync the NBM files
 - ii. command used is "aws s3 sync" which acts much like typical rsync

Greg

--

Greg Seroka, Ph.D.

Physical Scientist

Coastal Marine Modeling Branch NOAA/NOS/OCS/Coast Survey Development Laboratory

1315 East West Hwy, SSMC3 Rm 6839, N/CS13

Silver Spring, MD 20910-3282 Phone: (240) 847-8272

1 Hone. (240) 041-0212						
2						

On Mon, Dec 14, 2020 at 12:24 PM Jason Greenlaw - NOAA Affiliate <jason.greenlaw@noaa.gov> wrote: | Jonathan and Patrick,

For the noaa-s104-pds and noaa-s104-gestofs-pds buckets, yes those can be set up similar to the noaa-s111-pds bucket. I believe you just had to give the proper permissions to our IAM Role (arn:aws:iam::196114544244:role/ocs-pn-bdptransfer-data-transfer-lambda), and I had to do the same on our side, as well as ensure that all objects written to the bucket give full permissions to your canonical ID (07cd0b2bd0f30623096b9275946be8ed8f210ec3ec83f15b416f8296c4e7e947).

Regarding the noaa-gestofs-pds bucket - I'm not sure how the data will be transferred from the supercomputer systems to AWS - Greg, do you know the plans for that?

Jason

Jason Greenlaw Software Engineer, ERT, Inc. NOAA/NOS/OCS/CSDL https://nowcoast.noaa.gov Jason.Greenlaw@noaa.gov

For the first part, I think there should be a bucket called noaa-gestofs-pds for the base products. Then a noaa-s104-gestofs-pds bucket for gestofs products specific to Precision Navigation. Keep noaa-s104-pds for later use by PN team.

Everyone else, please provide input.

Patrick Keown

Program Manager, NOAA Big Data Program (Temporary Detail)

Office of the Chief Information Officer (OCIO)

Geospatial Program Manager

Office of Coast Survey (OCS)

National Oceanic & Atmospheric Administration

(615) 319-5906 | Patrick.Keown@noaa.gov

"Be sure when you step, step with care and great tact" - Dr. Seuss



50 Years of Science, Service, and Stewardship

On Mon, Dec 14, 2020 at 11:33 AM Jonathan Brannock - NOAA Affiliate <jonathan.brannock@noaa.gov> wrote: I have a few questions to knock out this request.

First I created a bucket previously called noaa-s104-pds. Do you want me to:

- a) keep the old bucket and create a new bucket as described?
- b) Use noaa-s104-pds
- c) Use noaa-s104-gestofs-pds (Delete the old bucket?)

Second, With the S111 data Jason set up a Role to push data. Do you want me to:

- a) Setup the new buckets to match the existing S111 bucket.
- b) Setup similar to S111 but with a different Role.
- c) Setup a new IAM account along with the buckets and provide the credentials.

Thanks,

Jonathan Brannock
IT System Administrator
North Carolina State University
North Carolina Institute for Climate Studies (NCICS)
Cooperative Institute Satellite Earth System Studies (CISESS)
151 Patton Ave, Asheville, NC 28801
o: +1 828 257 3165
c: +1 828 337 4169

Can you put this on your to-do list. Zac agreed to take on this data set from the Office of Coast Survey. The following buckets would be set up on the AWS account. I have included all the technical folks on this email so you can send the credentials to them once it is complete.

noaa-gestofs-pds NetCDF, GRIB2 and SHEF files

noaa-s104-gestofs-pds HDF5 files

Let me know if you have any guestions. I know you are swamped catching up on things so no rush.

Thanks,

Patrick Keown

Geospatial Program Manager

Office of Coast Survey (OCS)

Program Manager, NOAA Big Data Program (Temporary Detail)

Office of the Chief Information Officer (OCIO)

National Oceanic & Atmospheric Administration

(615) 319-5906 | Patrick.Keown@noaa.gov

"Be sure when you step, step with care and great tact" - Dr. Seuss



50 Years of Science, Service, and Stewardship

Jonathan Brannock - NOAA Affiliate <jonathan.brannock@noaa.gov>

Mon, Dec 14, 2020 at 4:39 PM

To: Greg Seroka - NOAA Federal <gregory.seroka@noaa.gov>

Cc: Jason Greenlaw - NOAA Affiliate <jason.greenlaw@noaa.gov>, Patrick Keown - NOAA Federal <patrick.keown@noaa.gov>, Edward Myers - NOAA Federal <EDWARD.MYERS@noaa.gov>, John Kelley - NOAA Federal <john.kelley@noaa.gov>, Leland Snyder - NOAA Federal <leland.snyder@noaa.gov>, Saeed Moghimi - NOAA Affiliate <saeed.moghimi@noaa.gov>, Yuji Funakoshi - NOAA Affiliate <yuji.funakoshi@noaa.gov>

Patrick, Greg, Jason,

I have created the bucket as outlined. I also created the IAM account and sent that to Greg and Jason over Kiteworks.

arn:aws:s3:::noaa-s104-pds arn:aws:s3:::noaa-s104-gestofs-pds arn:aws:s3:::noaa-gestofs-pds

Let me know if you need anything else to get started.

Jonathan Brannock
IT System Administrator
North Carolina State University
North Carolina Institute for Climate Studies (NCICS)
Cooperative Institute Satellite Earth System Studies (CISESS)
151 Patton Ave, Asheville, NC 28801
o: +1 828 257 3165
c: +1 828 337 4169

Agree with Patrick's response regarding the First item. Thanks for the response on the Second item, Jason.

Regarding the Second item and noaa-gestofs-pds bucket, the transfer will be a push from WCOSS to the S3 bucket. We will use the same or similar push mechanism that Dana Strom is using for pushing NBM data from WCOSS to S3 bucket (see below). I'm not sure how that will work for Roles/credentials (haven't done this before). Perhaps you can model it off of Dana's NBM data S3 bucket setup?

- a. Using a local (not operational via Dataflow) cron on WCOSS, Dana uses:
 - i. the <u>aws cli</u>, and after some minor <u>configuration</u>, is able to sync the NBM files
 - ii. command used is "aws s3 sync" which acts much like typical rsync

Greg

Greg Seroka, Ph.D.


Physical Scientist

Coastal Marine Modeling Branch NOAA/NOS/OCS/Coast Survey Development Laboratory

1315 East West Hwy, SSMC3 Rm 6839, N/CS13

Silver Spring, MD 20910-3282

Di (0.40) 0.47 0.070



On Mon, Dec 14, 2020 at 12:24 PM Jason Greenlaw - NOAA Affiliate <jason.greenlaw@noaa.gov> wrote: | Jonathan and Patrick,

For the noaa-s104-pds and noaa-s104-gestofs-pds buckets, yes those can be set up similar to the noaa-s111-pds bucket. I believe you just had to give the proper permissions to our IAM Role (arn:aws:iam::196114544244:role/ocs-pn-bdptransfer-data-transfer-lambda), and I had to do the same on our side, as well as ensure that all objects written to the bucket give full permissions to your canonical ID (07cd0b2bd0f30623096b9275946be8 ed8f210ec3ec83f15b416f8296c4e7e947).

Regarding the noaa-gestofs-pds bucket - I'm not sure how the data will be transferred from the supercomputer systems

to AWS - Greg, do you know the plans for that?

Jason

--

Jason Greenlaw Software Engineer, ERT, Inc. NOAA/NOS/OCS/CSDL https://nowcoast.noaa.gov Jason.Greenlaw@noaa.gov

For the first part, I think there should be a bucket called noaa-gestofs-pds for the base products. Then a noaa-s104-gestofs-pds bucket for gestofs products specific to Precision Navigation. Keep noaa-s104-pds for later use by PN team

Everyone else, please provide input.

Patrick Keown

Program Manager, NOAA Big Data Program (Temporary Detail)

Office of the Chief Information Officer (OCIO)

Geospatial Program Manager

Office of Coast Survey (OCS)

National Oceanic & Atmospheric Administration

(615) 319-5906 | Patrick.Keown@noaa.gov

"Be sure when you step, step with care and great tact" - Dr. Seuss



50 Years of Science, Service, and Stewardship

On Mon, Dec 14, 2020 at 11:33 AM Jonathan Brannock - NOAA Affiliate <jonathan.brannock@noaa.gov> wrote: | I have a few questions to knock out this request.

First I created a bucket previously called noaa-s104-pds. Do you want me to:

- a) keep the old bucket and create a new bucket as described?
- b) Use noaa-s104-pds
- c) Use noaa-s104-gestofs-pds (Delete the old bucket?)

Second, With the S111 data Jason set up a Role to push data. Do you want me to:

- a) Setup the new buckets to match the existing S111 bucket.
- b) Setup similar to S111 but with a different Role.
- c) Setup a new IAM account along with the buckets and provide the credentials.

Thanks,

Jonathan Brannock
IT System Administrator
North Carolina State University
North Carolina Institute for Climate Studies (NCICS)
Cooperative Institute Satellite Earth System Studies (CISESS)

151 Patton Ave, Asheville, NC 28801

o: +1 828 257 3165

c: +1 828 337 4169

Can you put this on your to-do list. Zac agreed to take on this data set from the Office of Coast Survey. The following buckets would be set up on the AWS account. I have included all the technical folks on this email so you can send the credentials to them once it is complete.

noaa-gestofs-pds NetCDF, GRIB2 and SHEF files

noaa-s104-gestofs-pds HDF5 files

Let me know if you have any questions. I know you are swamped catching up on things so no rush.

Thanks,

Patrick Keown

Geospatial Program Manager

Office of Coast Survey (OCS)

Program Manager, NOAA Big Data Program (Temporary Detail)

Office of the Chief Information Officer (OCIO)

National Oceanic & Atmospheric Administration

(615) 319-5906 | Patrick.Keown@noaa.gov

"Be sure when you step, step with care and great tact" - Dr. Seuss



50 Years of Science, Service, and Stewardship

Greg Seroka - NOAA Federal <gregory.seroka@noaa.gov>

Mon, Dec 14, 2020 at 4:44 PM

To: Jonathan Brannock - NOAA Affiliate <jonathan.brannock@noaa.gov>

Cc: Jason Greenlaw - NOAA Affiliate <jason.greenlaw@noaa.gov>, Patrick Keown - NOAA Federal <patrick.keown@noaa.gov>, Edward Myers - NOAA Federal <EDWARD.MYERS@noaa.gov>, John Kelley - NOAA Federal <john.kelley@noaa.gov>, Leland Snyder - NOAA Federal <leland.snyder@noaa.gov>, Saeed Moghimi - NOAA Affiliate <saeed.moghimi@noaa.gov>, Yuji Funakoshi - NOAA Affiliate <yuji.funakoshi@noaa.gov>

Got it, thanks Jonathan!

__

Greg Seroka, Ph.D.

Physical Scientist

Coastal Marine Modeling Branch NOAA/NOS/OCS/Coast Survey Development Laboratory 1315 East West Hwy, SSMC3 Rm 6839, N/CS13 Silver Spring, MD 20910-3282

Phone: (240) 847-8272	
E	

On Mon, Dec 14, 2020 at 4:40 PM Jonathan Brannock - NOAA Affiliate <jonathan.brannock@noaa.gov> wrote: | Patrick, Greg, Jason,

I have created the bucket as outlined. I also created the IAM account and sent that to Greg and Jason over Kiteworks.

arn:aws:s3:::noaa-s104-pds arn:aws:s3:::noaa-s104-gestofs-pds arn:aws:s3:::noaa-gestofs-pds

Let me know if you need anything else to get started.

Jonathan Brannock
IT System Administrator
North Carolina State University
North Carolina Institute for Climate Studies (NCICS)
Cooperative Institute Satellite Earth System Studies (CISESS)
151 Patton Ave, Asheville, NC 28801
o: +1 828 257 3165

On Mon, Dec 14, 2020 at 12:31 PM Greg Seroka - NOAA Federal <gregory.seroka@noaa.gov> wrote: Hi all,

Agree with Patrick's response regarding the First item. Thanks for the response on the Second item, Jason.

Regarding the Second item and noaa-gestofs-pds bucket, the transfer will be a push from WCOSS to the S3 bucket. We will use the same or similar push mechanism that Dana Strom is using for pushing NBM data from WCOSS to S3 bucket (see below). I'm not sure how that will work for Roles/credentials (haven't done this before). Perhaps you can model it off of Dana's NBM data S3 bucket setup?

- a. Using a local (not operational via Dataflow) cron on WCOSS, Dana uses:
 - i. the aws cli, and after some minor configuration, is able to sync the NBM files
 - ii. command used is "aws s3 sync" which acts much like typical rsync

Greg

c: +1 828 337 4169


--

Greg Seroka, Ph.D.

Physical Scientist

Coastal Marine Modeling Branch NOAA/NOS/OCS/Coast Survey Development Laboratory 1315 East West Hwy, SSMC3 Rm 6839, N/CS13

Silver Spring, MD 20910-3282



On Mon, Dec 14, 2020 at 12:24 PM Jason Greenlaw - NOAA Affiliate <jason.greenlaw@noaa.gov> wrote: Jonathan and Patrick,

For the noaa-s104-pds and noaa-s104-gestofs-pds buckets, yes those can be set up similar to the noaa-s111-pds bucket. I believe you just had to give the proper permissions to our IAM Role (arn:aws:iam::196114544244:role/ocs-pn-bdptransfer-data-transfer-lambda), and I had to do the same on our side, as well as ensure that all objects written to the bucket give full permissions to your canonical ID (07cd0b2bd0f30623096b9275946be8 ed8f210ec3ec83f15b416f8296c4e7e947).

Regarding the noaa-gestofs-pds bucket - I'm not sure how the data will be transferred from the supercomputer

systems to AWS - Greg, do you know the plans for that?

Jason

--

Jason Greenlaw Software Engineer, ERT, Inc. NOAA/NOS/OCS/CSDL https://nowcoast.noaa.gov Jason.Greenlaw@noaa.gov

For the first part, I think there should be a bucket called noaa-gestofs-pds for the base products. Then a noaa-s104-gestofs-pds bucket for gestofs products specific to Precision Navigation. Keep noaa-s104-pds for later use by PN team.

Everyone else, please provide input.

Patrick Keown

Program Manager, NOAA Big Data Program (Temporary Detail)

Office of the Chief Information Officer (OCIO)

Geospatial Program Manager

Office of Coast Survey (OCS)

National Oceanic & Atmospheric Administration

(615) 319-5906 | Patrick.Keown@noaa.gov

"Be sure when you step, step with care and great tact" - Dr. Seuss



50 Years of Science, Service, and Stewardship

On Mon, Dec 14, 2020 at 11:33 AM Jonathan Brannock - NOAA Affiliate <jonathan.brannock@noaa.gov> wrote: | I have a few questions to knock out this request.

First I created a bucket previously called noaa-s104-pds. Do you want me to:

- a) keep the old bucket and create a new bucket as described?
- b) Use noaa-s104-pds
- c) Use noaa-s104-gestofs-pds (Delete the old bucket?)

Second, With the S111 data Jason set up a Role to push data. Do you want me to:

- a) Setup the new buckets to match the existing S111 bucket.
- b) Setup similar to S111 but with a different Role.
- c) Setup a new IAM account along with the buckets and provide the credentials.

Thanks,

Jonathan Brannock
IT System Administrator
North Carolina State University
North Carolina Institute for Climate Studies (NCICS)
Cooperative Institute Satellite Earth System Studies (CISESS)

151 Patton Ave, Asheville, NC 28801

o: +1 828 257 3165

c: +1 828 337 4169

Can you put this on your to-do list. Zac agreed to take on this data set from the Office of Coast Survey. The following buckets would be set up on the AWS account. I have included all the technical folks on this email so you can send the credentials to them once it is complete.

noaa-gestofs-pds NetCDF, GRIB2 and SHEF files

noaa-s104-gestofs-pds HDF5 files

Let me know if you have any questions. I know you are swamped catching up on things so no rush.

Thanks,

Patrick Keown

Geospatial Program Manager

Office of Coast Survey (OCS)

Program Manager, NOAA Big Data Program (Temporary Detail)

Office of the Chief Information Officer (OCIO)

National Oceanic & Atmospheric Administration

(615) 319-5906 | Patrick.Keown@noaa.gov

"Be sure when you step, step with care and great tact" - Dr. Seuss



50 Years of Science, Service, and Stewardship

John Kelley - NOAA Federal <john.kelley@noaa.gov>

Tue, Dec 15, 2020 at 7:11 AM

To: Patrick Keown - NOAA Federal <patrick.keown@noaa.gov>, Jonathan Brannock - NOAA Affiliate <jonathan.brannock@noaa.gov>

Cc: Jason Greenlaw - NOAA Affiliate <jason.greenlaw@noaa.gov>, Edward Myers - NOAA Federal <EDWARD.MYERS@noaa.gov>, Leland Snyder - NOAA Federal <leland.snyder@noaa.gov>, Saeed Moghimi - NOAA Affiliate <saeed.moghimi@noaa.gov>, Yuji Funakoshi - NOAA Affiliate <yuji.funakoshi@noaa.gov>, Greg Seroka - NOAA Federal <gregory.seroka@noaa.gov>

Patrick and Jonathan,

Thanks.

John

On Mon, Dec 14, 2020 at 4:45 PM Greg Seroka - NOAA Federal <gregory.seroka@noaa.gov> wrote: Got it, thanks Jonathan!

Silver Spring, MD 20910-3282 Phone: (240) 847-8272

anic and Atmospheric Administration Mail - Global Extratr	https://mail.google.com/mail/u/0?ik=d5ba69c113&view=pt
Greg Seroka, Ph.D. Physical Scientist	
Coastal Marine Modeling Branch NOAA/NOS/OCS/Coast Survey Development Laboratory 1315 East West Hwy, SSMC3 Rm 6839, N/CS13	
Silver Spring, MD 20910-3282 Phone: (240) 847-8272	
On Mon, Dec 14, 2020 at 4:40 PM Jonathan Brannock - NOA/Patrick, Greg, Jason,	A Affiliate <jonathan.brannock@noaa.gov> wrote:</jonathan.brannock@noaa.gov>
I have created the bucket as outlined. I also created the IAM	I account and sent that to Greg and Jason over Kiteworks.
arn:aws:s3:::noaa-s104-pds arn:aws:s3:::noaa-s104-gestofs-pds arn:aws:s3:::noaa-gestofs-pds	
Let me know if you need anything else to get started.	
Jonathan Brannock IT System Administrator North Carolina State University North Carolina Institute for Climate Studies (NCICS) Cooperative Institute Satellite Earth System Studies (CISESS) 151 Patton Ave, Asheville, NC 28801 o: +1 828 257 3165 c: +1 828 337 4169	
On Mon, Dec 14, 2020 at 12:31 PM Greg Seroka - NOAA F Hi all,	ederal <gregory.seroka@noaa.gov> wrote:</gregory.seroka@noaa.gov>
Agree with Patrick's response regarding the First item. Th	anks for the response on the Second item, Jason.
We will use the same or similar push mechanism that Dar	, the transfer will be a push from WCOSS to the S3 bucket. na Strom is using for pushing NBM data from WCOSS to S3 les/credentials (haven't done this before). Perhaps you can
a. Using a local (not operational via Dataflow) cron or i. the <u>aws cli</u> , and after some minor <u>configura</u> ii. command used is "aws s3 sync" which acts	tion, is able to sync the NBM files
Greg	
 Greg Seroka, Ph.D. Physical Scientist	
Coastal Marine Modeling Branch NOAA/NOS/OCS/Coast Survey Development Laboratory 1315 East West Hwy, SSMC3 Rm 6839, N/CS13	

6/14/2021, 4:38 PM 15 of 24

On Mon, Dec 14, 2020 at 12:24 PM Jason Greenlaw - NOAA Affiliate <jason.greenlaw@noaa.gov> wrote: | Jonathan and Patrick,

For the noaa-s104-pds and noaa-s104-gestofs-pds buckets, yes those can be set up similar to the noaa-s111-pds bucket. I believe you just had to give the proper permissions to our IAM Role (arn:aws:iam::196114544244:role/ocs-pn-bdptransfer-data-transfer-lambda), and I had to do the same on our side, as well as ensure that all objects written to the bucket give full permissions to your canonical ID (07cd0b2bd0f30623096b9275946be8 ed8f210ec3ec83f15b416f8296c4e7e947).

Regarding the noaa-gestofs-pds bucket - I'm not sure how the data will be transferred from the supercomputer systems to AWS - Greg, do you know the plans for that?

Jason

Jason Greenlaw
Software Engineer, ERT, Inc.
NOAA/NOS/OCS/CSDL
https://nowcoast.noaa.gov
Jason.Greenlaw@noaa.gov

For the first part, I think there should be a bucket called noaa-gestofs-pds for the base products. Then a noaa-s104-gestofs-pds bucket for gestofs products specific to Precision Navigation. Keep noaa-s104-pds for later use by PN team.

Everyone else, please provide input.

Patrick Keown

Program Manager, NOAA Big Data Program (Temporary Detail)

Office of the Chief Information Officer (OCIO)

Geospatial Program Manager

Office of Coast Survey (OCS)

National Oceanic & Atmospheric Administration

(615) 319-5906 | Patrick.Keown@noaa.gov

"Be sure when you step, step with care and great tact" - Dr. Seuss



50 Years of Science, Service, and Stewardship

On Mon, Dec 14, 2020 at 11:33 AM Jonathan Brannock - NOAA Affiliate <jonathan.brannock@noaa.gov> wrote: | I have a few questions to knock out this request.

First I created a bucket previously called noaa-s104-pds. Do you want me to:

- a) keep the old bucket and create a new bucket as described?
- b) Use noaa-s104-pds
- c) Use noaa-s104-gestofs-pds (Delete the old bucket?)

Second, With the S111 data Jason set up a Role to push data. Do you want me to:

- a) Setup the new buckets to match the existing S111 bucket.
- b) Setup similar to S111 but with a different Role.
- c) Setup a new IAM account along with the buckets and provide the credentials.

Thanks,

Jonathan Brannock
IT System Administrator
North Carolina State University
North Carolina Institute for Climate Studies (NCICS)
Cooperative Institute Satellite Earth System Studies (CISESS)
151 Patton Ave, Asheville, NC 28801
o: +1 828 257 3165
c: +1 828 337 4169

Can you put this on your to-do list. Zac agreed to take on this data set from the Office of Coast Survey. The following buckets would be set up on the AWS account. I have included all the technical folks on this email so you can send the credentials to them once it is complete.

noaa-gestofs-pds NetCDF, GRIB2 and SHEF files

noaa-s104-gestofs-pds HDF5 files

Let me know if you have any questions. I know you are swamped catching up on things so no rush.

Thanks,

Patrick Keown

Geospatial Program Manager

Office of Coast Survey (OCS)

Program Manager, NOAA Big Data Program (Temporary Detail)

Office of the Chief Information Officer (OCIO)

National Oceanic & Atmospheric Administration

(615) 319-5906 | Patrick.Keown@noaa.gov

"Be sure when you step, step with care and great tact" - Dr. Seuss



50 Years of Science, Service, and Stewardship

Saeed Moghimi - NOAA Affiliate <saeed.moghimi@noaa.gov>

Tue, Dec 15, 2020 at 9:23 AM

To: John Kelley - NOAA Federal <john.kelley@noaa.gov>

Cc: Patrick Keown - NOAA Federal <patrick.keown@noaa.gov>, Jonathan Brannock - NOAA Affiliate <jonathan.brannock@noaa.gov>, Jason Greenlaw - NOAA Affiliate <jason.greenlaw@noaa.gov>, Edward Myers - NOAA Federal <EDWARD.MYERS@noaa.gov>, Leland Snyder - NOAA Federal <leland.snyder@noaa.gov>, Yuji Funakoshi - NOAA Affiliate <yuji.funakoshi@noaa.gov>, Greg Seroka - NOAA Federal <gregory.seroka@noaa.gov>

ı	Dat	ŀri	ck	an	М	10	۱n	at	h	ar	1	
ı	- a	ш	C/N	all	ıu	, JU	וונ	aı		aı	н	

Thank you. This is great!

-Saeed

Saeed Moghimi, PhD

UCAR/NOAA - NOS Storm Surge Modeling Team Lead

Coastal Marine Modeling Branch, Coast Survey Development Laboratory, Office of Coast Survey at NOAA National Ocean Service

Address: 1315 East West Hwy, Room 6607, Silver Spring, Maryland 20910

Phone: (240) 847-8230

Email: Saeed.moghimi@noaa.gov

Web Page

The contents of this message are mine personally and do not necessarily reflect any position of NOAA.

On Tue, Dec 15, 2020 at 7:11 AM John Kelley - NOAA Federal <john.kelley@noaa.gov> wrote:

Patrick and Jonathan,

Thanks.

John

On Mon, Dec 14, 2020 at 4:45 PM Greg Seroka - NOAA Federal <gregory.seroka@noaa.gov> wrote:

Got it, thanks Jonathan!

--

Greg Seroka, Ph.D.

Physical Scientist

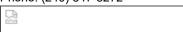
Coastal Marine Modeling Branch

NOAA/NOS/OCS/Coast Survey Development Laboratory

1315 East West Hwy, SSMC3 Rm 6839, N/CS13

Silver Spring, MD 20910-3282

Phone: (240) 847-8272



On Mon, Dec 14, 2020 at 4:40 PM Jonathan Brannock - NOAA Affiliate <jonathan.brannock@noaa.gov> wrote: | Patrick, Greg, Jason,

I have created the bucket as outlined. I also created the IAM account and sent that to Greg and Jason over Kiteworks.

arn:aws:s3:::noaa-s104-pds

arn:aws:s3:::noaa-s104-gestofs-pds

arn:aws:s3:::noaa-gestofs-pds

Let me know if you need anything else to get started.

Jonathan Brannock IT System Administrator North Carolina State University North Carolina Institute for Climate Studies (NCICS)

North Carolina Institute for Climate Studies (NCICS)
Cooperative Institute Satellite Earth System Studies (CISESS)

151 Patton Ave, Asheville, NC 28801

o: +1 828 257 3165 c: +1 828 337 4169

Agree with Patrick's response regarding the First item. Thanks for the response on the Second item, Jason.

Regarding the Second item and noaa-gestofs-pds bucket, the transfer will be a push from WCOSS to the S3 bucket. We will use the same or similar push mechanism that Dana Strom is using for pushing NBM data from WCOSS to S3 bucket (see below). I'm not sure how that will work for Roles/credentials (haven't done this before). Perhaps you can model it off of Dana's NBM data S3 bucket setup?

- a. Using a local (not operational via Dataflow) cron on WCOSS, Dana uses:
 - i. the aws cli, and after some minor configuration, is able to sync the NBM files
 - ii. command used is "aws s3 sync" which acts much like typical rsync

Greg

__

Greg Seroka, Ph.D. Physical Scientist

Coastal Marine Modeling Branch NOAA/NOS/OCS/Coast Survey Development Laboratory 1315 East West Hwy, SSMC3 Rm 6839, N/CS13 Silver Spring, MD 20910-3282

Phone: (240) 847-8272



On Mon, Dec 14, 2020 at 12:24 PM Jason Greenlaw - NOAA Affiliate <jason.greenlaw@noaa.gov> wrote: | Jonathan and Patrick,

For the noaa-s104-pds and noaa-s104-gestofs-pds buckets, yes those can be set up similar to the noaa-s111-pds bucket. I believe you just had to give the proper permissions to our IAM Role (arn:aws:iam::196114544244: role/ocs-pn-bdptransfer-data-transfer-lambda), and I had to do the same on our side, as well as ensure that all objects written to the bucket give full permissions to your canonical ID (07cd0b2bd0f30623096b9275946be8 ed8f210ec3ec83f15b416f8296c4e7e947).

Regarding the noaa-gestofs-pds bucket - I'm not sure how the data will be transferred from the supercomputer systems to AWS - Greg, do you know the plans for that?

Jason

Jason Greenlaw
Software Engineer, ERT, Inc.
NOAA/NOS/OCS/CSDL
https://nowcoast.noaa.gov
Jason.Greenlaw@noaa.gov

For the first part, I think there should be a bucket called noaa-gestofs-pds for the base products. Then a noaa-s104-gestofs-pds bucket for gestofs products specific to Precision Navigation. Keep noaa-s104-pds for later use by PN team.

Everyone else, please provide input.

Patrick Keown

Program Manager, NOAA Big Data Program (Temporary Detail)

Office of the Chief Information Officer (OCIO)

Geospatial Program Manager

Office of Coast Survey (OCS)

National Oceanic & Atmospheric Administration

(615) 319-5906 | Patrick.Keown@noaa.gov

"Be sure when you step, step with care and great tact" - Dr. Seuss



50 Years of Science, Service, and Stewardship

On Mon, Dec 14, 2020 at 11:33 AM Jonathan Brannock - NOAA Affiliate <jonathan.brannock@noaa.gov> wrote: I have a few questions to knock out this request.

First I created a bucket previously called noaa-s104-pds. Do you want me to:

- a) keep the old bucket and create a new bucket as described?
- b) Use noaa-s104-pds
- c) Use noaa-s104-gestofs-pds (Delete the old bucket?)

Second, With the S111 data Jason set up a Role to push data. Do you want me to:

- a) Setup the new buckets to match the existing S111 bucket.
- b) Setup similar to S111 but with a different Role.
- c) Setup a new IAM account along with the buckets and provide the credentials.

Thanks,

Jonathan Brannock

IT System Administrator

North Carolina State University

North Carolina Institute for Climate Studies (NCICS)

Cooperative Institute Satellite Earth System Studies (CISESS)

151 Patton Ave, Asheville, NC 28801

o: +1 828 257 3165

c: +1 828 337 4169

Can you put this on your to-do list. Zac agreed to take on this data set from the Office of Coast Survey. The following buckets would be set up on the AWS account. I have included all the technical folks on this email so you can send the credentials to them once it is complete.

noaa-gestofs-pds NetCDF, GRIB2 and SHEF files

noaa-s104-gestofs-pds HDF5 files

Let me know if you have any questions. I know you are swamped catching up on things so no rush.

Thanks,

Patrick Keown

Geospatial Program Manager

Office of Coast Survey (OCS)
Program Manager, NOAA Big Data Program (Temporary Detail)
Office of the Chief Information Officer (OCIO)
National Oceanic & Atmospheric Administration
(615) 319-5906 | Patrick.Keown@noaa.gov
"Be sure when you step, step with care and great tact" - Dr. Seuss

1008

50 Years of Science, Service, and Stewardship

Greg Seroka - NOAA Federal <gregory.seroka@noaa.gov>

Mon, Jun 14, 2021 at 4:30 PM

To: Saeed Moghimi - NOAA Affiliate <saeed.moghimi@noaa.gov>, "Y. Joseph Zhang" <yjzhang@vims.edu>, Zizang Yang - NOAA Federal <zizang.yang@noaa.gov>, danishyo@gmail.com

Here is Jonathan Brannock's (NOAA) contact email and some discussion for when he created Global ESTOFS AWS S3 buckets and credentials for us. Could be a good resource.

-Greg

--

Greg Seroka, Ph.D.

Physical Scientist

Coastal Marine Modeling Branch NOAA/NOS/OCS/Coast Survey Development Laboratory 1315 East West Hwy, SSMC3 Rm 6839, N/CS13

Silver Spring, MD 20910-3282 Phone: (240) 847-8272

----- Forwarded message ------

From: Jonathan Brannock - NOAA Affiliate < jonathan.brannock@noaa.gov>

Date: Mon, Dec 14, 2020 at 4:40 PM

Subject: Re: Global Extratropical Surge and Tide Operational Forecast System (G-ESTOFS) Buckets

To: Greg Seroka - NOAA Federal <gregory.seroka@noaa.gov>

Cc: Jason Greenlaw - NOAA Affiliate <jason.greenlaw@noaa.gov>, Patrick Keown - NOAA Federal

<patrick.keown@noaa.gov>, Edward Myers - NOAA Federal <EDWARD.MYERS@noaa.gov>, John Kelley - NOAA Federal
<john.kelley@noaa.gov>, Leland Snyder - NOAA Federal <leland.snyder@noaa.gov>, Saeed Moghimi - NOAA Affiliate

<saeed.moghimi@noaa.gov>, Yuji Funakoshi - NOAA Affiliate <yuji.funakoshi@noaa.gov>

Patrick, Greg, Jason,

I have created the bucket as outlined. I also created the IAM account and sent that to Greg and Jason over Kiteworks.

arn:aws:s3:::noaa-s104-pds

arn:aws:s3:::noaa-s104-gestofs-pds arn:aws:s3:::noaa-gestofs-pds

Let me know if you need anything else to get started.

Jonathan Brannock

IT System Administrator
North Carolina State University
North Carolina Institute for Climate Studies (NCICS)
Cooperative Institute Satellite Earth System Studies (CISESS)
151 Patton Ave, Asheville, NC 28801

o: +1 828 257 3165 c: +1 828 337 4169

On Mon, Dec 14, 2020 at 12:31 PM Greg Seroka - NOAA Federal <gregory.seroka@noaa.gov> wrote: Hi all.

Agree with Patrick's response regarding the First item. Thanks for the response on the Second item, Jason.

Regarding the Second item and noaa-gestofs-pds bucket, the transfer will be a push from WCOSS to the S3 bucket. We will use the same or similar push mechanism that Dana Strom is using for pushing NBM data from WCOSS to S3 bucket (see below). I'm not sure how that will work for Roles/credentials (haven't done this before). Perhaps you can model it off of Dana's NBM data S3 bucket setup?

- a. Using a local (not operational via Dataflow) cron on WCOSS, Dana uses:
 - i. the aws cli, and after some minor configuration, is able to sync the NBM files
 - ii. command used is "aws s3 sync" which acts much like typical rsync

Greg

Cros

Greg Seroka, Ph.D.

Physical Scientist

Coastal Marine Modeling Branch NOAA/NOS/OCS/Coast Survey Development Laboratory 1315 East West Hwy, SSMC3 Rm 6839, N/CS13

Silver Spring, MD 20910-3282

Phone: (240) 847-8272



On Mon, Dec 14, 2020 at 12:24 PM Jason Greenlaw - NOAA Affiliate <jason.greenlaw@noaa.gov> wrote: | Jonathan and Patrick,

For the noaa-s104-pds and noaa-s104-gestofs-pds buckets, yes those can be set up similar to the noaa-s111-pds bucket. I believe you just had to give the proper permissions to our IAM Role (arn:aws:iam::196114544244:role/ocs-pn-bdptransfer-data-transfer-lambda), and I had to do the same on our side, as well as ensure that all objects written to the bucket give full permissions to your canonical ID (07cd0b2bd0f30623096b9275946be8 ed8f210ec3ec83f15b416f8296c4e7e947).

Regarding the noaa-gestofs-pds bucket - I'm not sure how the data will be transferred from the supercomputer systems to AWS - Greg, do you know the plans for that?

Jason

Jason Greenlaw
Software Engineer, ERT, Inc.
NOAA/NOS/OCS/CSDL
https://nowcoast.noaa.gov
Jason.Greenlaw@noaa.gov

For the first part, I think there should be a bucket called noaa-gestofs-pds for the base products. Then a noaa-s104-gestofs-pds bucket for gestofs products specific to Precision Navigation. Keep noaa-s104-pds for later use by PN

team.

Everyone else, please provide input.

Patrick Keown

Program Manager, NOAA Big Data Program (Temporary Detail)

Office of the Chief Information Officer (OCIO)

Geospatial Program Manager

Office of Coast Survey (OCS)

National Oceanic & Atmospheric Administration

(615) 319-5906 | Patrick.Keown@noaa.gov

"Be sure when you step, step with care and great tact" - Dr. Seuss



50 Years of Science, Service, and Stewardship

On Mon, Dec 14, 2020 at 11:33 AM Jonathan Brannock - NOAA Affiliate <jonathan.brannock@noaa.gov> wrote: I have a few questions to knock out this request.

First I created a bucket previously called noaa-s104-pds. Do you want me to:

- a) keep the old bucket and create a new bucket as described?
- b) Use noaa-s104-pds
- c) Use noaa-s104-gestofs-pds (Delete the old bucket?)

Second, With the S111 data Jason set up a Role to push data. Do you want me to:

- a) Setup the new buckets to match the existing S111 bucket.
- b) Setup similar to S111 but with a different Role.
- c) Setup a new IAM account along with the buckets and provide the credentials.

Thanks,

Jonathan Brannock IT System Administrator North Carolina State University North Carolina Institute for Climate Studies (NCICS) Cooperative Institute Satellite Earth System Studies (CISESS) 151 Patton Ave, Asheville, NC 28801 o: +1 828 257 3165 c: +1 828 337 4169

Can you put this on your to-do list. Zac agreed to take on this data set from the Office of Coast Survey. The following buckets would be set up on the AWS account. I have included all the technical folks on this email so you can send the credentials to them once it is complete.

noaa-gestofs-pds NetCDF, GRIB2 and SHEF files

noaa-s104-gestofs-pds HDF5 files

Let me know if you have any questions. I know you are swamped catching up on things so no rush.

Thanks,

Patrick Keown

Geospatial Program Manager

Office of Coast Survey (OCS)

Program Manager, NOAA Big Data Program (Temporary Detail)

Office of the Chief Information Officer (OCIO)

National Oceanic & Atmospheric Administration

(615) 319-5906 | Patrick.Keown@noaa.gov

"Be sure when you step, step with care and great tact" - Dr. Seuss



50 Years of Science, Service, and Stewardship