


JRBP Survey Data Entry




Site number

Site 826



Dolichoderinae

- ☐ Linepithema humile (Argentine ant) 
- ☐ Tapinoma sessile
- ☐ Liometopum occidentale

Myrmicinae

- ☐ Crematogaster coarctata (acrobat ant) 
- ☐ Messor andrei (harvester ant)
- ☐ Temnothrax sp.
- ☐ Aphenogaster occidentalis 
- ☐ Pheidole californica 
- ☐ Cardiocondyla mauritanica (introduced)
- ☐ Pseudomyrmex apache (rare)

Formicinae

- ☐ Prenolepis imparis (winter ant) 
- ☐ Formica sp. 

Other

- ☐ Hypoconera
- ☐ Unknown

Notes

Save button

Tap to submit the observation

Image button

Tap to view an image of an ant of that species

Species boxes

Check the box for each species you find

Notes

Enter notes here. You may use multiple lines.

JRBP Survey User Interface

Upload status icon



Check mark: All observations are uploaded



Up arrow: Some observations need to be uploaded. Tap to upload.



Outline: Upload in progress

Observation list button

Tap to open the list of recent observations

Data entry button

Tap to record an observation at the selected site

Upload status bar



Green: All observations are uploaded



Amber with stripes: Some observations need to be uploaded



Blue with circles: Upload in progress

Map view

Tap on a site to select it. A line will appear between your location and the selected site.

Compass

Points toward magnetic north. Not available on all devices.

