

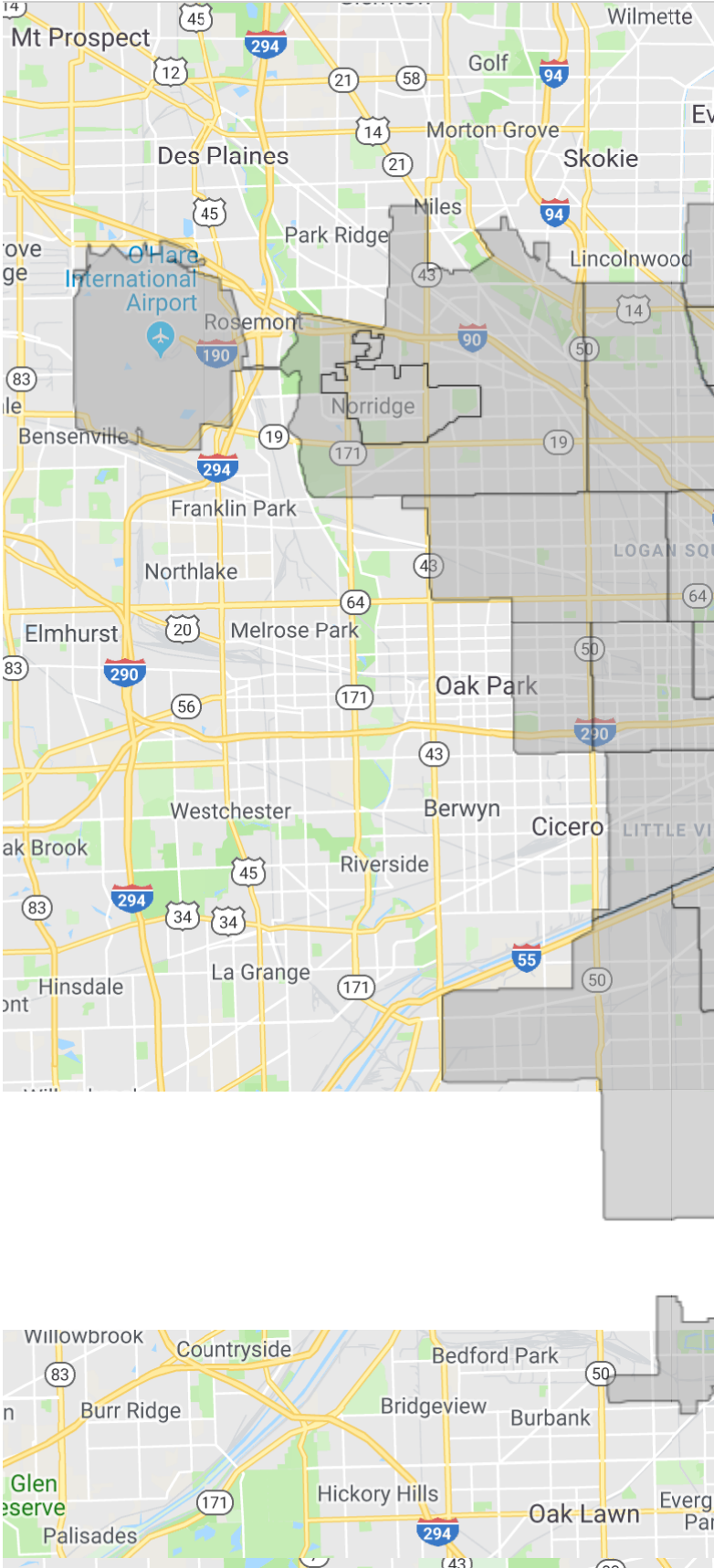


Boundaries - Police Districts (cu...

Current police district boundaries in Chicago. The data can be viewed on the Chicago Data Portal with


YouTube

(https://www.youtube.com/user/ChicagoIDept)
More Views Export Discuss Embed About



About This Dataset

Google ESRI

 (/profile/scy9-9wg4)

cocadmin (/profile/scy9-9wg4)

created Dec 19, 2012
updated Jul 11, 2018

Description

Current police district boundaries in Chicago. The data can be viewed on the Chicago Data Portal with a web browser. However, to view or use the files outside of a web browser, you will need to use compression software and special GIS software, such as ESRI ArcGIS (shapefile) or Google Earth (KML or KMZ), is required.

Activity

Community Rat...

Your Rating

Raters

Visits 15660

Downloads 3705

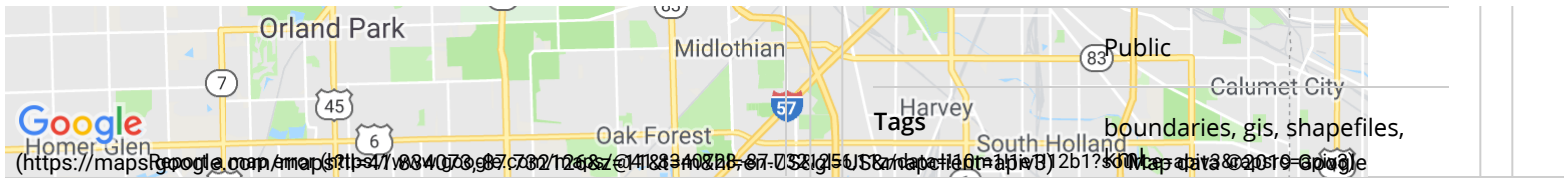
Comments 0

Contributors 0

Meta

Category Public Safety

Permissions



(/)

Terms of Use (http://www.cityofchicago.org/city/en/narr/foia/data_disclaimer.html)

Privacy Policy (<http://www.cityofchicago.org/city/en/general/privacy.html>)

© 2019 City of Chicago

Web Standards (<http://www.cityofchicago.org/city/en/general/standards.html>) Contact Us ([/nominate](#))