

# Geographic distribution of baseline survey data

Michael Hotard and Saurabh Khanna

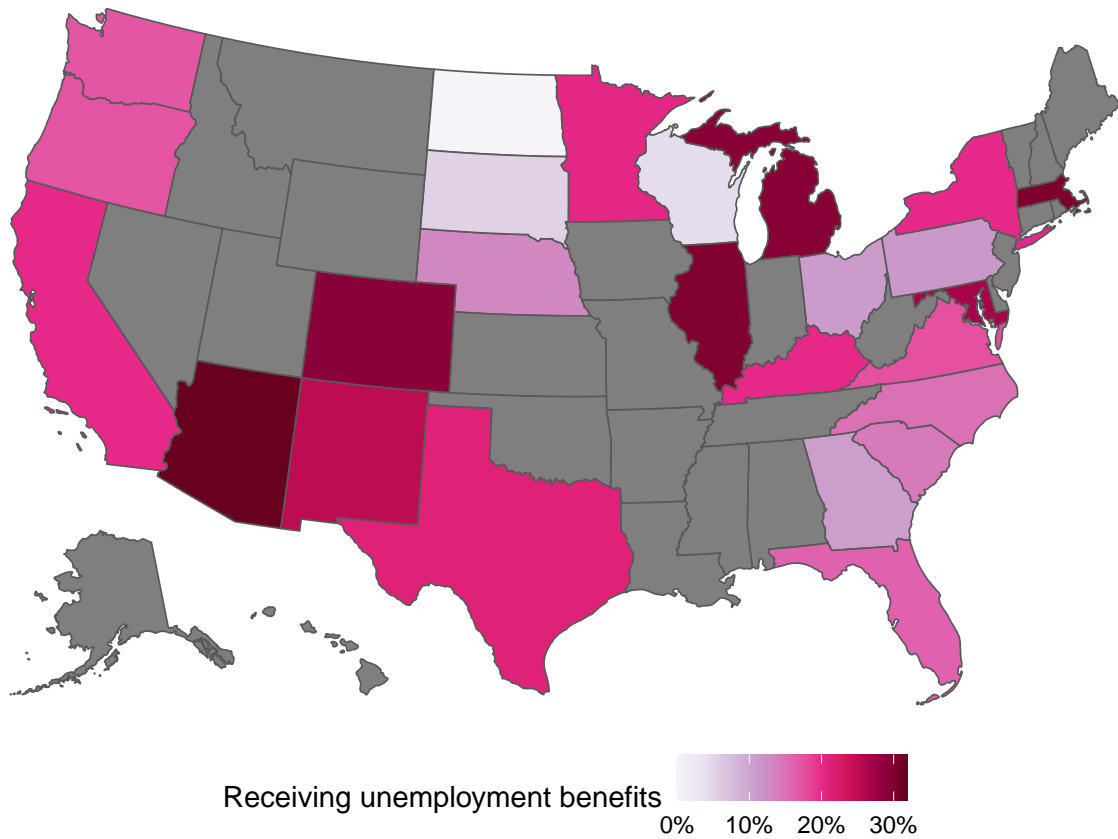
2020-09-16

## Contents

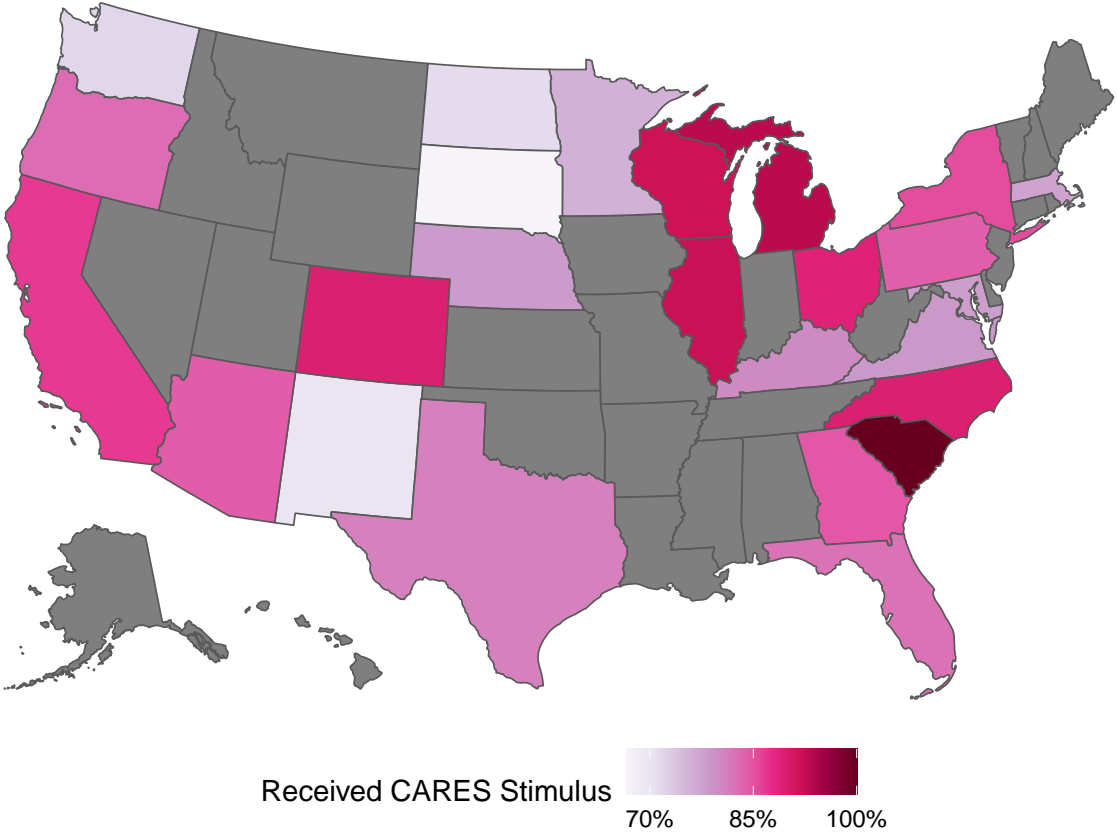
<b>Spatial plots</b>	<b>2</b>
Unemployment benefits . . . . .	2
CARES Stimulus . . . . .	3
Food Security . . . . .	4
Housing rent paid on time . . . . .	5
Household size . . . . .	6
Children in household . . . . .	7
Year of arrival . . . . .	8
Year of birth . . . . .	9

## Spatial plots

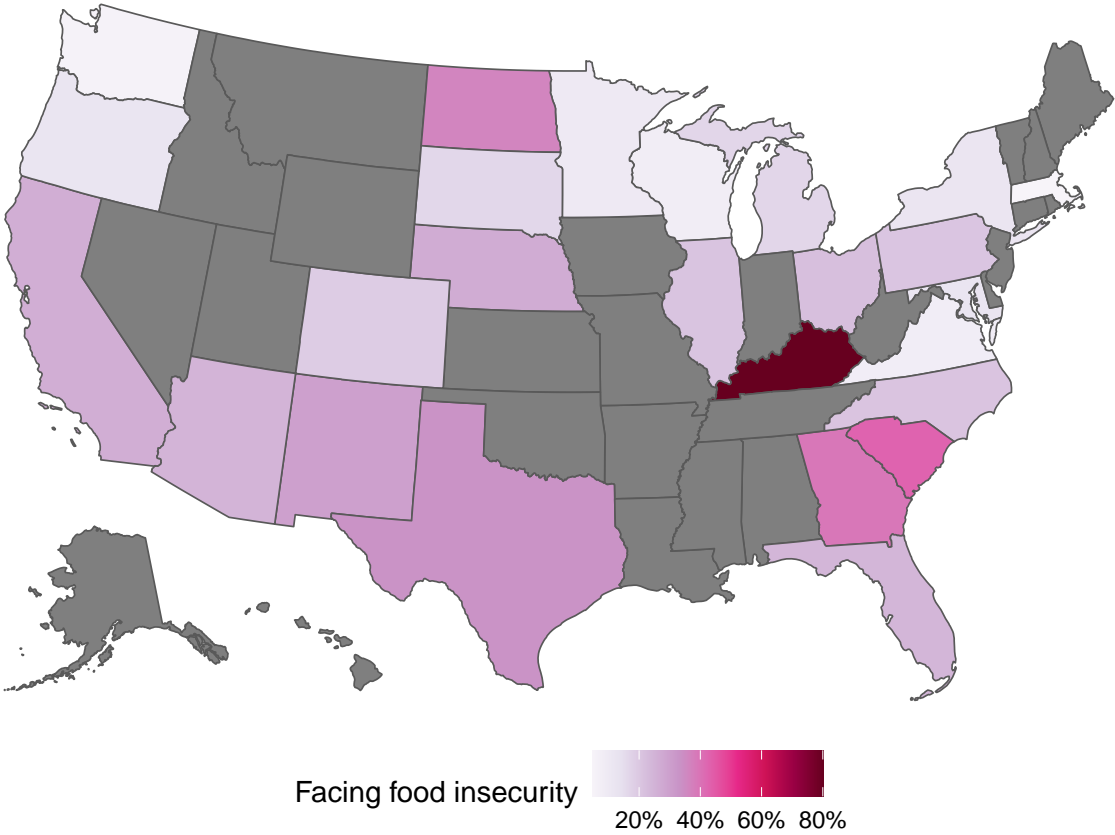
### Unemployment benefits




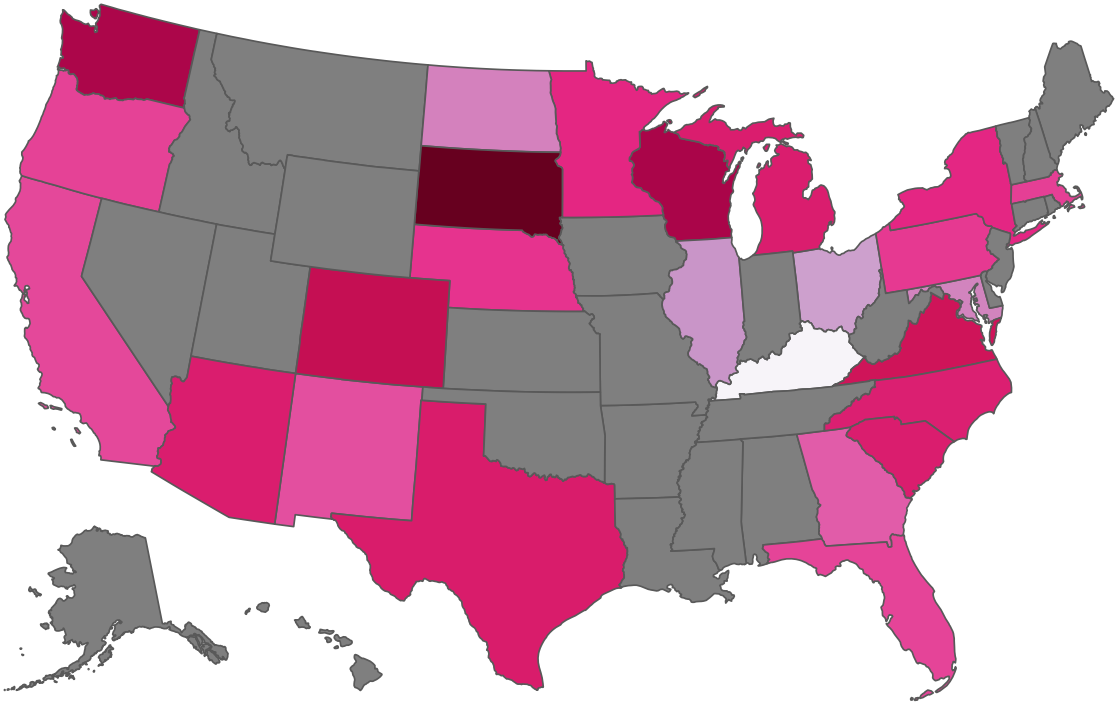
CARES Stimulus



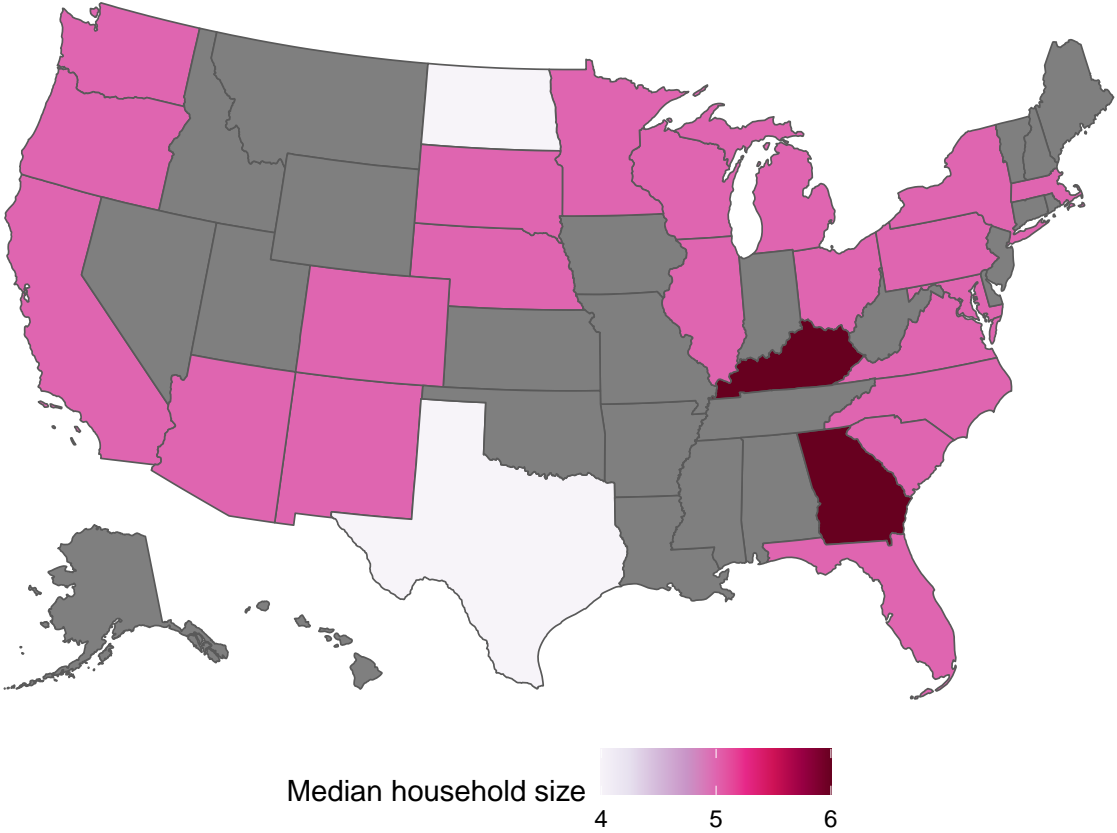
Food Security



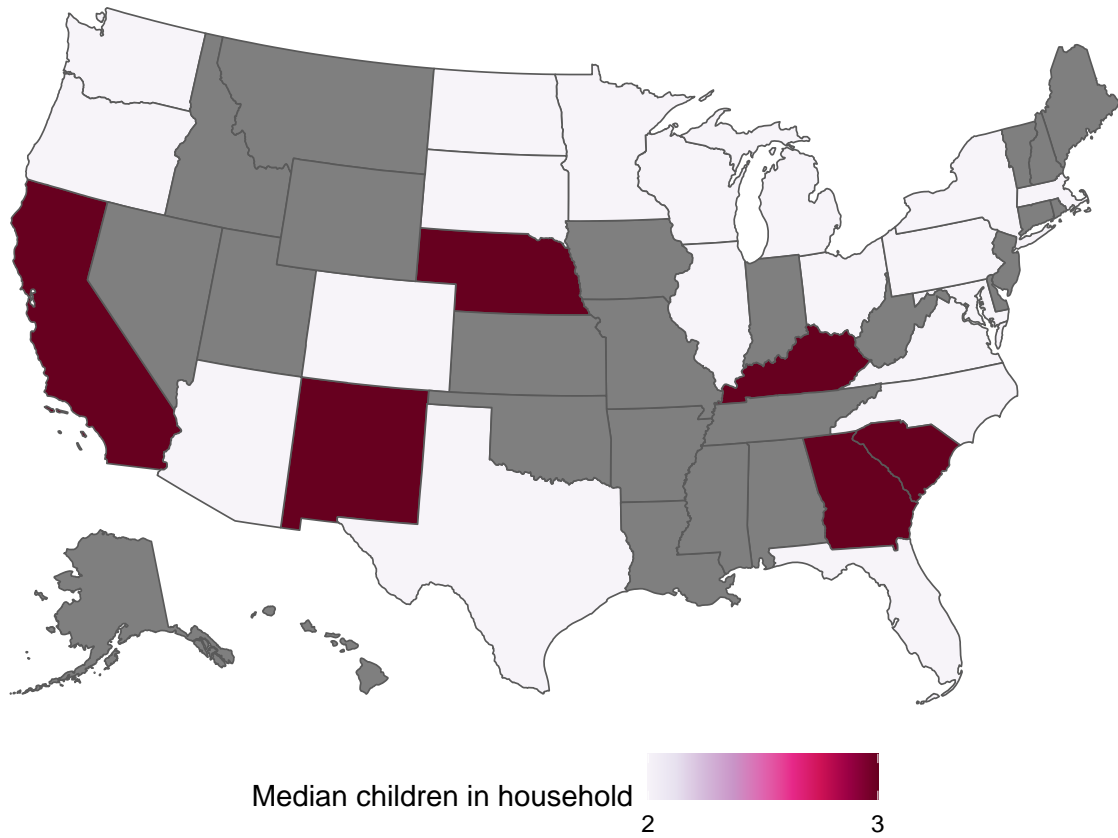
Housing rent paid on time



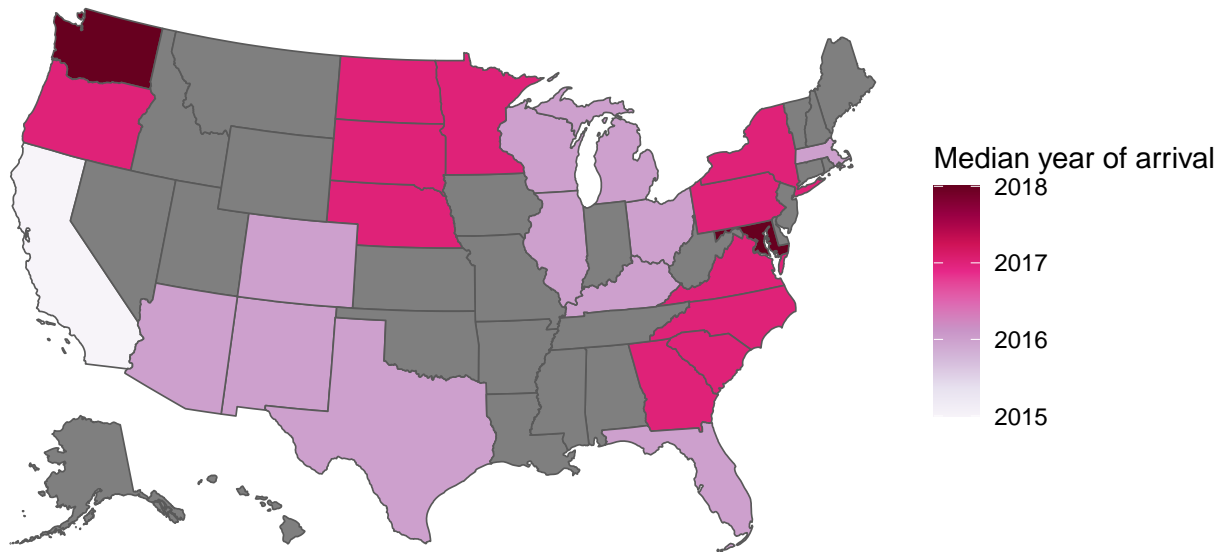
Household size



## Children in household



## Year of arrival





## Year of birth

