



November 22, 2023 | 10:30-11:30am
In-Person Workshop

Intro to Making and Sharing Maps with ArcGIS Pro

u.mcmaster.ca/scds-events

DASH

SCDS

Library

McMaster
University 

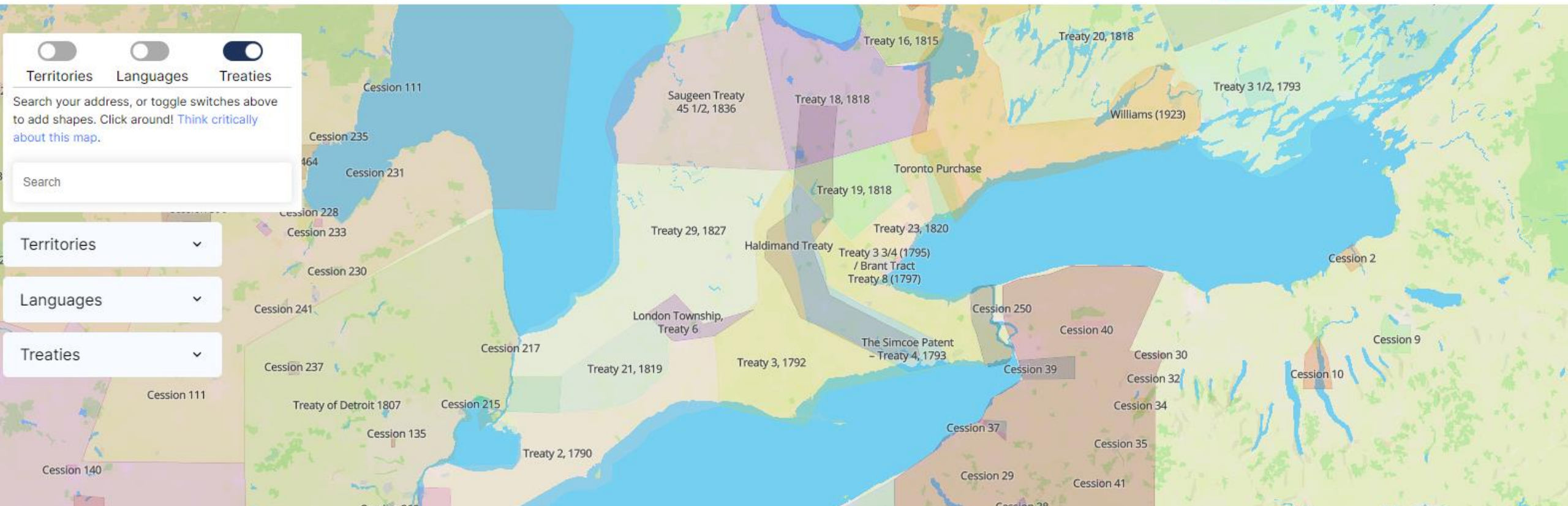
Introduction to Making and Sharing Maps with ArcGIS Pro

Christine Homuth

GIS Specialist, Sherman Centre for Digital Scholarship

DASH Workshop Series

November 22, 2023



Land Acknowledgement

McMaster University is located on the traditional Territories of the Mississauga and Haudenosaunee Nations, and within the lands protected by the “Dish With One Spoon” wampum agreement.

Code of Conduct

The Sherman Centre and the McMaster University Library are committed to fostering a supportive and inclusive environment for its presenters and participants.

As a participant in this session, you agree to support and help cultivate an experience that is collaborative, respectful, and inclusive, as well as free of harassment, discrimination, and oppression. We reserve the right to remove participants who exhibit harassing, malicious, or persistently disruptive behaviour.

Please refer to our code of conduct webpage for more information:
scds.ca/events/code-of-conduct/

Certificate Program

The Sherman Centre offers a Certificate of Attendance that rewards synchronous participation at 7 workshops. We also offer concentrations in Data Analysis and Visualization, Digital Scholarship, and Research Data Management.

Learn more about the Certificate Program: <https://scds.ca/certificate-program>

Verify your participation at a session: <https://u.mcmaster.ca/verification>

At an unspecified point during the workshop, a code will be read aloud. This is the answer to the third question of the form.



Poll

What are you hoping to take away, or learn, from this workshop?

<https://arcg.is/08XzrW>



Learning Outcomes



Get to know the ArcGIS Pro interface



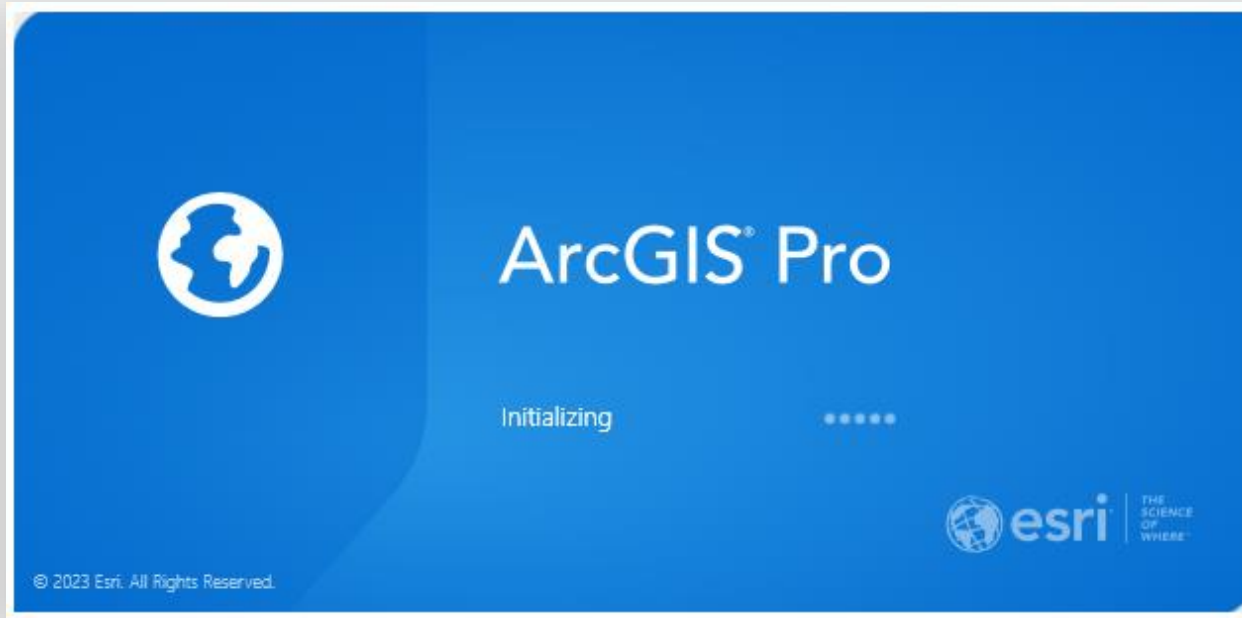
Learn how to symbolize different types of data



Create a map using ArcGIS Pro



Know where you can get additional help and resources in the future



Download the Project Package:

<https://scds.github.io/dash23-24/>

(Filename: *Making_Sharing_Maps_Project_Package*)




ArcGIS Pro - Intro Resources

- [Quick Start Tutorials](#)
- Learn the Basics
 - [Introducing ArcGIS Pro](#)
 - [Navigate Maps and Scenes](#)
- [Learn ArcGIS Tutorial Gallery](#)
- [Get familiar with ArcGIS Pro](#) (video series)

Map Symbolology - Resources

- [Quick Start Tutorials](#)
- Visualize
 - [Symbolize map layers](#)
 - [Label the map](#)
- [Design symbology for a thematic map](#)
- How to Lie with Maps, book by Mark Monmonier



Create and Share Maps - Resources

- Add data to a project
- Author a map
- Make a layout
- Share a web map

GIS Help and Resources

Sherman Centre for Digital Scholarship (SCDS)

- [ArcGIS at McMaster University Library](#)
- [Workshops](#)
- [Online Learning Catalogue](#)

Esri

- [ArcGIS Blog](#)
- [Esri Academy](#)
- [Esri Canada Webinars](#)
- [Learn ArcGIS Tutorial Gallery](#)
- [Massive Open Online Courses \(MOOCs\)](#)

Questions?

Book an appointment with GIS Services:

<https://libcal.mcmaster.ca/appointments/gis>

Contact GIS Services:

libgis@mcmaster.ca