



Natural Earth

Free vector and raster map data at 1:10m, 1:50m, and 1:110m scales

Search for:

- [Home](#)
- [Features](#)
- [Downloads](#)
- [Blog](#)
- [Issues](#)
- [Corrections](#)
- [About](#)

« [Downloads](#)

1:10m Physical Vectors

[Download all 10m physical themes](#) (49.99 MB) version 5.1.1

Files have been downloaded 2,169,127 times.

NOTE: Version number indicates the update cycle when that theme was last updated. An older version number indicates updates have not been necessary since then.

Coastline



Includes major islands.

[Download coastline](#) (2.93 MB) version 4.1.0

[About | Issues | Version History »](#)

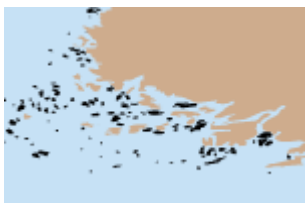


Land polygons including major islands.

[Download land](#) (3.12 MB) version 5.1.1

[Download scale rank](#) (3.25 MB) version 5.1.1

[About | Issues | Version History »](#)



Islands that are 2 sq. km or less in size.

[Download minor islands](#) (307.55 KB) version 4.1.0

[Download minor island coastline](#) (303.18 KB) version 4.1.0

[About | Issues | Version History »](#)



Coral reefs and atolls.

[Download reefs](#) (174.12 KB) version 4.0.0

[About | Issues | Version History »](#)

Land

Minor Islands

Reefs

Ocean

**Rivers + lake
centerlines**

**Lakes +
Reservoirs**

**Physical
Labels**

Playas

**Antarctic Ice
Shelves**



Ocean polygon split into contiguous pieces.

[Download ocean](#) (3.04 MB) version 5.1.1
[Download scale rank](#) (3.1 MB) version 5.1.1

[About | Issues | Version History »](#)

Single-line drainages including optional lake centerlines and supplementary data for North America and Europe.

[Download rivers and lake centerlines](#) (1.98 MB) version 5.0.0
[Download with scale ranks + tapering](#) (2.3 MB) version 5.0.0
[Download Australia supplement](#) (401.62 KB) version 5.0.0
[Download Europe supplement](#) (584.96 KB) version 5.0.0
[Download North America supplement](#) (3.07 MB) version 5.0.0

[About | Issues | Version History »](#)

Natural and artificial lakes.

[Download lakes](#) (2.24 MB) version 5.0.0
[Download historic lakes](#) (27.12 KB) version 5.0.0
[Download pluvial lakes](#) (214.24 KB) version 4.0.0
[Download Australia supplement](#) (96.06 KB) version 5.0.0
[Download Europe supplement](#) (180.74 KB) version 5.0.0
[Download North America supplement](#) (656.21 KB) version 5.0.0

[About | Issues | Version History »](#)

Area and point labels of major physical features.

[Download label areas](#) (1.94 MB) version 5.0.0
[Download label points](#) (85.32 KB) version 5.0.0
[Download elevation points](#) (234.52 KB) version 5.0.0
[Download marine areas](#) (918.51 KB) version 5.1.0

[About | Issues | Version History »](#)

Salt pans and intermittent lakes.


[Download playas](#) (99.25 KB) version 5.0.0

[About | Issues | Version History »](#)

Year-round ice shelves fringing Antarctica.

[Download Antarctic ice shelves](#) (159.82 KB) version 4.0.0
[Download Antarctic ice shelf edge](#) (97.37 KB) version 4.0.0

[About | Issues | Version History »](#)



Nested polygons for each depth created from SRTM Plus.

our [announcement list](#).

• Find a Problem?

Thank You

Glaciated Areas

Includes glaciers and recently deglaciated areas.

[Download glaciated areas](#) (1.57 MB) version 4.0.0

[About | Issues | Version History »](#)

Bathymetry

Geographic lines

Tropical and polar circles, equator, and International Date Line.

[Download geographic lines](#) (30.54 KB) version 5.0.0

[About | Issues | Version History »](#)

Graticules

Physical Building Blocks – 10m

• Stay up to Date

Know when a new version of Natural Earth is released by subscribing to

[Download all](#) (14.86 MB) version 4.1.0
[Download 0m](#) (2.86 MB) version 4.0.0
[Download 200 m](#) (1.14 MB) version 4.0.0
[Download 1,000 m](#) (741.13 KB) version 4.0.0
[Download 2,000 m](#) (1.23 MB) version 4.0.0
[Download 3,000 m](#) (2.41 MB) version 4.0.0
[Download 4,000 m](#) (3.43 MB) version 4.0.0
[Download 5,000 m](#) (2.72 MB) version 4.0.0
[Download 6,000 m](#) (279.06 KB) version 4.0.0
[Download 7,000 m](#) (35.54 KB) version 4.0.0
[Download 8,000 m](#) (17.82 KB) version 4.0.0
[Download 9,000 m](#) (12.9 KB) version 4.0.0
[Download 10,000 m](#) (8.99 KB) version 4.0.0

[About](#) | [Issues](#) | [Version History](#) »

Grids at 1, 5, 10, 15, 20, and 30° intervals. Includes WGS84 bounding box.

[Download all graticules](#) (1.89 MB) version 4.0.0
[Download 1 degree](#) (1.39 MB) version 4.0.0
[Download 5](#) (211.05 KB) version 4.0.0
[Download 10](#) (104.55 KB) version 4.0.0
[Download 15](#) (75.61 KB) version 4.0.0
[Download 20](#) (61.6 KB) version 4.0.0
[Download 30](#) (42.38 KB) version 4.0.0
[Download bounding box](#) (18.37 KB) version 4.0.0

[About](#) | [Issues](#) | [Version History](#) »



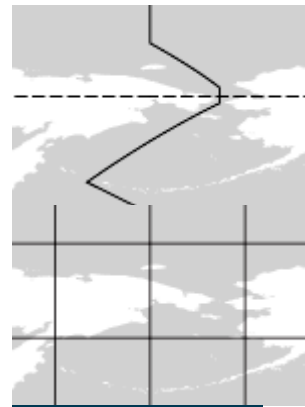
Label points, seams, and more!

[Download land and ocean label points](#) (90.91 KB) version 4.1.0
[Download minor islands label points](#) (60.31 KB) version 4.1.0
[Download land and ocean seams](#) (65.25 KB) version 4.1.0
[Download all physical building blocks](#) (3.43 MB) version 4.1.0

[About](#) | [Issues](#) | [Version History](#) »




Shaded Relief



Our data downloads are generously hosted by **Amazon Web Services** since 2021 and previously Florida State University.

Supported by:



Submit suggestions and bug reports via [Github Issues](#) and track the progress of your edits.



XNR Productions Inc.



The Washington Post



Kelso Cartography



Stamen

© 2009 - 2025. Natural Earth. All rights reserved.

Powered by [WordPress](#)

[Staff Login »](#)