








Ledena pećina u Momče, Montenegro

25 m

Length: 118 m
Depth: 84 m
Surveyed by: Paweł Krawczyk, Jarosław Rogalski 2025

Legend

- | | | | |
|---|----------------|---|-----------------------|
|  | wall |  | possible continuation |
|  | presumed wall |  | rock border |
|  | debris |  | flowstone |
|  | flowstone wall | | |