








Obodska cave, Montenegro

25 m

Length: 324 m
Depth: 28 m
Surveyed by: Paweł Krawczyk, Milos Pavicevic 2025

- Legend
- | | | | |
|---|-------------------|---|------------|
|  | entrance |  | border |
|  | wall |  | water |
|  | blocks, breakdown |  | water flow |
|  | rock border | | |