

ISS Tracking Data Querier Systems Diagram



Uses *make all* to create web server

Containerized web server (Docker)

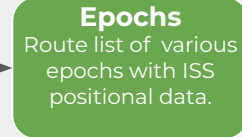


Uses *HTTP GET*



HTTP Routes

Positional Data Routes



Specific Epoch Positional Data

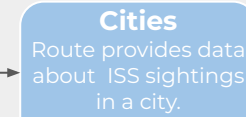
Sighting Data Routes



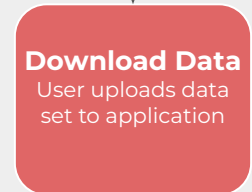
Specific Country Sighting Data



Specific Region Sighting Data



Specific City Sighting Data



Uses *HTTP POST*