



# Real Estate in King County

An exploration of housing features and how  
they affect home value


By Micah Shackelford



# Summary

Goal: Become more data driven in our listing prices

Question: Which features attribute the best towards housing price

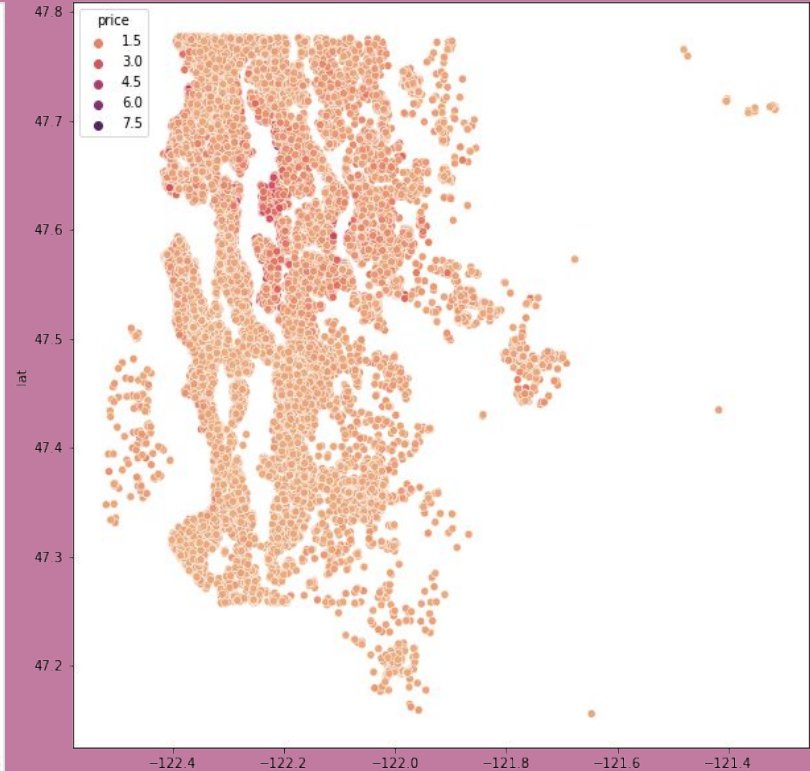
- 
- Data comes from King County House Sale
  - Data includes price and a large range of features including number of bedrooms, number of bathrooms, square footage, zipcode, grade of the house, condition, etc.



# Process

1. Obtain Data
2. Clean Data
3. Data Exploration
4. Build Model
5. Interpret Results

A topographic map of the Lake Umbagog watershed area. The map shows the lake in the center, surrounded by various towns and roads. The terrain is depicted with contour lines, indicating elevation. The map includes labels for towns such as Bethel, Bangor, and Bangor, and roads such as Route 1 and Route 2. The map also shows the location of the Lake Umbagog watershed area, which is outlined in black.

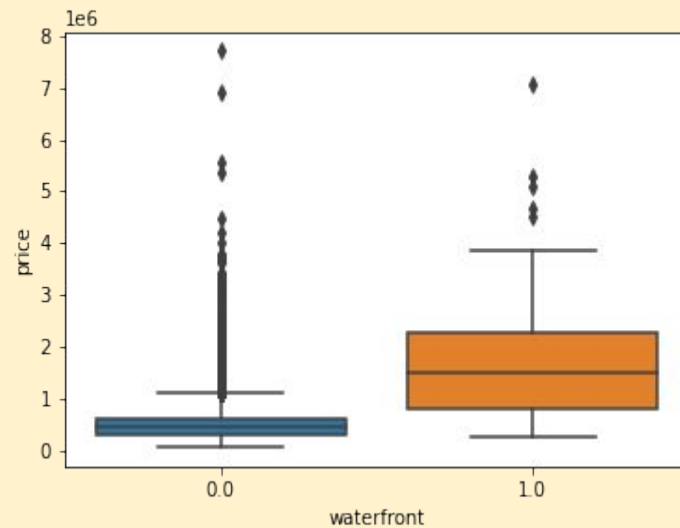
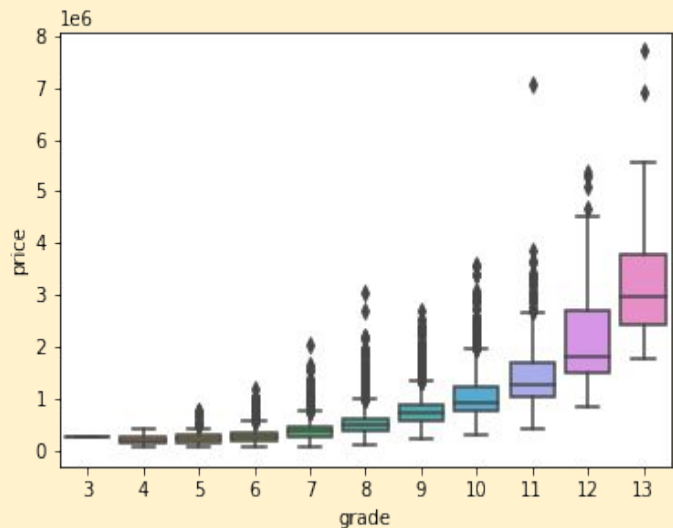
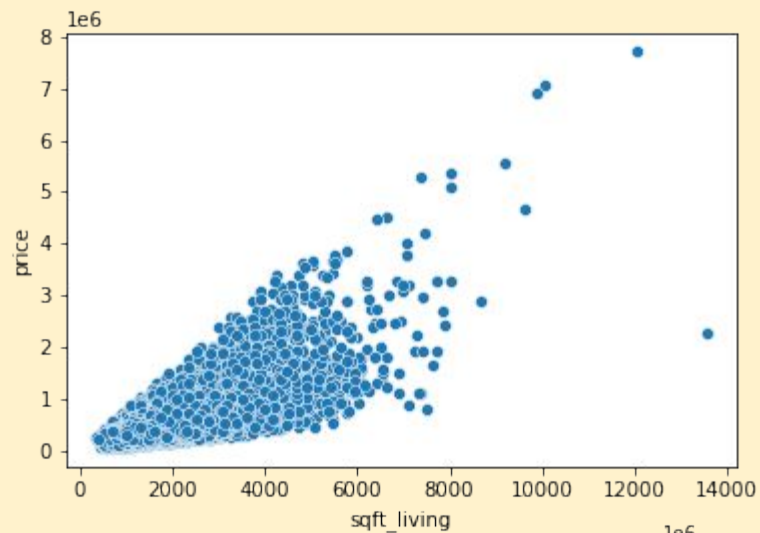





# The Model

Number of Features	25
Score	.678*
Important Features	Waterfront, Square Footage, Grade

\*67.8% of the variation in price is explained by the features





# Future Analysis

- Explore renovations to see how well they improve housing price
- Further improve our model and update our data
- Take a closer look at the condition feature





# Thank You!

Micah Shackelford

Github: <https://github.com/shackemn>