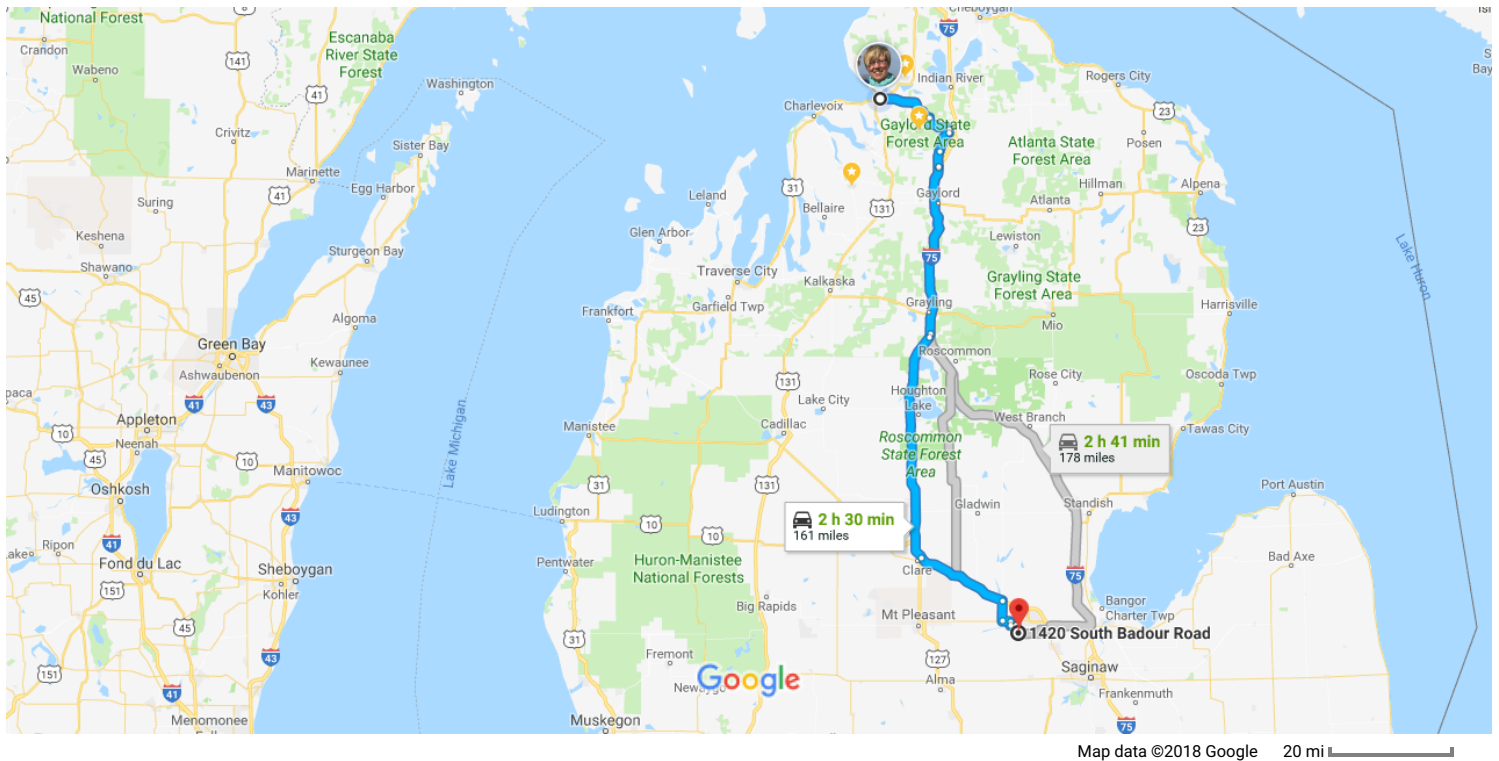




45.3747664, -84.9491546 to 1420 South Badour Road, Midland, MI

Drive 161 miles, 2 h 30 min

Trip is there and back (161 miles \* 2 = 322 miles). Given the IRS rate of \$00.14/mile, 322 miles \* \$00.14/mile = \$45.08




45.3747664, -84.9491546

Get on I-75 S in Vanderbilt from E Mitchell St, Wolverine Rd and S Straits Hwy


- 37 min (31.1 mi)
1. Head east on E Lake St toward Summit St  
0.2 mi
  2. E Lake St turns right and becomes Kalamazoo Ave  
335 ft
  3. Turn left onto E Mitchell St  
14.5 mi
  4. Continue onto Wolverine Rd  
6.5 mi
  5. Turn right onto Shire Rd  
0.8 mi
  6. Turn right onto S Straits Hwy  
5.0 mi
  7. Continue onto Old 27 N  
3.6 mi
  8. Turn right to merge onto I-75 S toward Saginaw  
0.3 mi

Continue on I-75 S. Take US-127 S to M-30 S/N Meridian Rd in Lincoln Township. Take the M-30 exit from US-10 E


- 1 h 35 min (118 mi)
9. Merge onto I-75 S  
40.3 mi

-  10. Use the right 2 lanes to take exit 249 for U.S. 127 toward Clare/Lansing  


---

0.9 mi
-  11. Continue onto US-127 S  

---

54.1 mi
-  12. Keep left at the fork to continue on US-10 E  


---

22.3 mi
-  13. Take the M-30 exit toward W Branch  


---

0.2 mi


**Continue on M-30 S/N Meridian Rd. Take M-20 E and S Woodcock Rd to S Badour Rd in Homer Township**

- 
- 16 min (11.7 mi)
-  14. Turn left onto M-30 S/N Meridian Rd  


---

4.9 mi
  -  15. Turn left onto M-20 E  


---

1.9 mi
  -  16. Turn right onto S Homer Rd  


---

1.0 mi
  -  17. Turn left onto E Prairie Rd  


---

1.1 mi
  -  18. Merge onto E Pine River Rd  


---


0.4 mi
  -  19. Turn right onto S Woodcock Rd  

---

1.5 mi
  -  20. Turn left onto E Stewart Rd  

---

0.5 mi
  -  21. Turn right onto S Badour Rd  

 Destination will be on the right

---

0.4 mi

## 1420 S Badour Rd

Midland, MI 48640

These directions are for planning purposes only. You may find that construction projects, traffic, weather, or other events may cause conditions to differ from the map results, and you should plan your route accordingly. You must obey all signs or notices regarding your route.