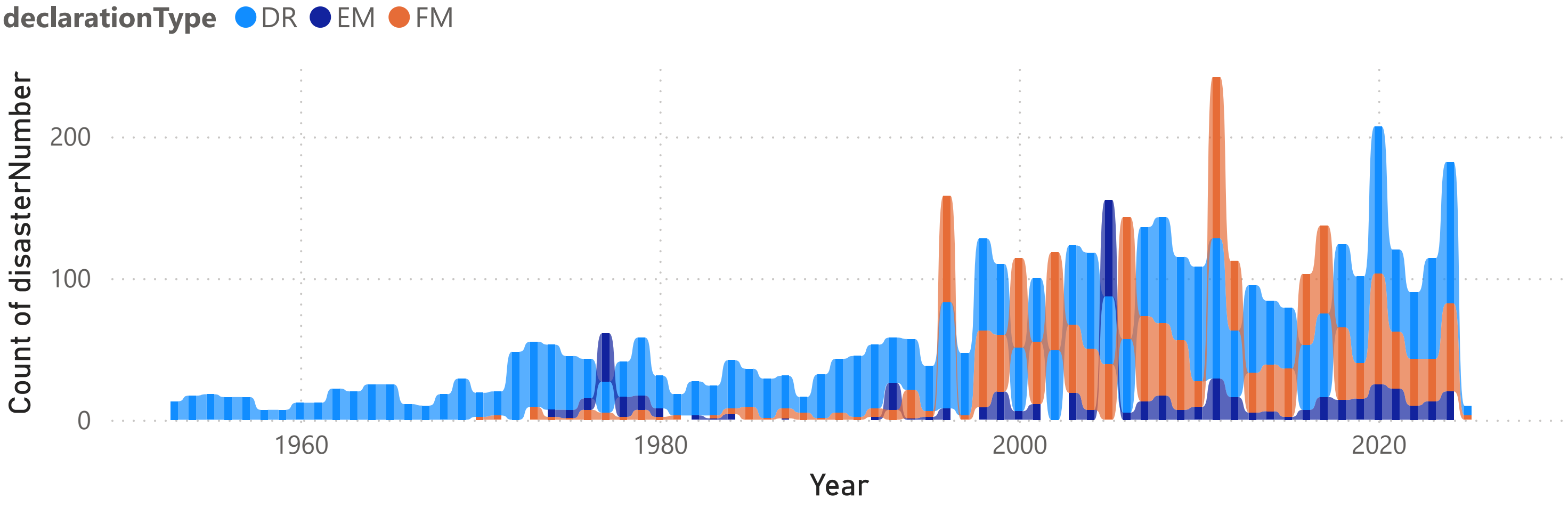
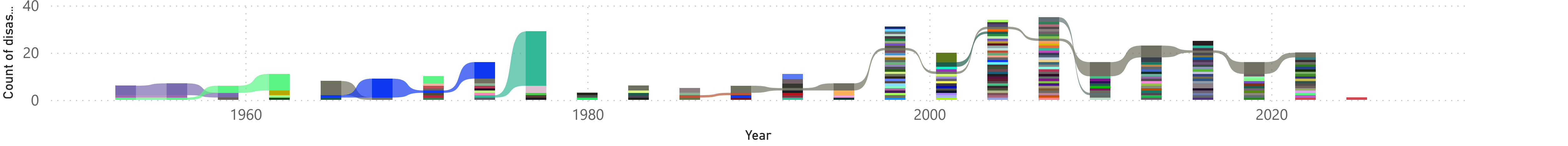
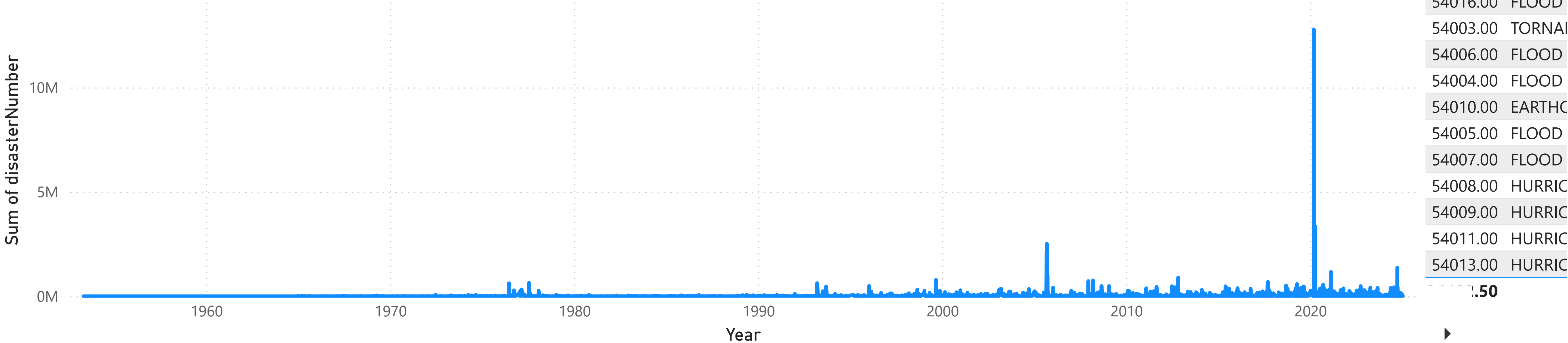


Count of disasterNumber by Year and declarationType



Year	Quarter	Month	Day	Average of declarationRequestNumber	declarationType
1953	Qtr 2	May	2	53013.00	TORNADO
1953	Qtr 2	May	15	53003.00	TORNADO
1953	Qtr 2	May	29	53005.00	FLOOD
1953	Qtr 2	June	2	53004.00	TORNADO
1953	Qtr 2	June	6	53006.00	FLOODS
1953	Qtr 2	June	9	53007.00	TORNADO
1953	Qtr 2	June	11	53008.00	FLOOD
1953	Qtr 2	June	11	53009.00	TORNADO
1953	Qtr 2	June	19	53010.00	FLOOD
1953	Qtr 3	July	2	53011.00	FOREST
1953	Qtr 4	October	22	53015.00	FLOOD
1953	Qtr 4	October	30	53012.00	SEVERE

Sum of disasterNumber by Year, Quarter, Month and Day



- ← state
- AK
- AL
- AR
- AS
- AZ
- CA
- CO
- CT
- DC
- DE
- FL
- FM
- GA
- GU
- HI
- IA
- ID
- IL
- IN
- KS
- KY
- LA
- MA
- MD
- ME
- MH
- MI
- MN
- MO
- MP
- MS
- MT
- NC

lastRefresh

8/27/2024

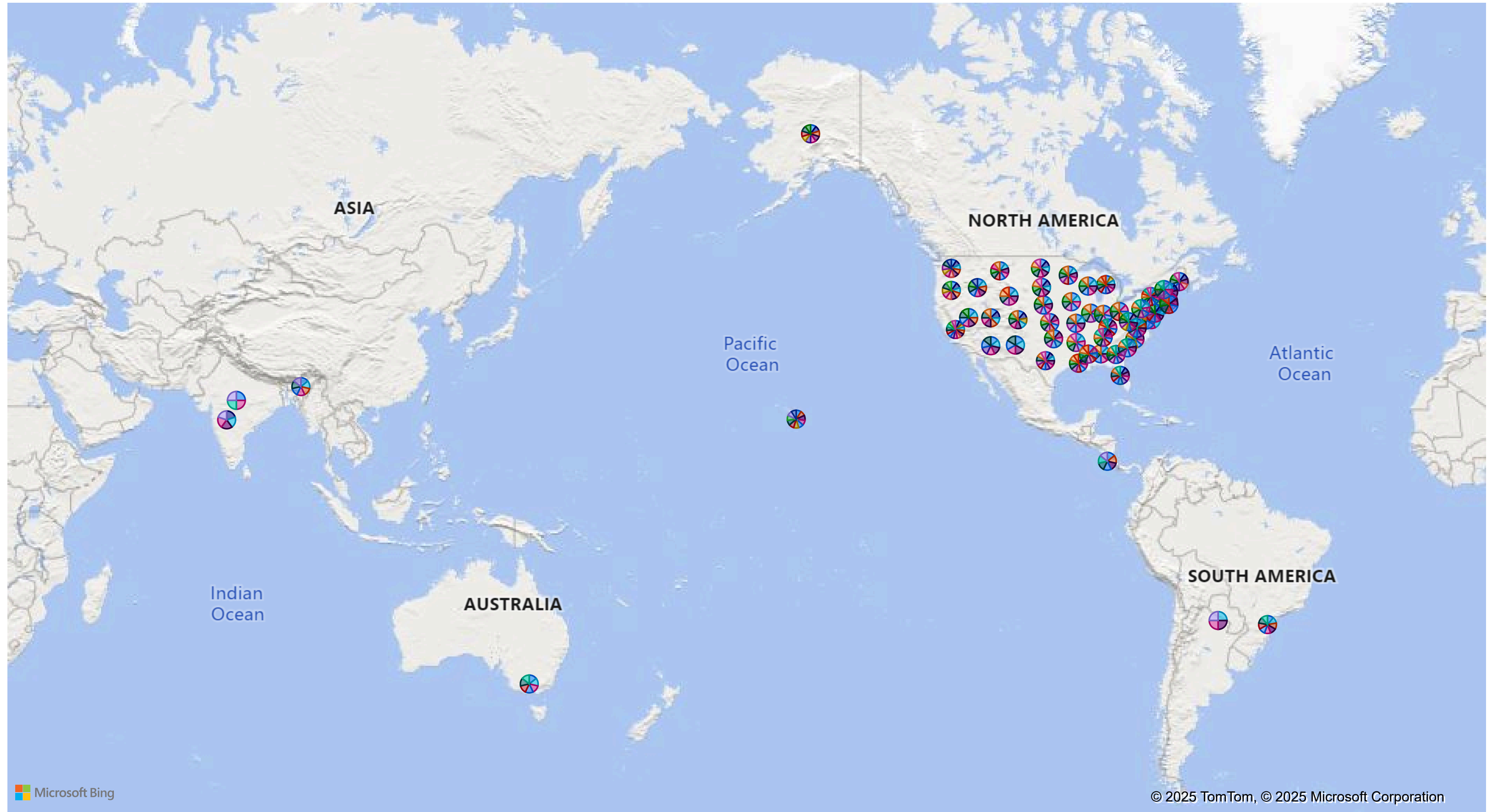


1/24/2025



Count of incidentType by state and incidentType

incidentType ● Biological ● Chemical ● Coastal St... ● Dam/Le... ● Drought ● Earthqu... ● Fire ● Fishing ... ● Flood ● Freezing ● Human ... ● Hurricane ▶



Emergency Management Officials

lastRefresh

8/27/2024

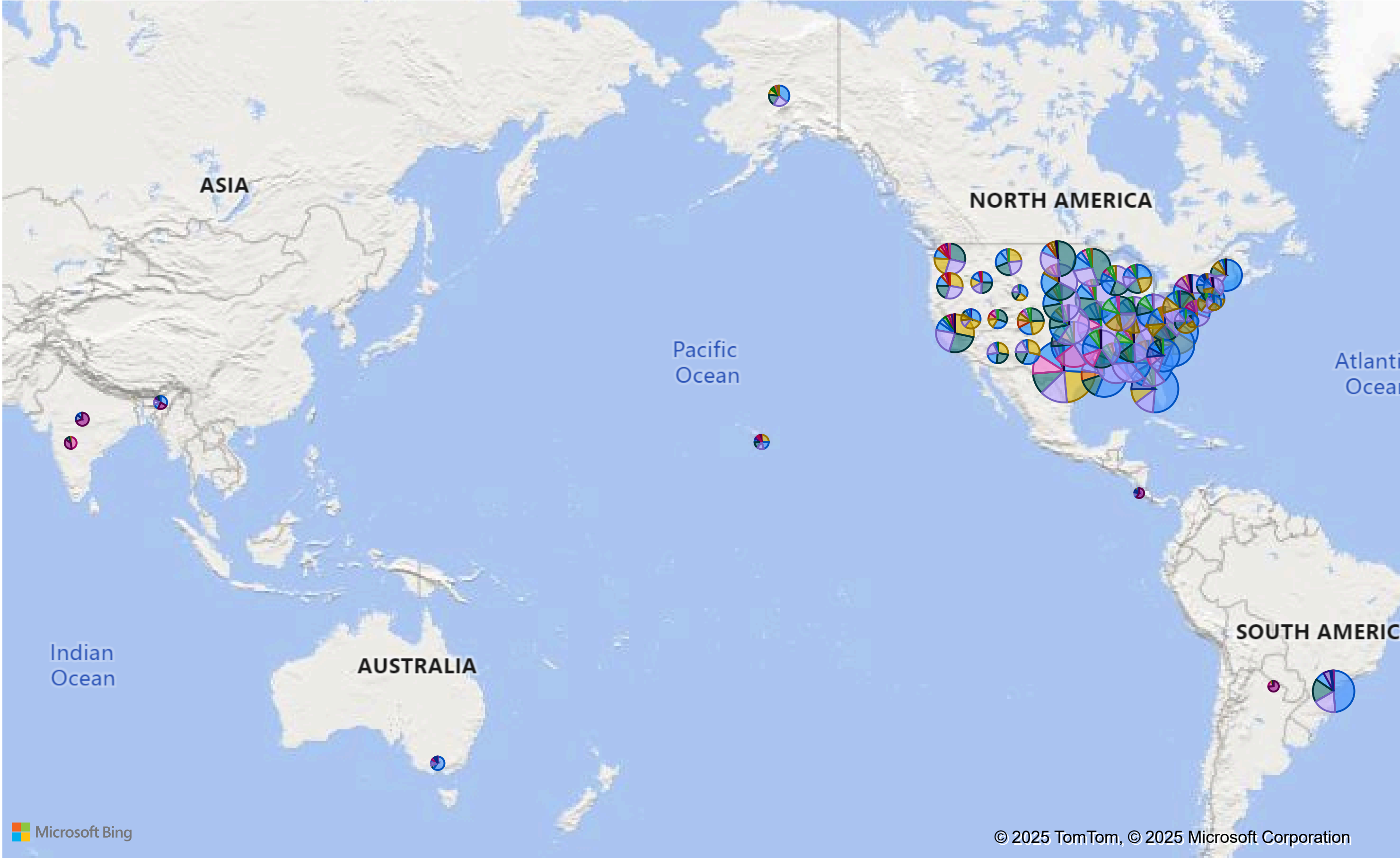
1/24/2025

incidentType

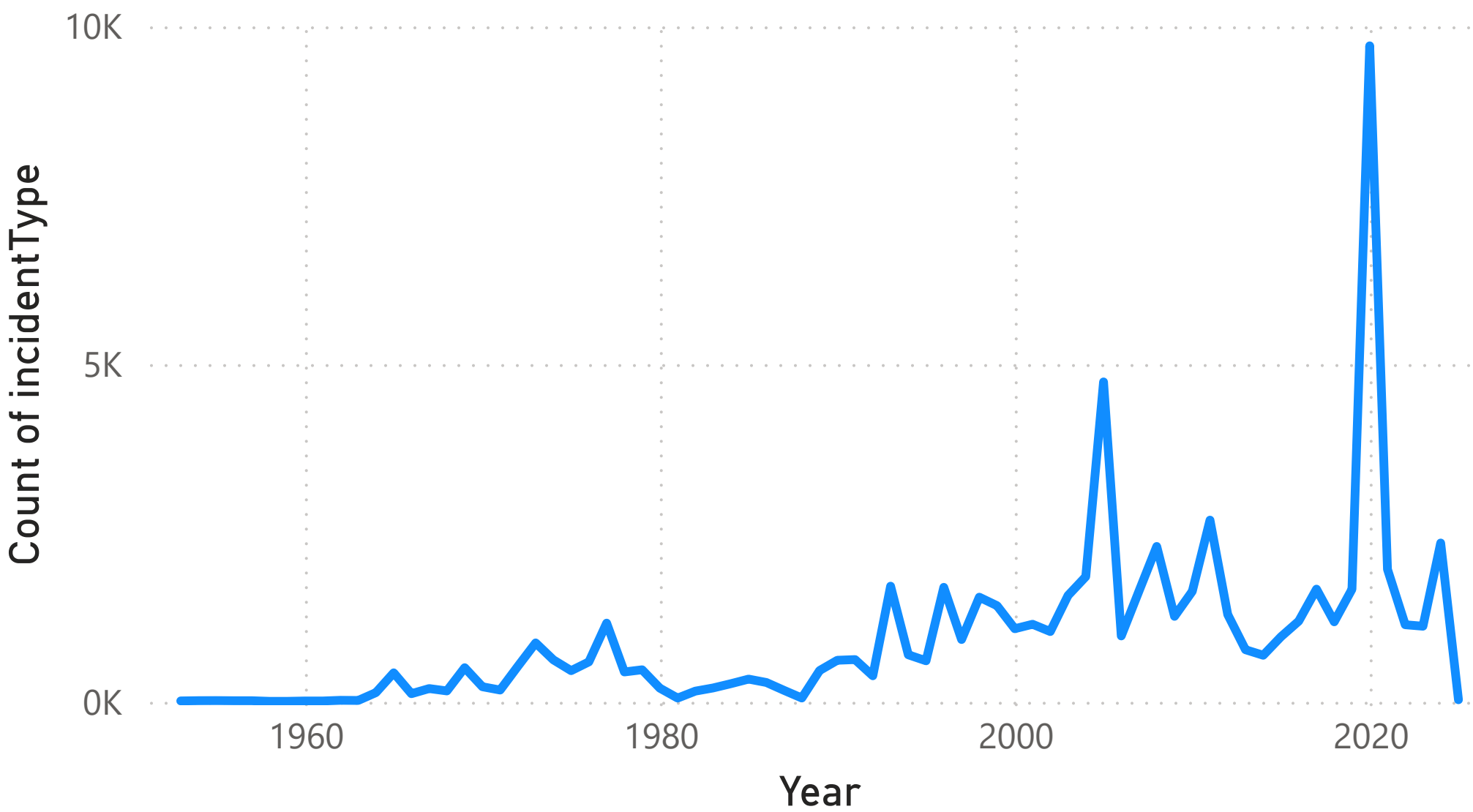
All

Count of incidentType and Latest declarationDate by State and incidentType

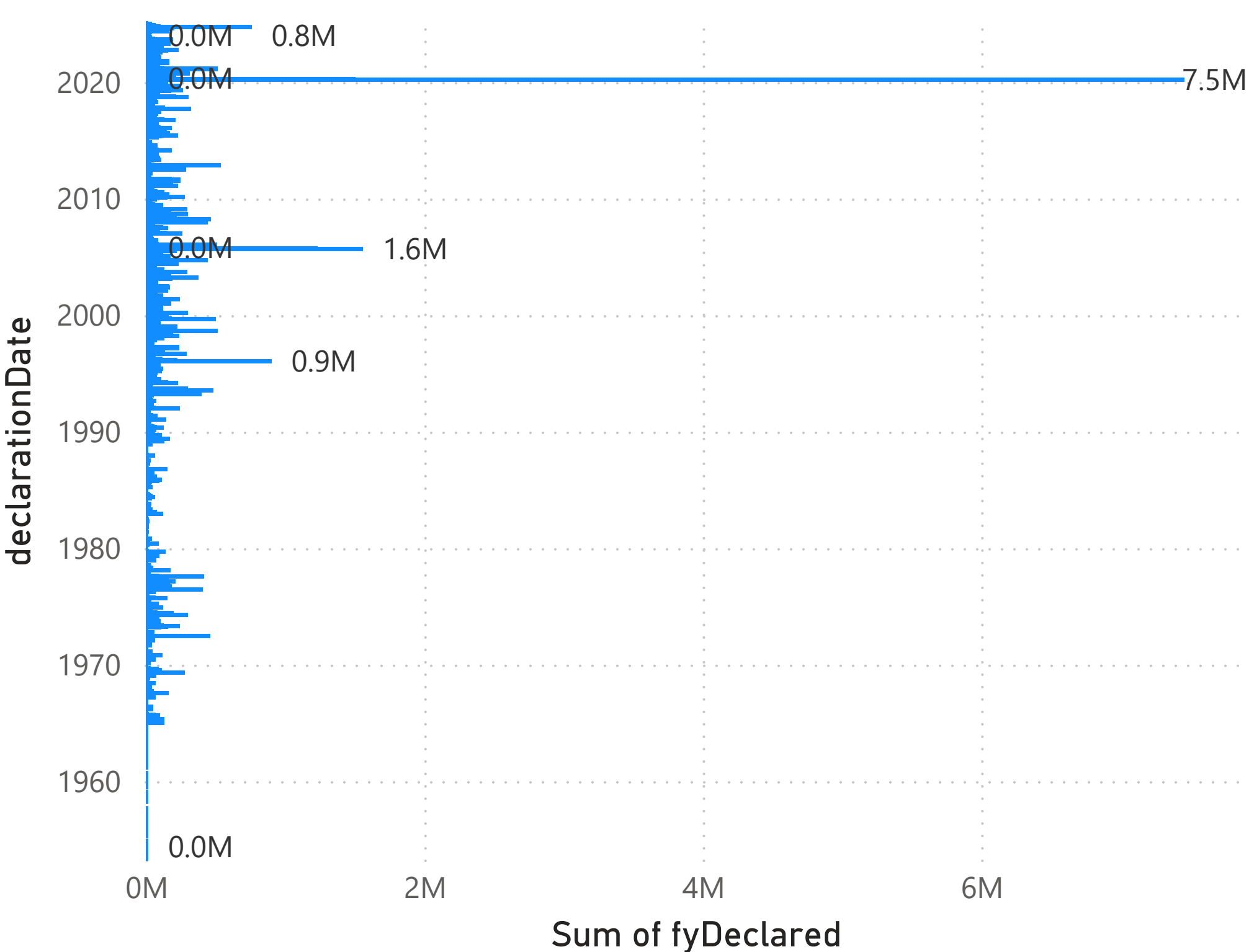
incidentType Biological Chemical Coastal St... Dam/Lev... Drought Earthquake Fire Fishing ... Flood



Count of incidentType by Year



Sum of fyDeclared by declarationDate



Affected Community Members

incidentType

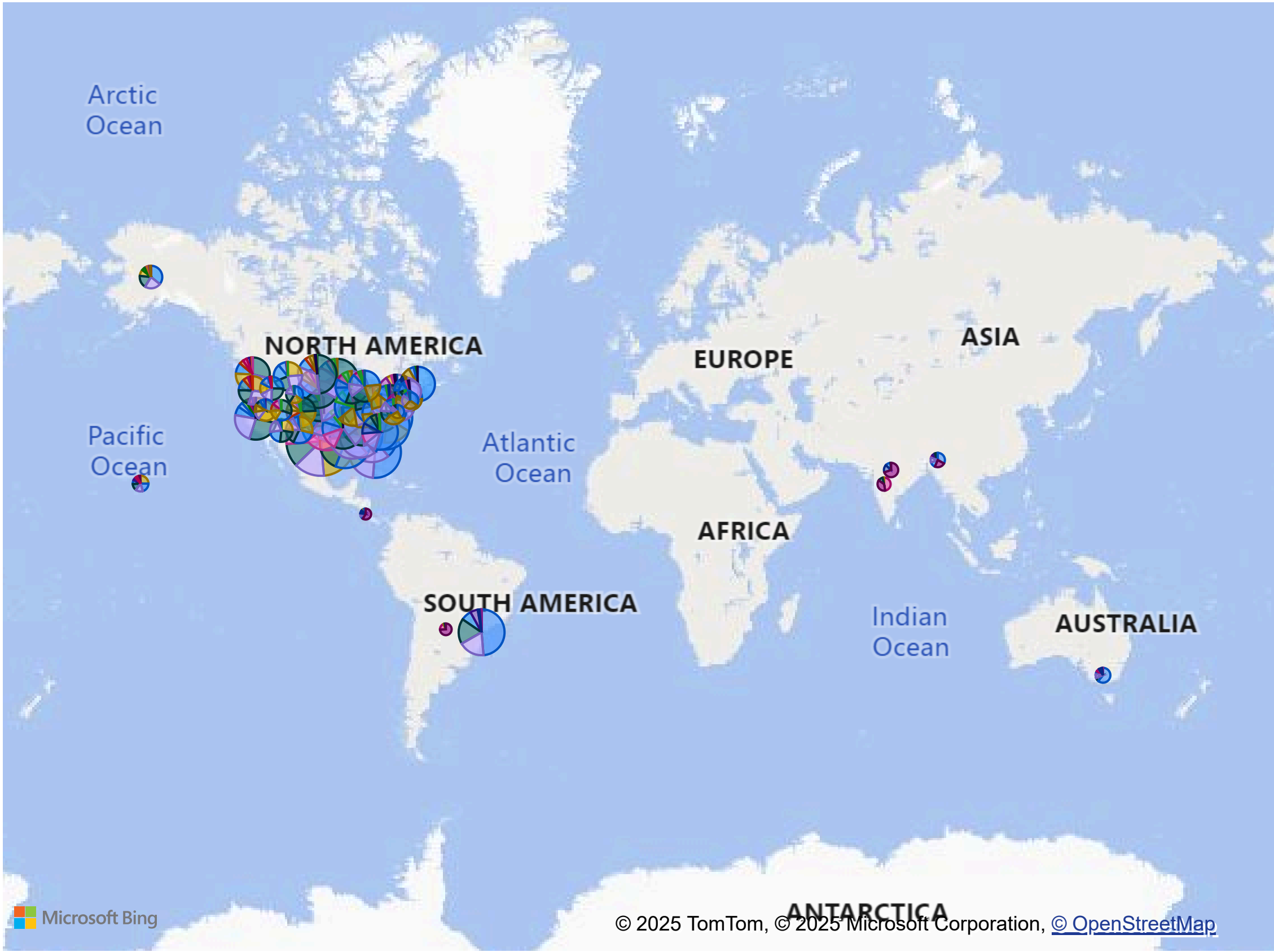
All

state

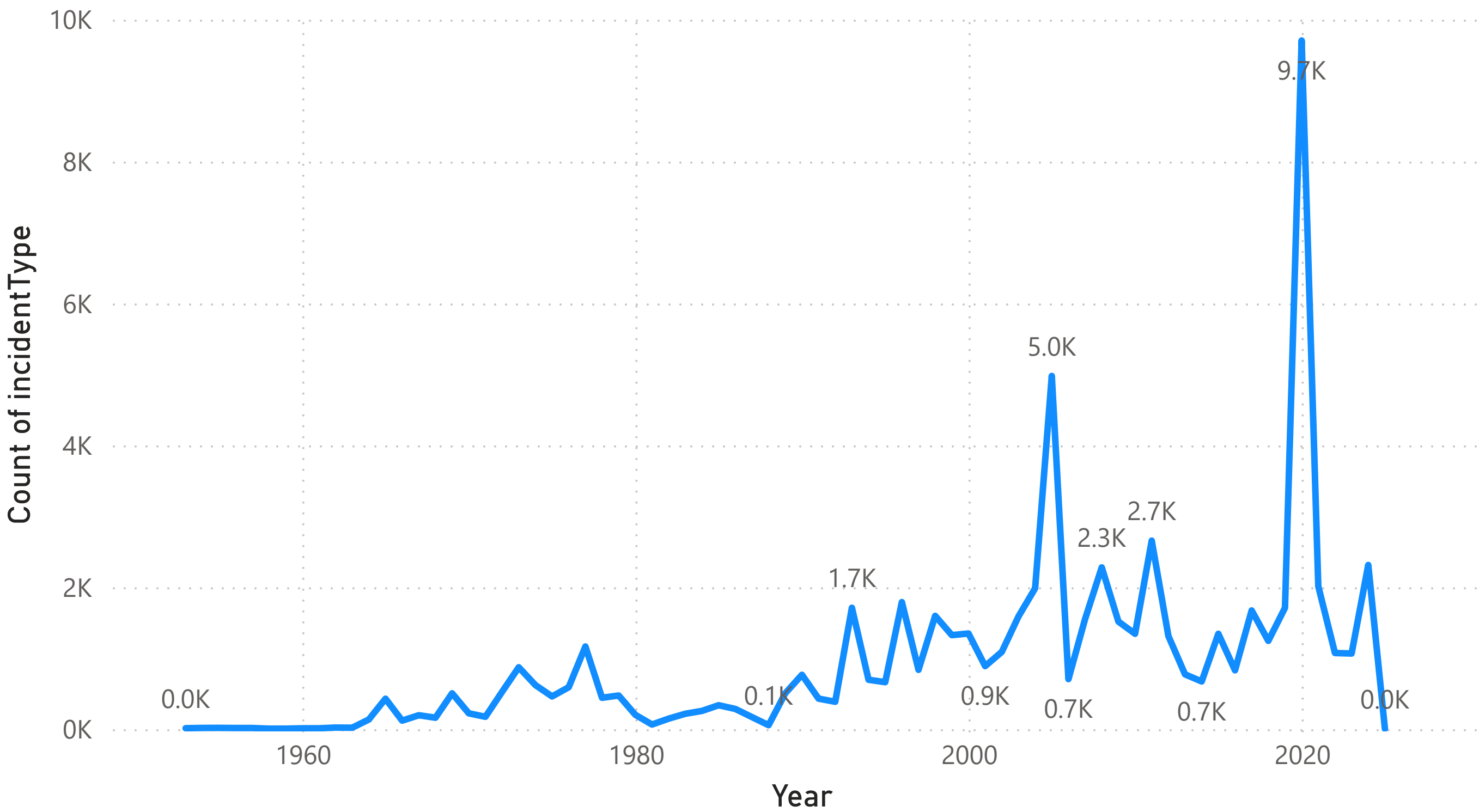
All

Count of incidentType, Latest incidentBeginDate and Latest incidentEndDate by state and incidentType

incidentType Biological Chemical Coastal St... Dam/Lev... Drought Earthqu...



Count of incidentType by Year



Government / News Agencies:

state

All

incidentType

All

incidentBeginDate

3/22/2008

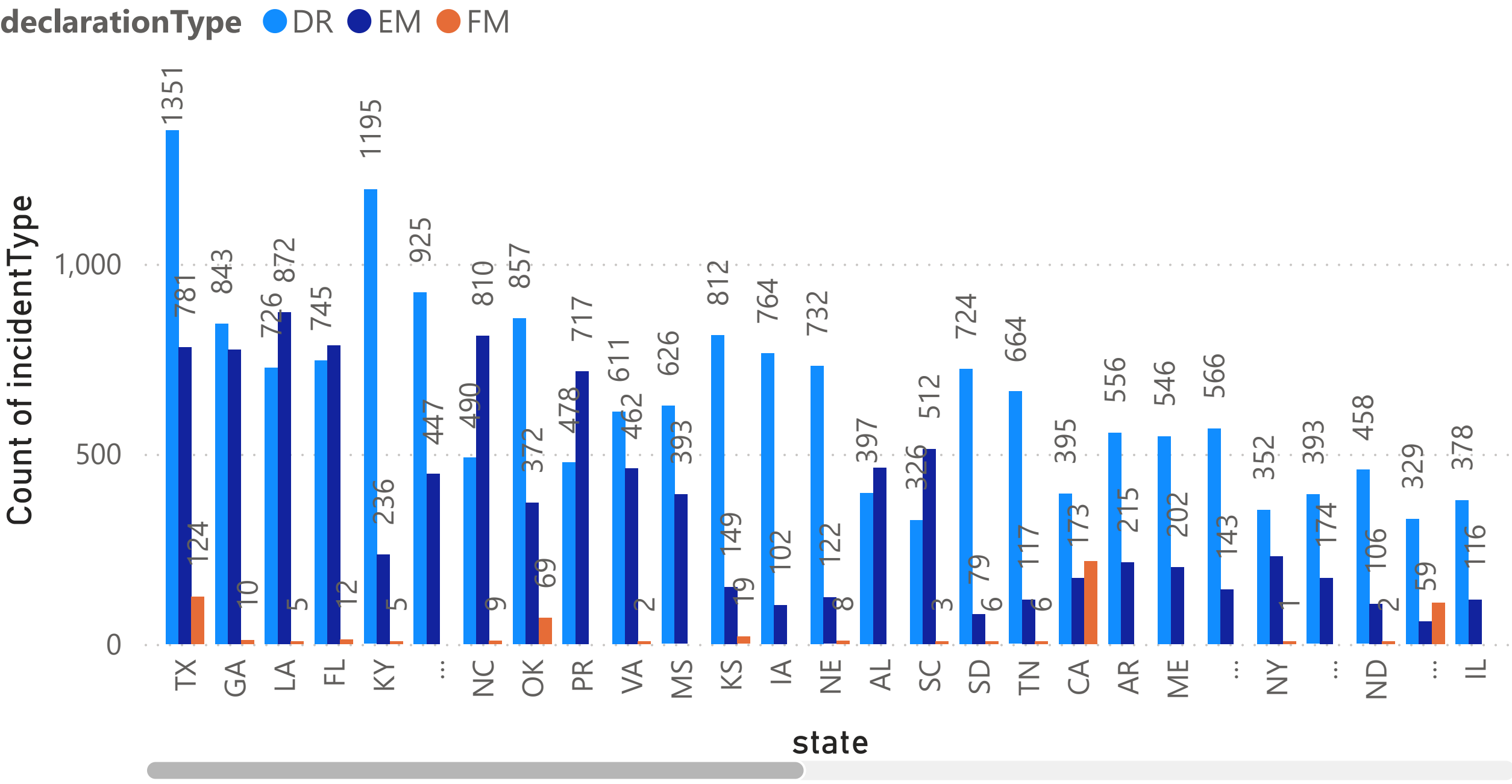
1/7/2025

incidentEndDate

5/2/1953

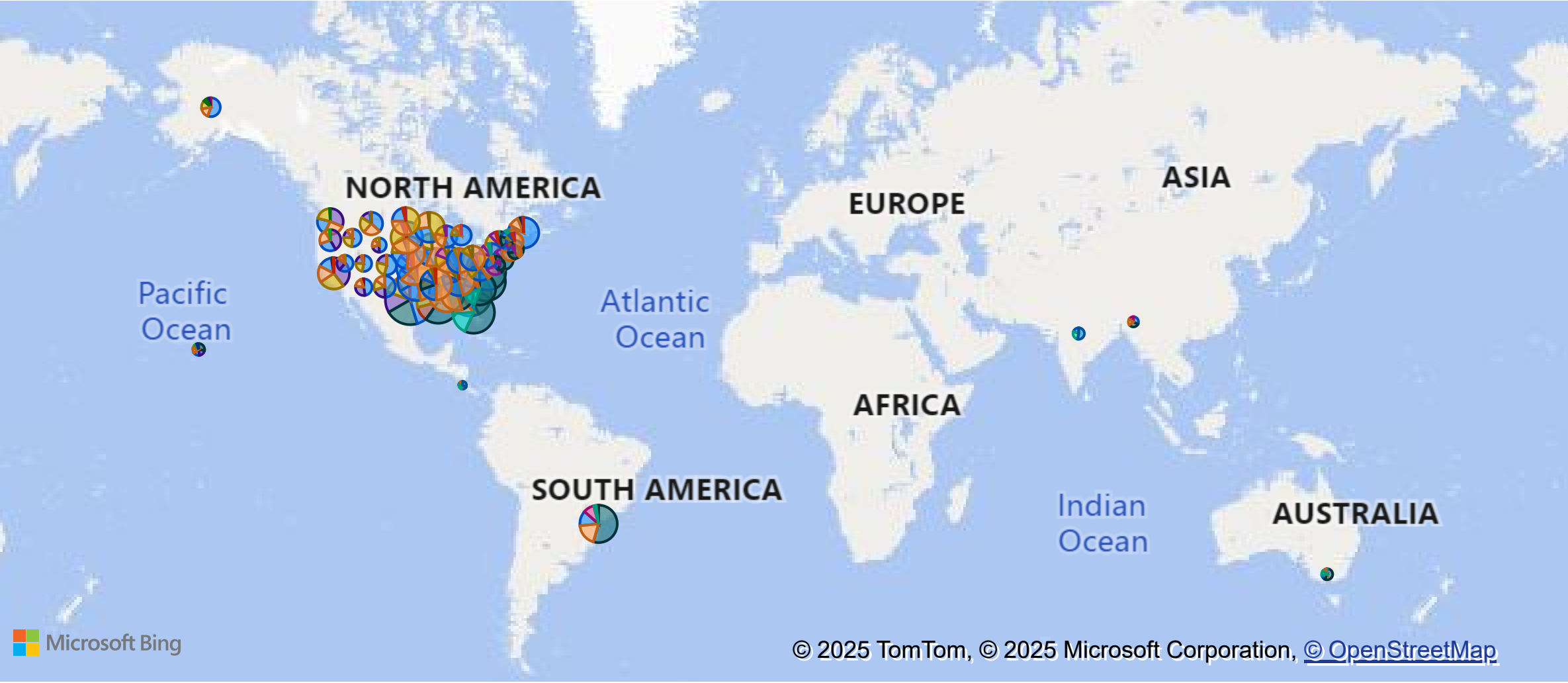
12/18/2024

Count of incidentType by state and declarationType



Count of incidentType, Latest incidentBeginDate, Latest incidentEndDate, Last femaDeclarationString and First declarationType by state and incidentType

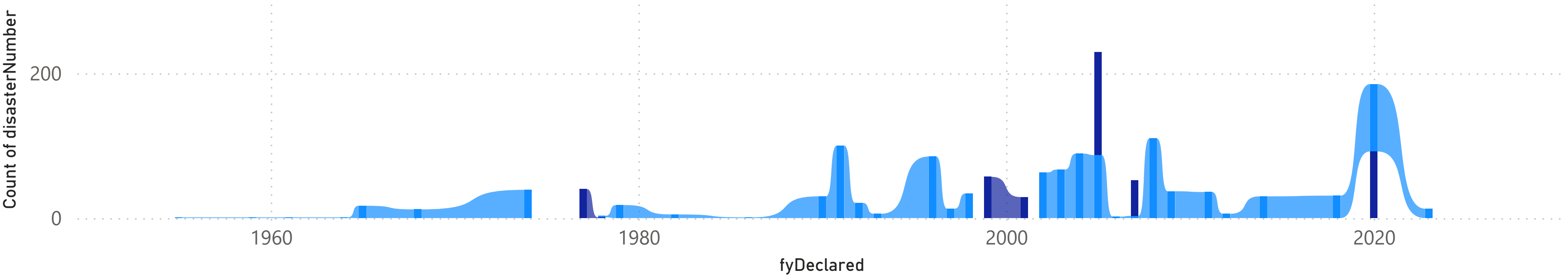
incidentType Biological Chemical Coastal St... Dam/Lev... Earthquake Fire Flood



declarationTitle	Year	Quarter	Month	Day
EATON FIRE	2025	Qtr 1	January	8
HURST FIRE	2025	Qtr 1	January	8
PALISADES FIRE	2025	Qtr 1	January	7
SEVERE STORM AND FLOODING	2025	Qtr 1	January	1
SEVERE STORM AND FLOODING	2025	Qtr 1	January	10
SEVERE STORM AND FLOODING	2025	Qtr 1	January	15
SEVERE STORMS AND FLOODING	2025	Qtr 1	January	10
SEVERE STORMS, TORNADOES, STRAIGHT-LINE WINDS, AND FLOODING	2025	Qtr 1	January	1
WILDFIRES	2025	Qtr 1	January	1
WILDFIRES AND STRAIGHT-LINE WINDS	2025	Qtr 1	January	8
57 FIRE	2024	Qtr 2	April	6
AIRPORT FIRE	2024	Qtr 3	September	11
ALEXANDER MOUNTAIN FIRE	2024	Qtr 3	July	31

Count of disasterNumber by fyDeclared and declarationType

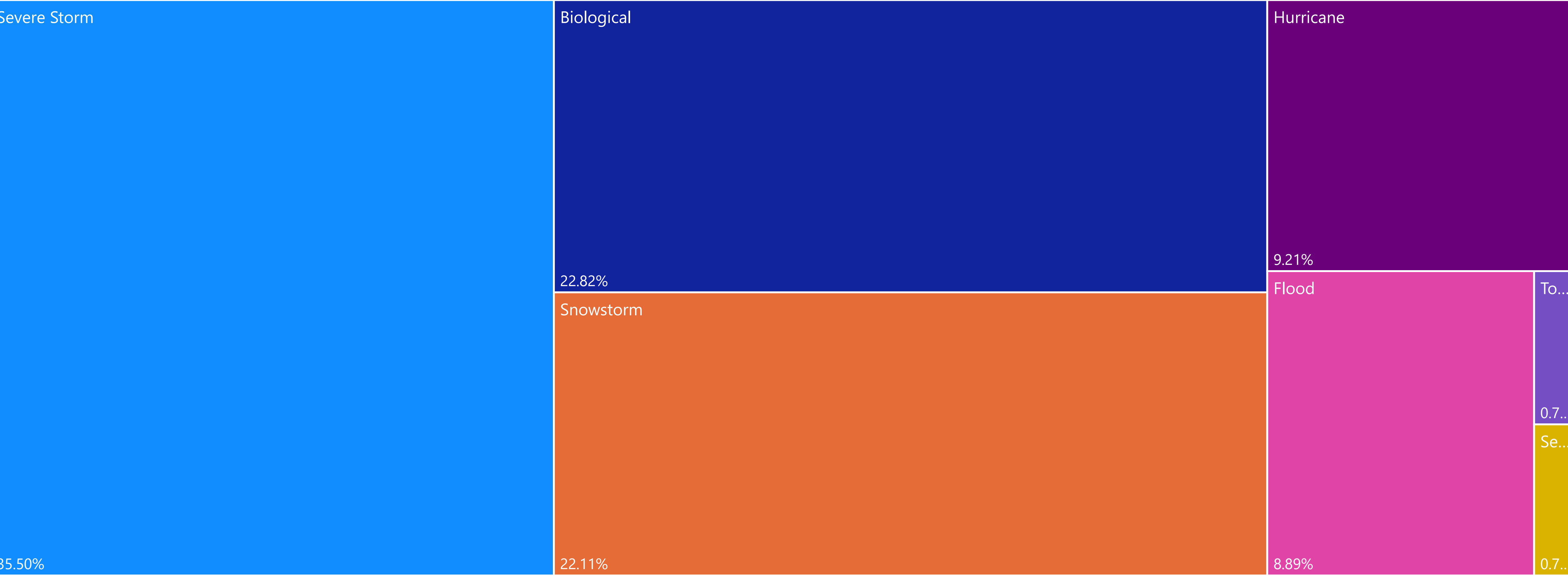
declarationType DR EM



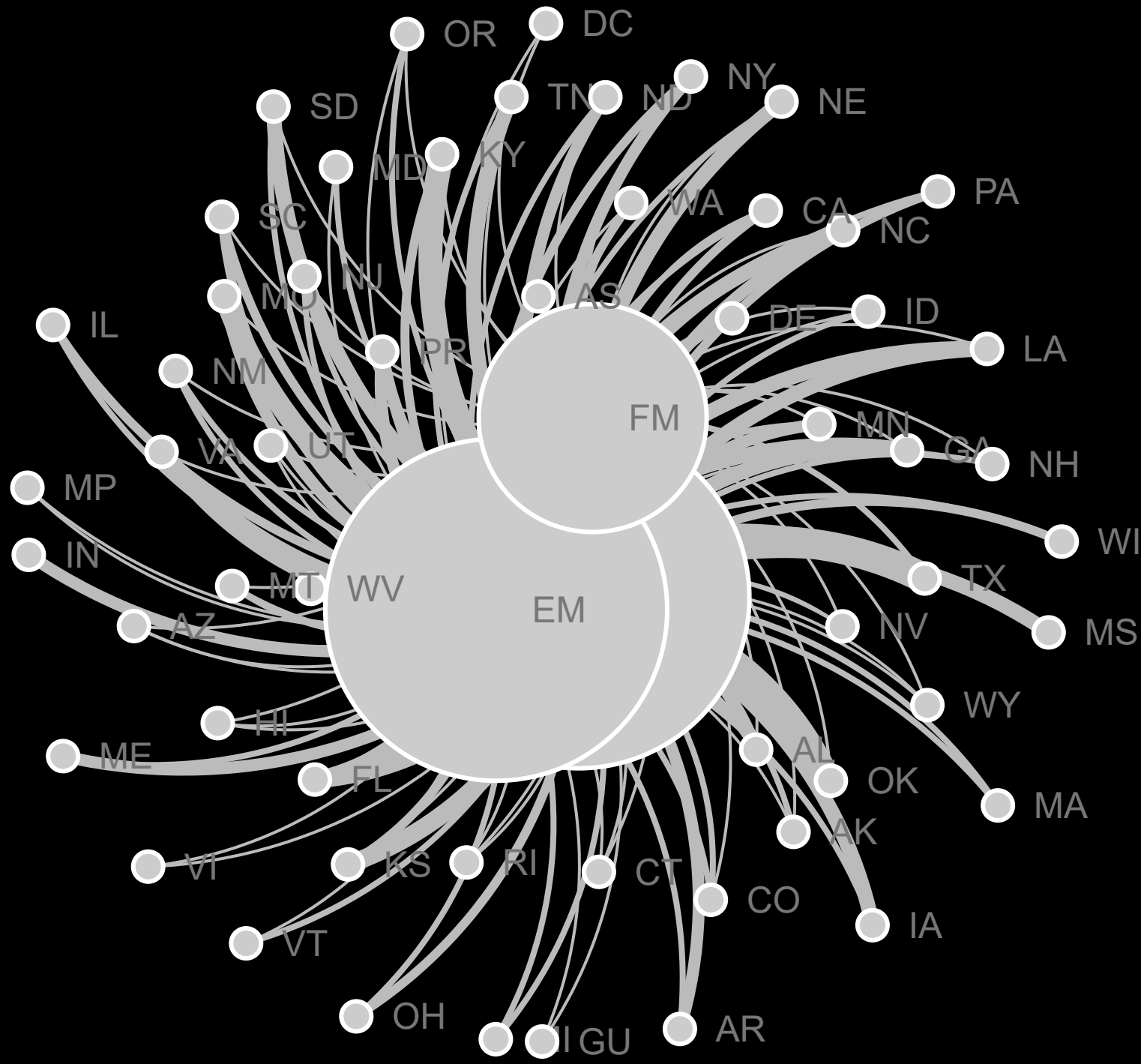
state

IN

Count of disasterNumber by incidentType



Count of incidentId by declarationType and state



fyDeclared

2000

2025

Count of incidentId

by state and incidentType

