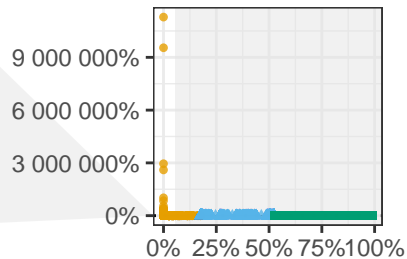
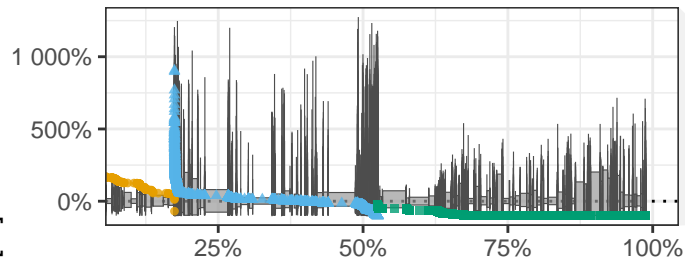


deviation from sample mean [%]

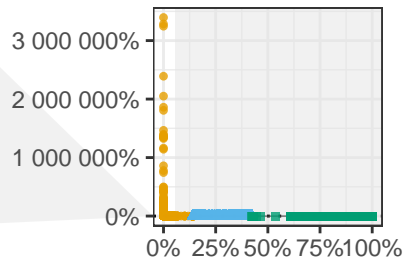
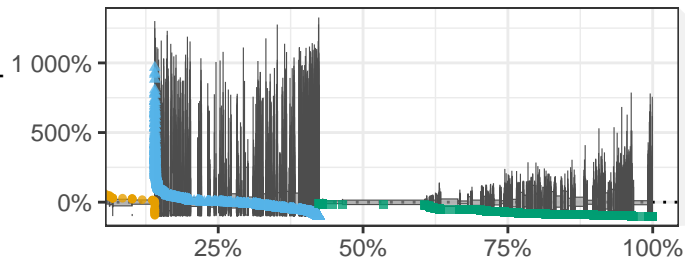
CH4



type

- above
- within
- below

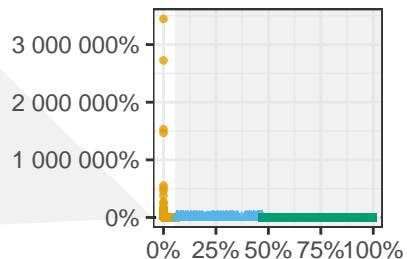
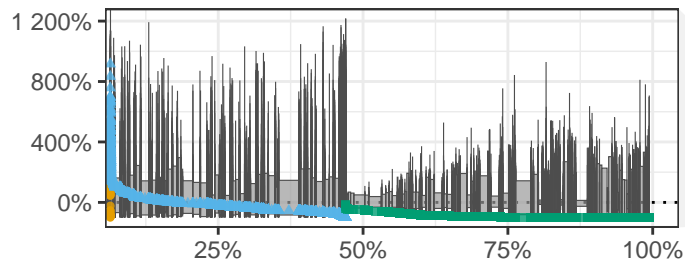
CO2



type

- above
- within
- below

N2O



type

- above
- within
- below

cumulative share of total emissions [%]