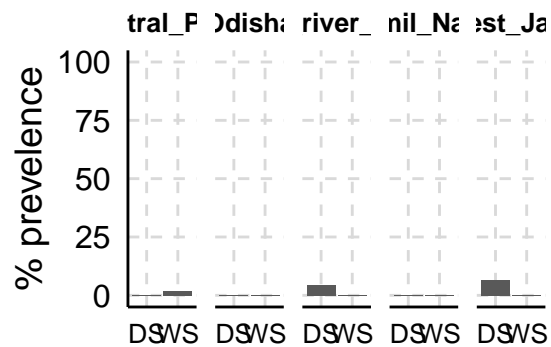
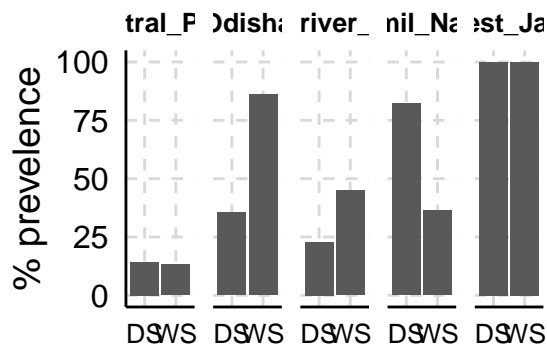
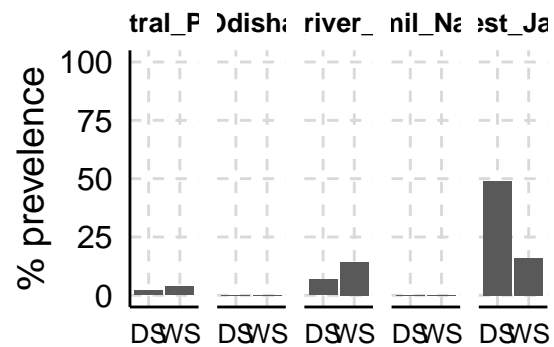
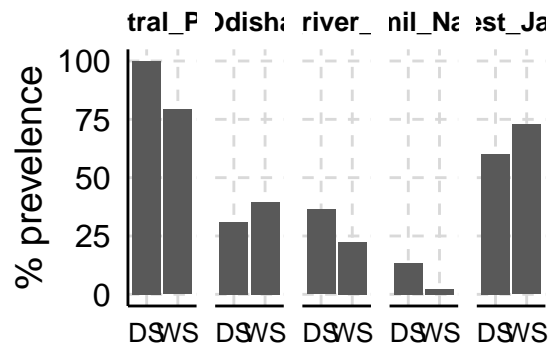
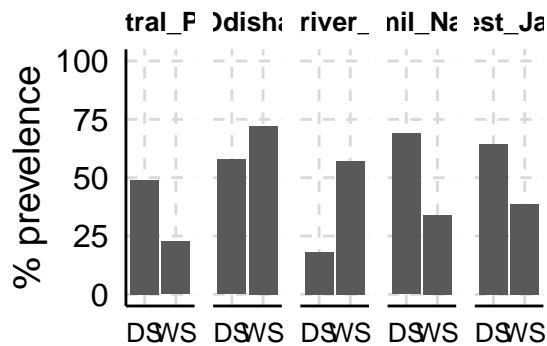
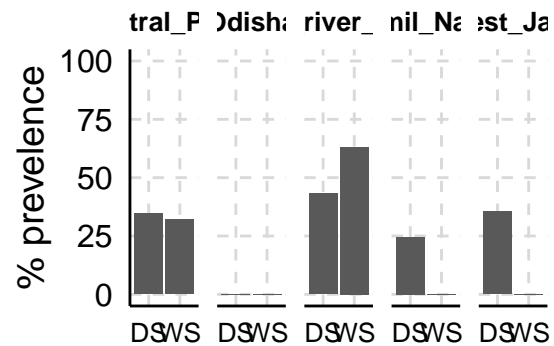
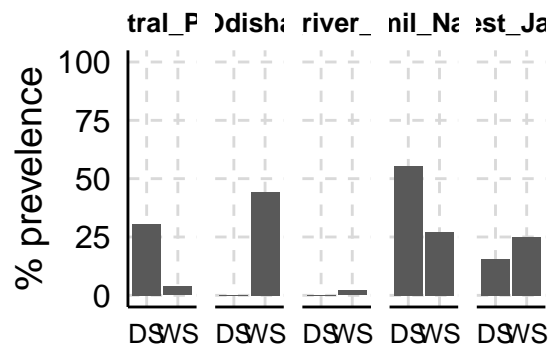
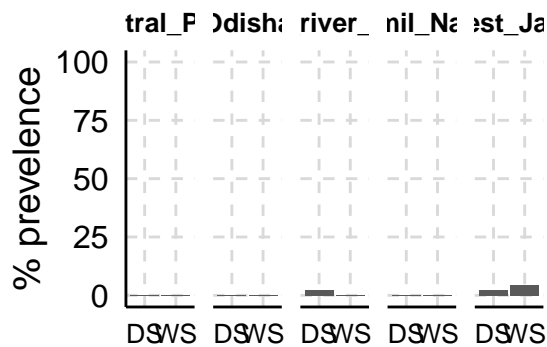
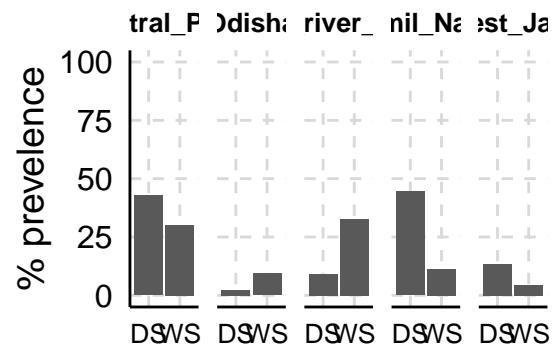
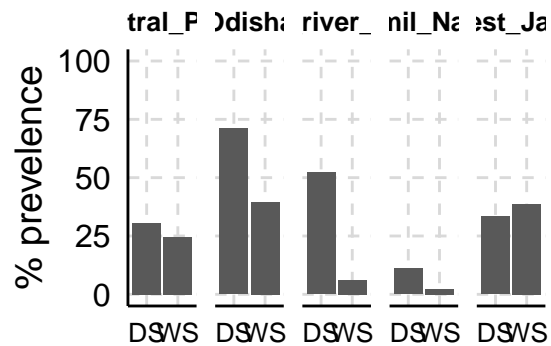
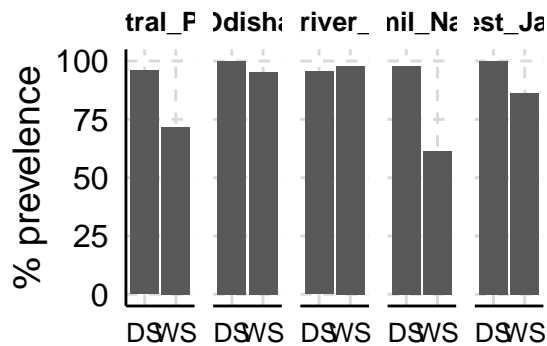
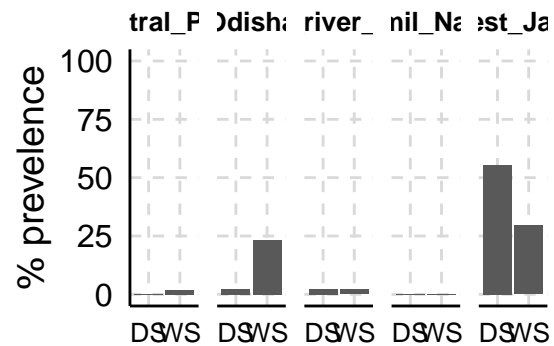
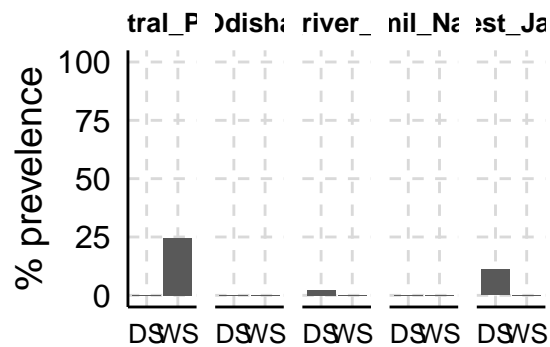
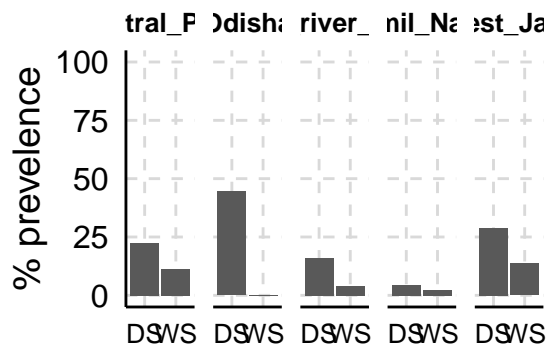
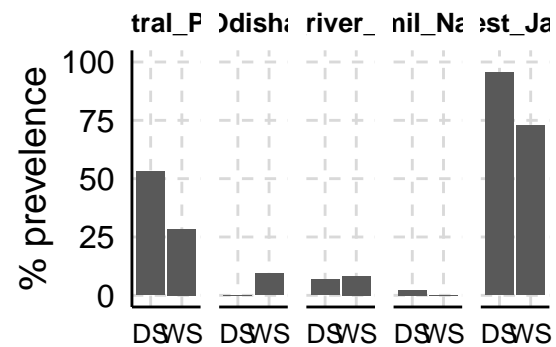
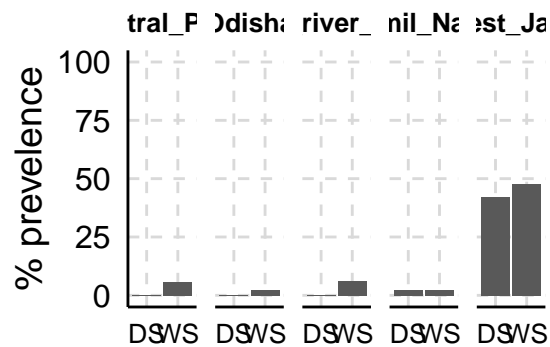
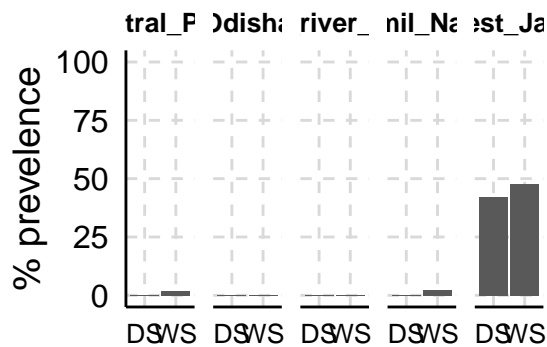
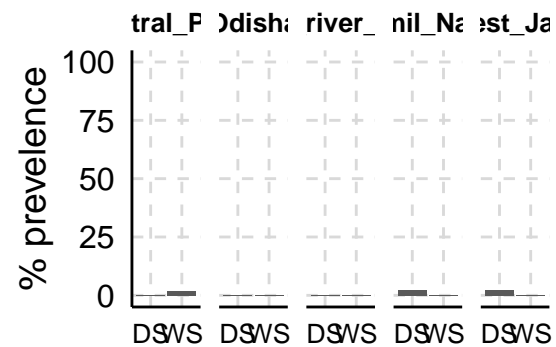
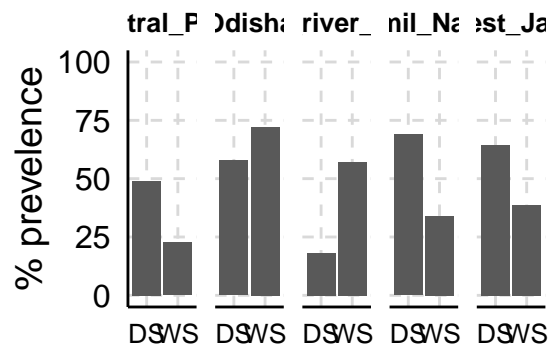
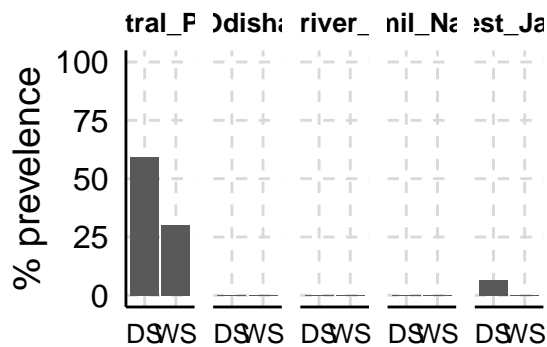
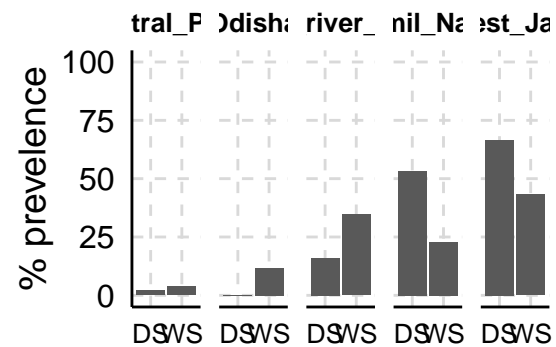
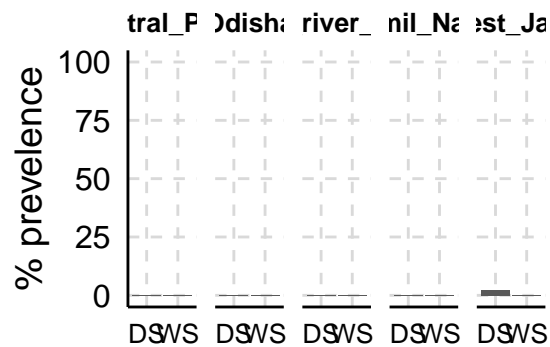
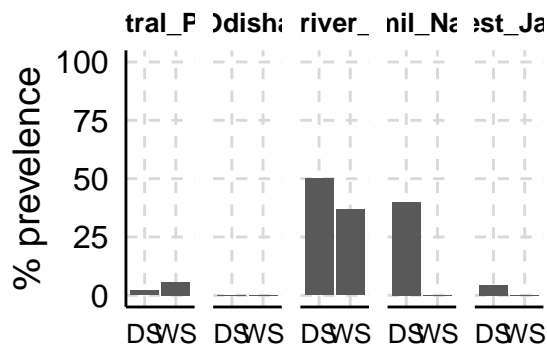
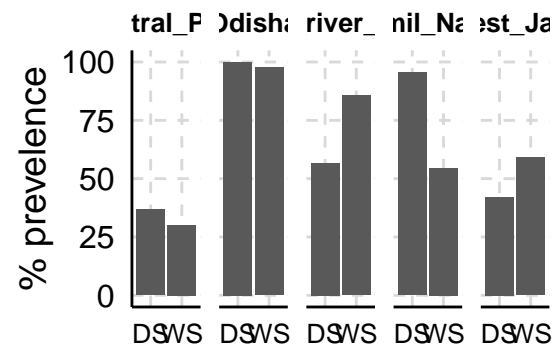
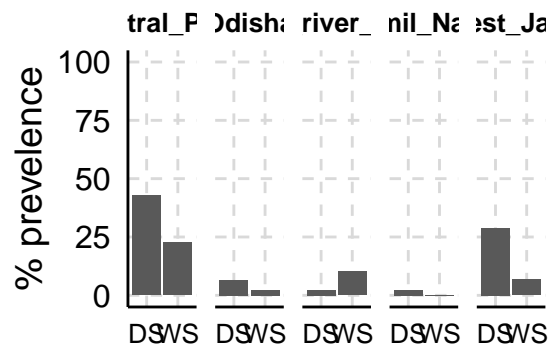


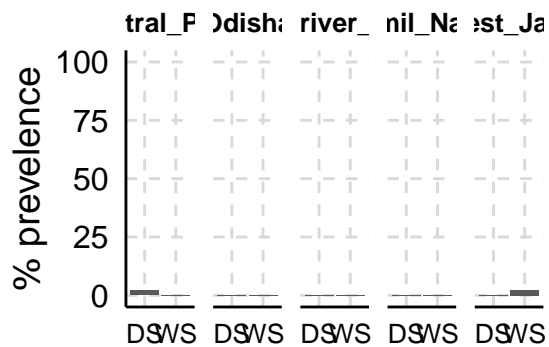
**BB****BLB****BLS****BS****DH****DP****FS****GS****HB****LB****LF****LM**

**LS****NB****NBS****PM****RB****RGS****RH****RS****RT****RTG****RTH****SHB**

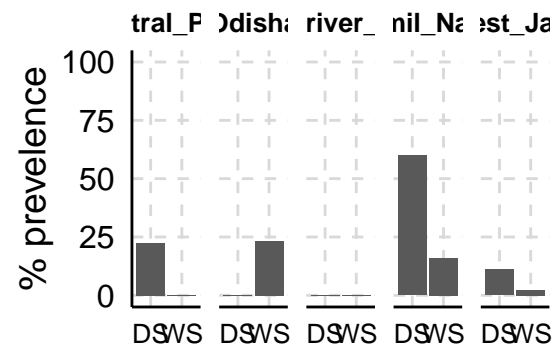
SHR



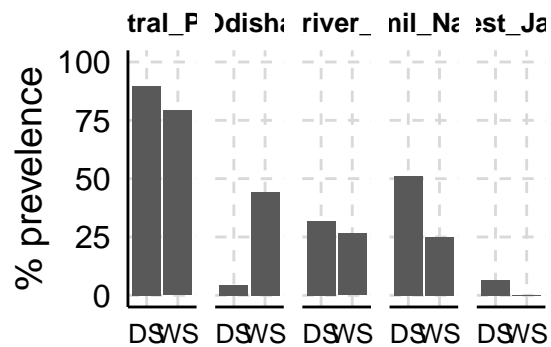
SR



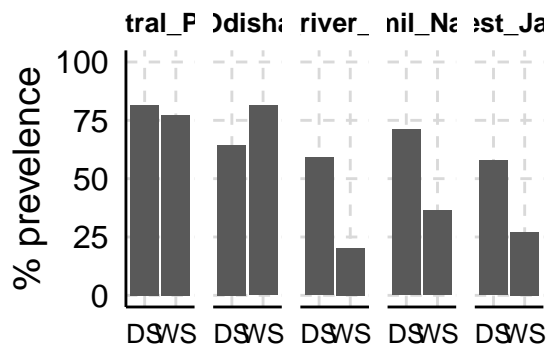
SS



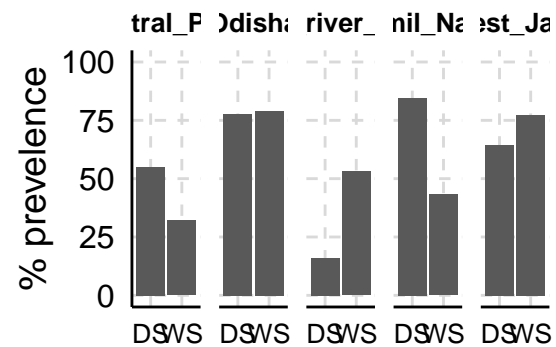
WA



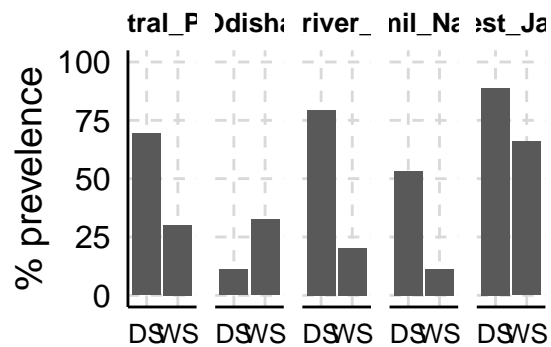
WB



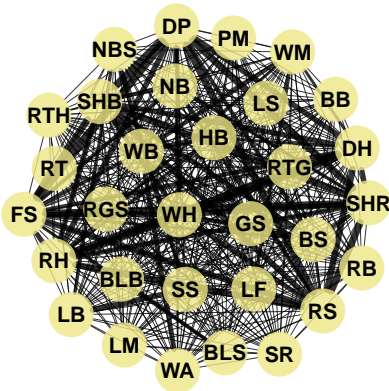
WH



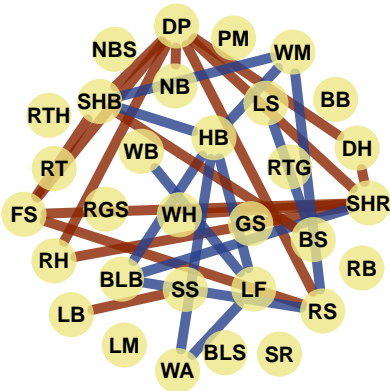
WM



Dry season network



Differential network of survey data in Central\_I



Wet season network

