

















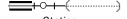
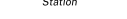


NSW Base Map Legend 2022




Roads

	Bridge
	Tunnel
	Road
	Motorway
	Primary Road
	Arterial Road
	Sub Arterial Road
	Distributor Road
	Local Road
	Dedicated Bus Way
	Track-Vehicular
	Cattle Grid, Gate
	Path
	Urban Service Lane
	Access Way
	Roads Under Construction
	Race Track








Railway

	Rail Operational, Railway
	Tunnel
	Rail Closed or Disused, Dismantled






Aircraft Facilities

	Airport
	Runway
	Landing Ground







Administrative Boundaries

	Suburb
	State Border
	Property
	Lot
	Crown Parks
	State Forest
	NPWS Reserve






Emergency Features

	Ambulance
	General Hospital
	Fire Station - Bush, Urban
	Police Station
	SES Facility





Cultural Features

	Info Centre
	Caravan Park, Camping Ground
	Mine, Monument
	Picnic Area, Lookout
	Golf Course, Historic Site
	Beacon, Tower











Relief Features

	Cave, Pinnacle, Mountains, Spot height
	Cliff Top, Cliff Area
	Excavation Face
	Levee
	Contour Lines - Minor, Intermediate, Major

Population Centres

	City, Town, Village, Locality
	Homestead, Dwelling, Building
	Urban Area
	Large Building

Hydrographic Features

	Regulator, Spring
	Bores, Stock Dam
	Dry Swamp, Wet Swamp
	Creek, Water body
	Lock
	Barrier
	Stream, Land Subject to Inundation
	Rapids
	Waterfall
	Dam Wall

Offshore and Coastal Features

