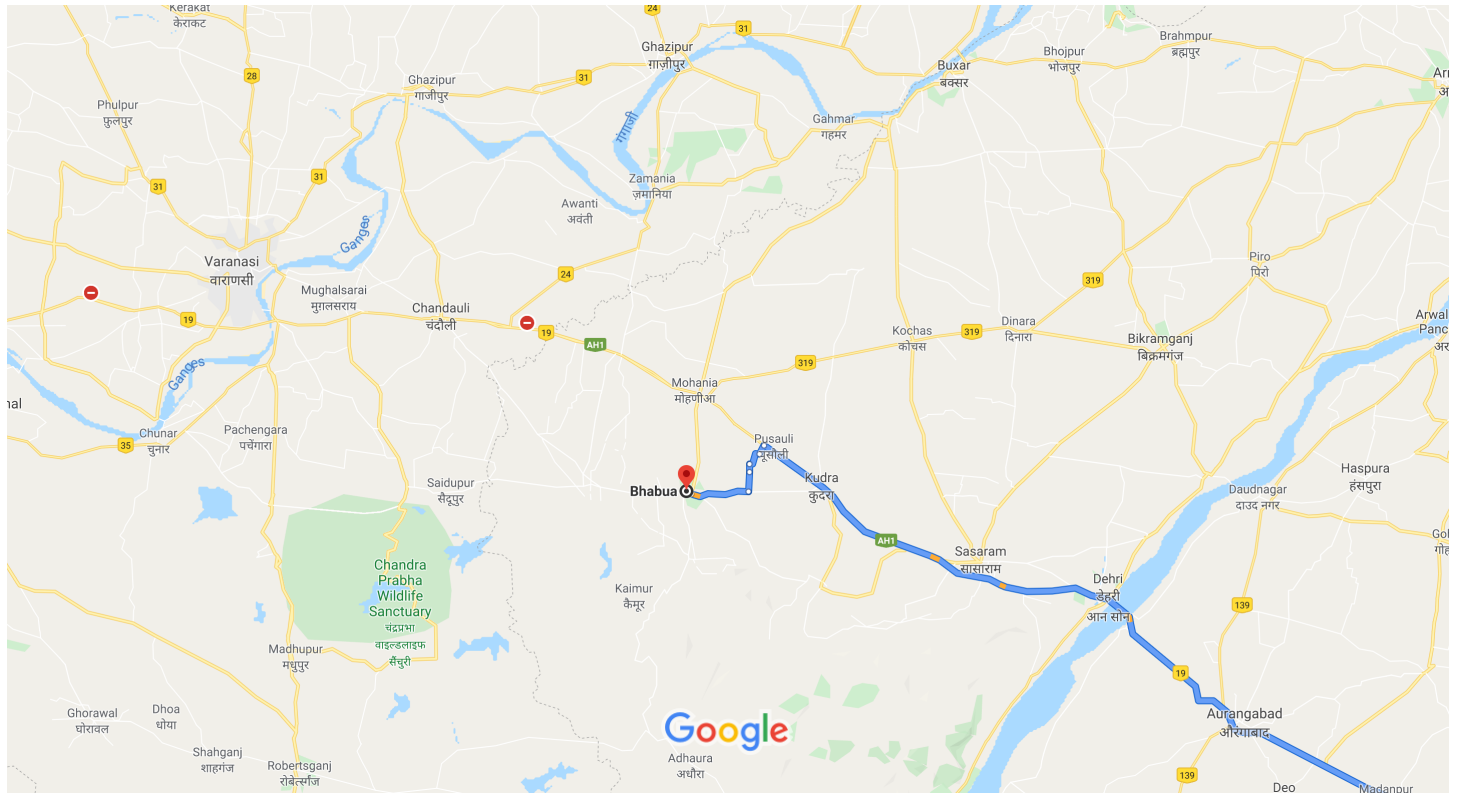




Bhagalpur, Bihar to Bhabua, Bihar 821101

Drive 438 km, 10 h 32 min



Map data ©2020 10 km



## Bhagalpur

Bihar


Take RBSS Sahay Rd, Bhagalpur Bypass under construction and Bhagalpur Bypass Rd to NH33/NH333B in Basantpur

28 min (16.4 km)

- ↑ 1. Head northeast  
67 m
- ↩ 2. Turn left toward GN Mukherjee Rd  
110 m
- ↩ 3. Turn left onto GN Mukherjee Rd  
94 m
- ↩ 4. Turn left at Taste And Treat Restaurant onto RBSS Sahay Rd  
Pass by Paras Lic Service (on the right)  
900 m
- ↩ 5. Turn left at Sitla Sthan Chowk onto Bhagalpur Alternative Bypass Rd/Bhagalpur - Goradih Rd/Bhagalpur-Jamsi Rd/RBSS Sahay Rd/Tilkamanjhi - Barari Rd  
Pass by Balajee Sweets (on the right)  
2.8 km
- ↪ 6. Turn right at Hotel Prince (A Family Resturant)  
Pass by Ayush Hotel matan and chicken center (on the right)  
2.1 km

- 
 7. Continue onto Bhagalpur Bypass under construction  
 Pass by House of Ranjan family (on the left in 1.1 km)  




---

 2.1 km
- 
 8. Continue onto Bhagalpur Bypass Rd  




---

 8.2 km




### Follow NH33 to Balgudar

- 
- 2 h 28 min (96.3 km)
- 
 9. Turn left at Zero Mile Dogacchi onto NH33/NH333B  
 Pass by शिव शक्ति जय माँ गंगा लाइन होटल बसंतपुर दोगच्छी (on the right)  


---

 18.0 km
  - 
 10. At the roundabout, take the 3rd exit and stay on NH33/NH333B  
 Pass by New Deluxe family restaurant (on the right)  



---

 32.9 km
  - 
 11. Turn left onto NH33  
 Toll road  
 Pass by Networkig (on the left in 9.9 km)  




---

 45.3 km


### Take SH 18, Shekhpura - Shahpur Rd and Bihar - Mokama Rd to NH20 in Ghorahi

- 
- 1 h 45 min (70.9 km)
- 
 12. Turn left  




---

 2.1 km
  - 
 13. Turn left onto Lakhisarai Bypass Rd  
 Pass by Hotel Himalaya : Best Place To Stay (on the left in 450 m)  




---

 4.2 km
  - 
 14. Turn left  




---

 350 m
  - 
 15. Turn right at लक्ष्मण वाघमारे onto Nawada-Sikandara-Lakhisarai Rd  
 Pass by Rahul General Store (on the right in 2.5 km)  




---

 5.4 km
  - 
 16. Turn right at SBI,Ramgarh chowk onto SH 18  
 Pass by NATRAJ DURGA POOJA SAMITI DURDIH (on the right)  


---

 21.6 km
  - 
 17. Continue straight past शेखपुरा पुलिस चौकी कॉलेज मोड़ onto Sheikhpura - Kusmaha Rd  
 Pass by BIO-KEM Pathology (on the right in 850 m)  


---

 1.1 km
  - 
 18. Slight left onto Sheikhpura - Kusmaha Rd/Shekhpura - Shahpur Rd  
 Pass by the petrol pump (on the left)  


---

 19.4 km

- ↑ 19. At Shahpur Chowk Bus Stop, continue onto Bihar - Mokama Rd

ⓘ Pass by Gopal General Store (on the left)

16.8 km

Follow Bihar - Mokama Rd/Islampur - Rajgir - Parwatipur Rd and NH120 to Atari-Jethian-Tapovan-Banganga Rd/Banganga - Jethian Rd/Banganga - Jethian - Tapovan Rd in Rajgir

26 min (17.2 km)

- 20. Turn right onto NH20

ⓘ Pass by Ram Chandrapur More/Rajgir More (on the left)

180 m

- ↶ 21. Turn left at अनुष्का मिष्ठान भंडार onto Bihar - Mokama Rd/Islampur - Rajgir - Parwatipur Rd

ⓘ Pass by Jan Aushadhi Store (on the right in 8.3 km)

10.9 km

- ↑ 22. Continue straight past Lucky Sringar General And Bag Store

ⓘ Pass by the medical store (on the left)

1.2 km

- ↷ 23. Slight left onto NH120

ⓘ Pass by Amit hotel (on the left)

4.9 km

Follow Atari-Jethian-Tapovan-Banganga Rd and Bhindus - Chamandih Rd to Bhindas

56 min (41.7 km)

- 24. Turn right at Banganga Bus Stop onto Atari-Jethian-Tapovan-Banganga Rd/Banganga - Jethian Rd/Banganga - Jethian - Tapovan Rd

ⓘ Continue to follow Atari-Jethian-Tapovan-Banganga Rd

ⓘ Pass by Ajay Hotel banganga nawada (on the right)

12.1 km

- 25. Turn right onto Atari - Jethian Rd/Atari-Jethian-Tapovan-Banganga Rd/Jumuanwan-Jethein Rd

ⓘ Continue to follow Atari - Jethian Rd/Atari-Jethian-Tapovan-Banganga Rd

ⓘ Pass by Dr jitendra klinik (on the right in 3.2 km)

8.3 km

- ↶ 26. Turn left at Ayr turning bus stop onto Bhindus - Chamandih Rd

ⓘ Pass by School Dhusri (on the right in 9.9 km)

21.4 km


Drive from NH120 and NH22 to Paharpur

44 min (18.4 km)



- 27. Sharp right at NH120

ⓘ Pass by Sharda Santatary Emporium (on the left)



1.7 km

-  28. Turn right toward NH120  




---

 16 m
-  29. Turn left onto NH120  
 Pass by RAJ MEDICO (on the left in 2.6 km)  




---

 3.6 km
-  30. Slight left  
 Pass by M. S AUTOMOBILES (on the left in 550 m)  


---

 600 m
-  31. Slight left onto NH120  
 Pass by the medical store (on the left in 3.3 km)  



---

 3.9 km
-  32. At the roundabout, take the 1st exit onto NH22  
 Pass by Surhari More (on the right in 2.5 km)  




---

 8.5 km


### Follow Gaya - Sherghati Rd/Sherghati - Cherki - Gaya Rd to NH19 in Sherghati

- 
- 51 min (29.1 km)
-  33. Turn right  




---

 110 m
  -  34. Turn left  
 Pass by SBI (on the left in 400 m)  




---

 400 m
  -  35. Slight right at ICICI Bank ATM  




---

 750 m
  -  36. Continue onto AT Gate Rd  
 Pass by Dr.Rajeev Nayan (on the right)  




---

 170 m
  -  37. Turn left at Ram Army & General Store onto Gaya - Sherghati Rd/Sherghati - Cherki - Gaya Rd  
 Pass by Riya health care center (on the left)  



---

 26.8 km
  -  38. Turn left at Vijay Kirana Store  
 Pass by Gaytri Kirana Store (on the left)  



---

 200 m
  -  39. Turn right toward Gaya - Sherghati Rd/Sherghati - Cherki - Gaya Rd  
 Pass by Referral Hospital (on the left)  




---

 120 m
  -  40. Turn left at the petrol pump onto Gaya - Sherghati Rd/Sherghati - Cherki - Gaya Rd  


---

 77 m
  -  41. Turn right at Jai Maa auto to stay on Gaya - Sherghati Rd/Sherghati - Cherki - Gaya Rd  


---

 98 m
  -  42. Turn left at Shree Rajasthan Hotel  
 Pass by J K Memorial Hospital (on the right)  


---

 290 m

43. Merge with NH19

Toll road

Pass by the medical store (on the left in 8.7 km)

2 h 44 min (131 km)
- Take Kudra - Bhabhua Rd to Chakbandi Rd in Bhabua

37 min (17.3 km)
44. Turn left

1.4 km

45. Turn right

2.6 km

46. Turn left

1.2 km

47. Slight right

2.8 km

48. Turn right onto Kudra - Bhabhua Rd

Pass by Sikra More Bus Stop (on the left in 6.3 km)

8.2 km

49. At the roundabout, continue straight onto Bhabhua - Chainpur - Chand - Dharuali Rd

Pass by Ujjwal Enterprises (on the right)

550 m

50. Make a U-turn at RamKrishna Medical Store

29 m

51. Turn left at Dr Kaushal Kishor Hospital

Pass by Shahnwaz Auto Centre (on the right)

350 m

52. Turn right at Hindimetyari onto Chakbandi Rd

Pass by Shreya shringar v general store and gift palace (on the left)

86 m
- Bhabua

Bihar 821101
- These directions are for planning purposes only. You may find that construction projects, traffic, weather, or other events may cause conditions to differ from the map results, and you should plan your route accordingly. You must obey all signs or notices regarding your route.
- Live traffic

Fast

Slow
- https://www.google.com/maps/dir/Bhagalpur,+Bihar/Bhabua,+Bihar+821101/@25.157377,83.6631301,9.98z/am=t/data=!4m18!4m17!1m5!1m1!1s0x39f049f79... 5/5