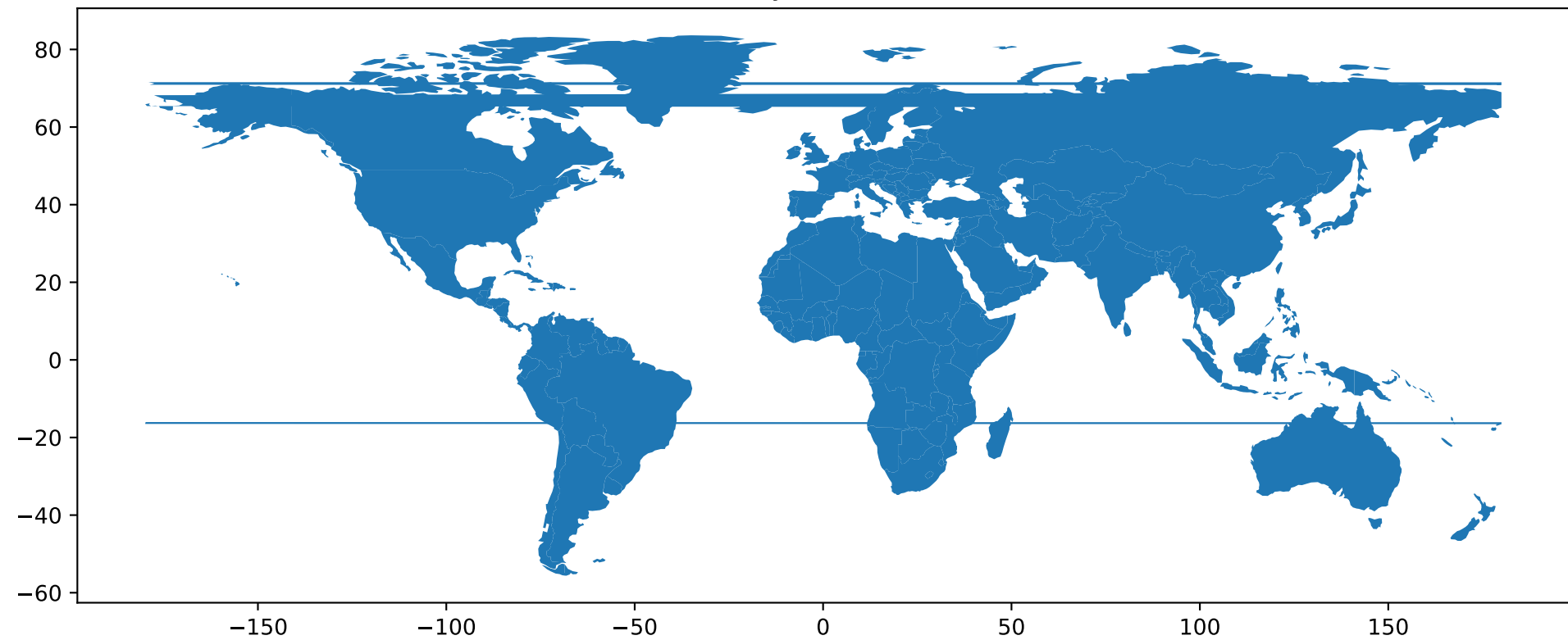
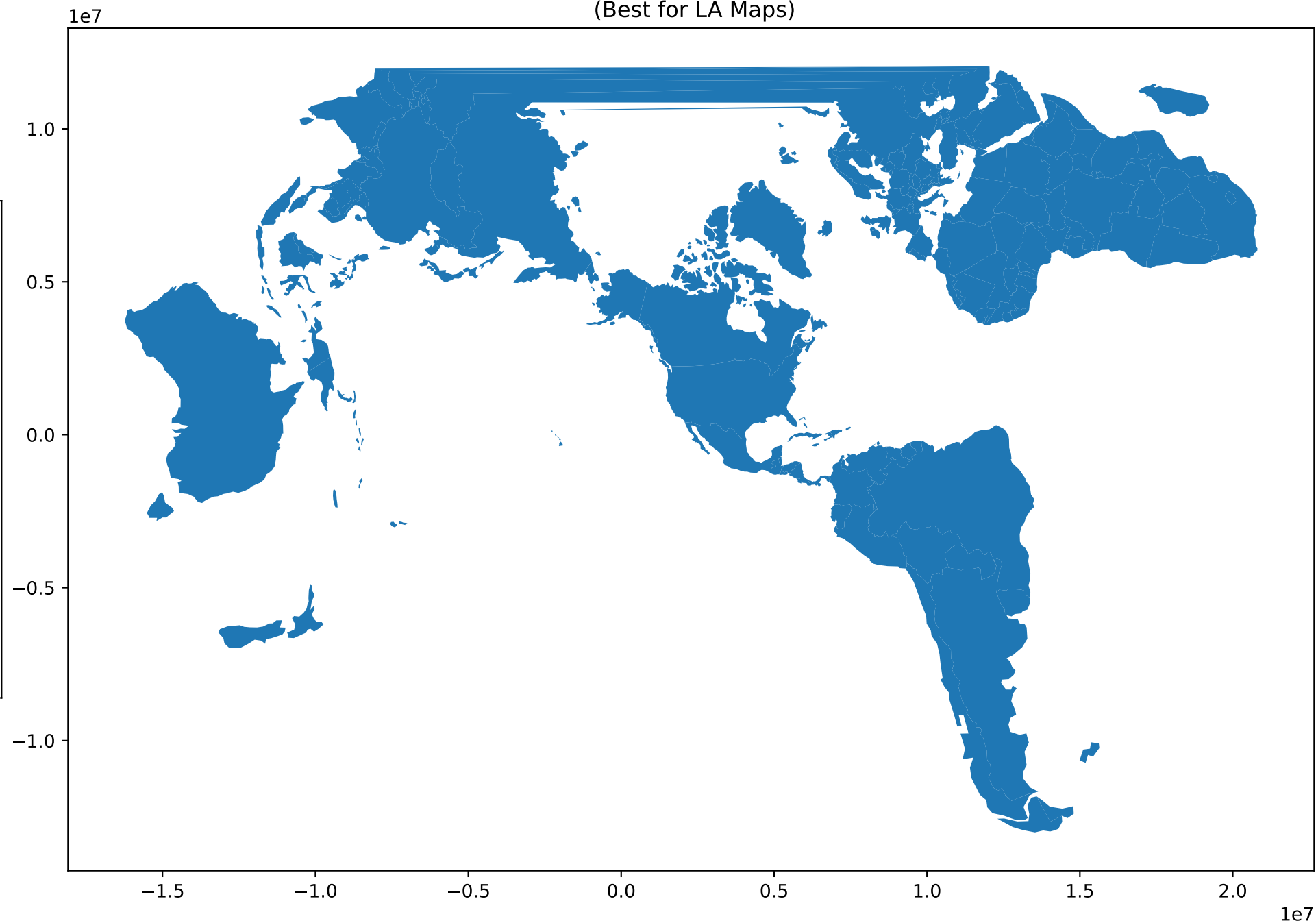


Comparing Different Projection Systems

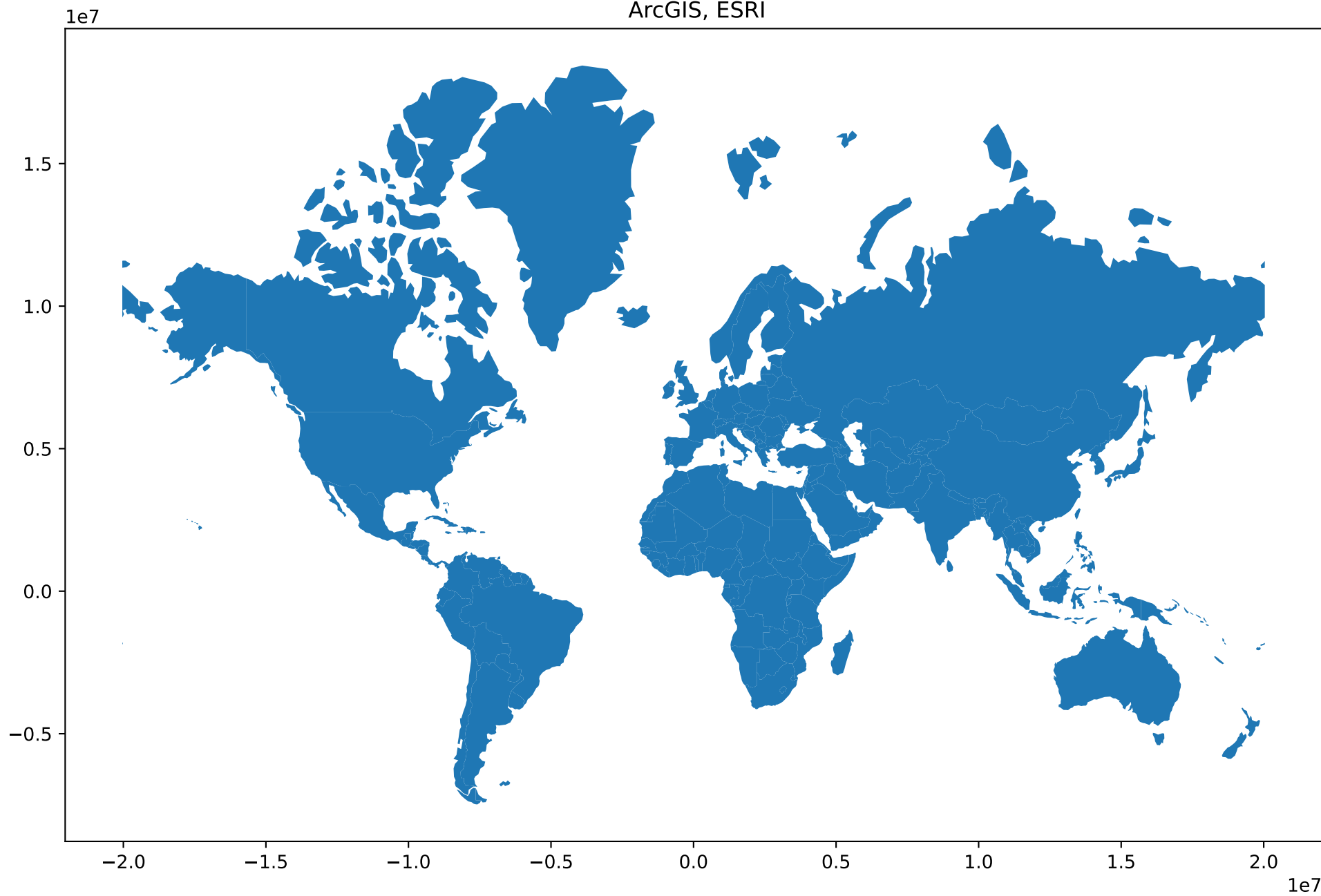
4326 : WGS 84 -- WGS84  
World Geodetic System 1984, used in GPS



6423 : NAD83(2011) / California zone 5  
(Best for LA Maps)



3857 : WGS 84 / Pseudo-Mercator  
Spherical Mercator, Google Maps,  
OpenStreetMap, Bing,  
ArcGIS, ESRI



3395 : WGS 84 / World Mercator

