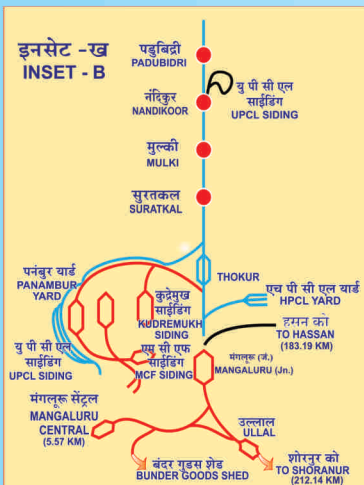
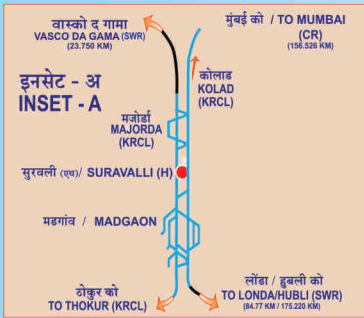


कोंकण रेलवे का मानचित्र KONKAN RAILWAY System Map

31 मार्च 2018 तक संशोधित किया गया है। / Corrected upto 31st March 2018



LEGEND

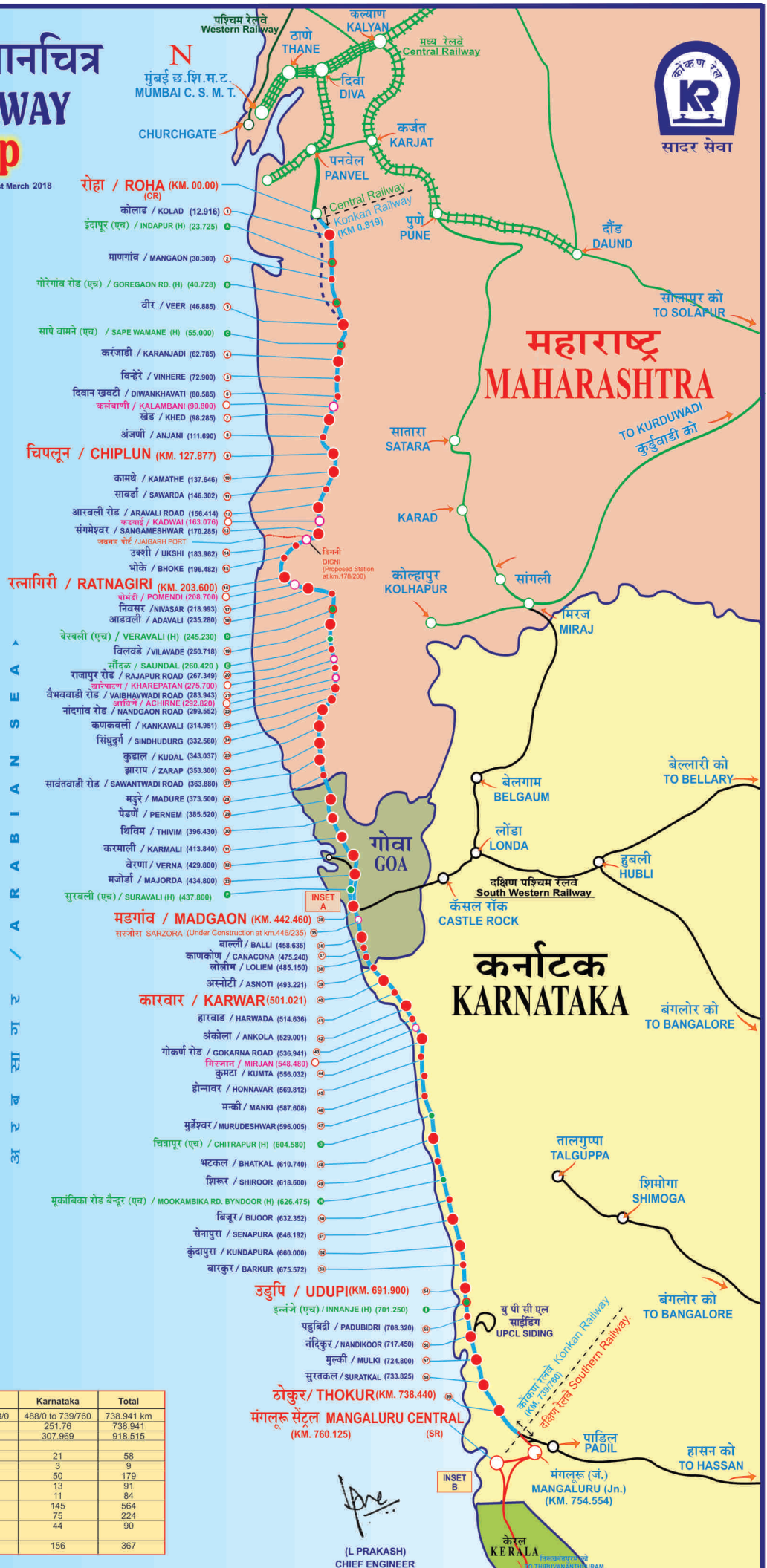
- कोंकण रेलवे इकहरी बडी लाइन
KONKAN RAILWAY SINGLE LINE (B.G.)
- रोहा-वीर / Roha-Veer
Proposed Doubling line in progress
- पश्चिम रेलवे / Western Railway
- मध्य रेलवे / Central Railway
- दक्षिण पश्चिम रेलवे / South Western Railway
- दक्षिण रेलवे / Southern Railway
- दो लाइन स्टेशन / TWO LINE STATION
- दो लाइन से अधिक स्टेशन / MORE THAN TWO LINE STATION
- हॉल्ट (एच) स्टेशन / HALT (H) STATIONS
- Pro Conversion of existing Halt to Xing Stn
- Pro New Xing Station
- नई सर्वेक्षण का पूरा नक्शा

SALIENT FEATURES

Sr.	Description	Unit	Maharashtra	Goa	Karnataka	Total
1.	Jurisdiction		0/819 to 382/0	382/0 to 488/0	488/0 to 739/760	738.941 km
2.	Route km	km	381.181	106	251.76	738.941
3.	Track km	km	439.9	170.646	307.969	918.515
4.	No. of Stations					
a)	Crossing	No.	28	9	21	58
b)	Halt	No.	5	1	3	9
5.	IMP/Major Bridge	No.	93	36	50	179
6.	Tunnels	No.	68	10	13	91
7.	Cuttings	No.	63	10	11	84
8.	Manned Level Crossing	No.	353	66	145	564
9.	ROB/RUB/FOB	No.	125	24	75	224
		No.	30	16	44	90
9.	ROB/RUB/FOB	No.	153	58	156	367

माप अनुसार नहीं / NOT TO SCALE

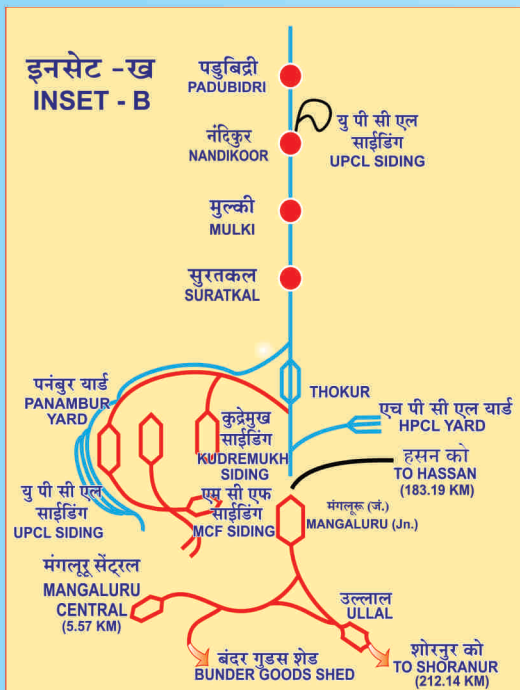
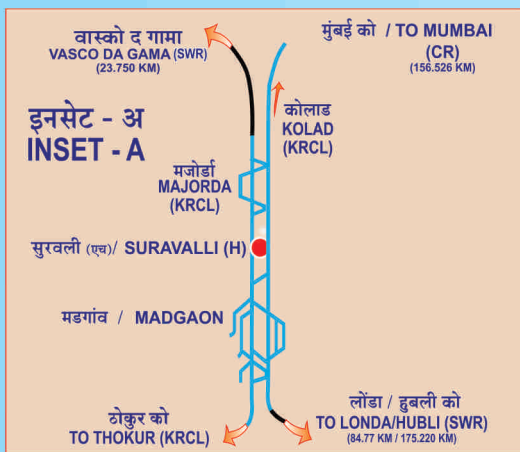
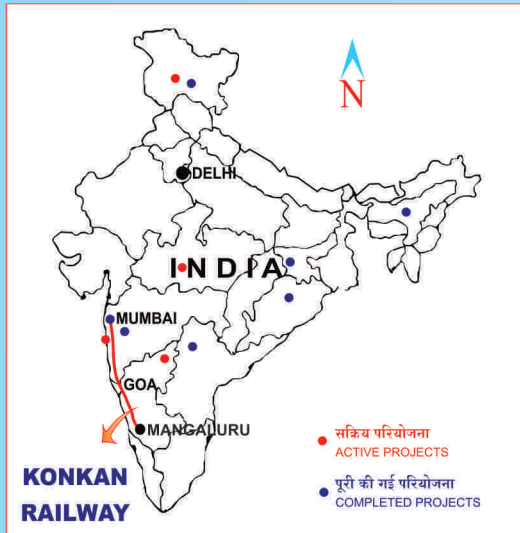
KR/CO/SM/03/2018



(L PRAKASH)
CHIEF ENGINEER

कोंकण रेलवे का मानचित्र KONKAN RAILWAY System Map

31 मार्च 2018 तक संशोधित किया गया है। / Corrected upto 31st March 2018



LEGEND

- कोंकण रेलवे इकहरी बडी लाइन
KONKAN RAILWAY SINGLE LINE (B.G.)
- रोहा-वीर / Roha-Veer
Proposed Doubling line in progress
- पश्चिम रेलवे / Western Railway
- मध्य रेलवे / Central Railway
- दक्षिण पश्चिम रेलवे / South Western Railway
- दक्षिण रेलवे / Southern Railway
- दो लाइन स्टेशन / TWO LINE STATION
- दो लाइन से अधिक स्टेशन / MORE THAN TWO LINE STATION
- हॉल्ट (एच) स्टेशन / HALT (H) STATIONS
- Pro Conversion of existing Halt to Xing Stn
- Pro New Xing Station
- नई लाइन का पूरा सर्वेक्षण
COMPLETED SURVEY OF NEW LINE SHOWN THUS

SALIENT FEATURES

Sr.	Description	Unit	Maharashtra	Goa	Karnataka	Total
1.	Jurisdiction		0/819 to 382/0	382/0 to 488/0	488/0 to 739/760	738.941 km
2.	Route km	km	381.181	106	251.76	738.941
3.	Track km	km	439.9	170.646	307.969	918.515
4.	No. of Stations					
a)	Crossing	No.	28	9	21	58
b)	Halt	No.	5	1	3	9
5.	IMP/Major Bridge	No.	93	36	50	179
6.	Tunnels	No.	68	10	13	91
		km	63	10	11	84
7.	Cuttings	No.	353	66	145	564
		km	125	24	75	224
8.	Manned Level Crossing	No.	30	16	44	90
9.	ROB/RUB/FOB	No.	153	58	156	367

माप अनुसार नहीं / NOT TO SCALE

KR/CO/SM/03/2018



(L PRAKASH)
CHIEF ENGINEER