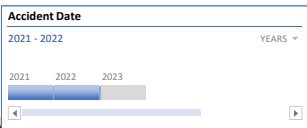


Sum of Number_of_Casualties
417883

417883

Row Labels	Sum of Number_of_Casualties
Fatal	7135
Serious	59312
Slight	351436
Grand Total	417883



Urban_or_Rural...
Rural
Urban

Fatel Casualties

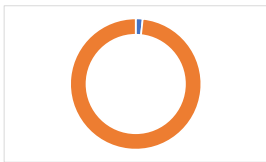
Fatel	7135	1.7%
Other	410748	98.3%

Serious Casualties

Serious	59312	14.2%
Other	358571	85.8%

Slight Casualties

Slight	351436	84.1%
Other	66447	15.9%



Row Labels	Sum of Number_of_Casualties	
Agricultural vehicle	1032	1032
Cars	333485	333485
Bus	12798	12798
Van	33472	33472
Bike	33672	33672
Others	3424	3424
Grand Total	417883	

Car Casualties

Car	333485	79.8%
Others	84398	20.2%





Primary KPI

Sum of Number_of_Casualties
417883

Primary KPI

Row Labels	Sum of Number_of_Casualties
Fatal	7135
Serious	59312
Slight	351436
Grand Total	417883

Secondary KPI

Row Labels	Sum of Number_of_Casualties
Agricultural vehicle	1032
Cars	333485
Bus	12798
Van	33472
Bike	33672
Others	3424
Grand Total	417883

Road Type

Row Labels	Sum of Number_of_Casualties
(blank)	1.9K
Slip road	4.7K
One way street	7.4K
Roundabout	26.8K
Dual carriageway	67.4K
Single carriageway	309.7K
Grand Total	417883

Monthly Trend

Year	2021
------	------

Row Labels	Sum of Number_of_Casualties
Jan	18173
Feb	14648
Mar	17815
Apr	17335
May	18852
Jun	18728
Jul	19682
Aug	18797
Sep	18456
Oct	20109
Nov	20975
Dec	18576
Grand Total	222146

Road Surface

Row Labels	Sum of Number_of_Casualties
Dry	279445
(blank)	396
Wet	115261
Snow/ice	22781
Grand Total	417883

Year	2022
------	------

Row Labels	Sum of Number_of_Casualties
Jan	13163
Feb	14804
Mar	16575
Apr	15767
May	16775
Jun	17230
Jul	17201
Aug	16796
Sep	17500
Oct	18287
Nov	18439
Dec	13200
Grand Total	195737

Urban/Rural

Row Labels	Sum of Number_of_Casualties
Rural	162.0K
Urban	255.9K
Grand Total	417883

Light Cond.

Row Labels	Sum of Number_of_Casualties
Daylight	305.0K
Dark	112.9K
Grand Total	417883

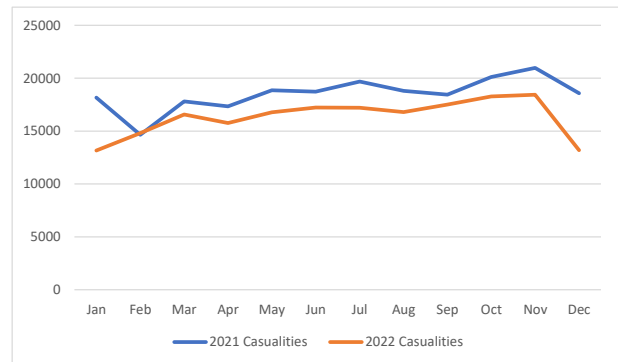
Year	2021
------	------

Row Labels	Sum of Number_of_Casualties
Jan	18173
Feb	14648
Mar	17815
Apr	17335
May	18852
Jun	18728
Jul	19682
Aug	18797
Sep	18456
Oct	20109
Nov	20975
Dec	18576
Grand Total	222146

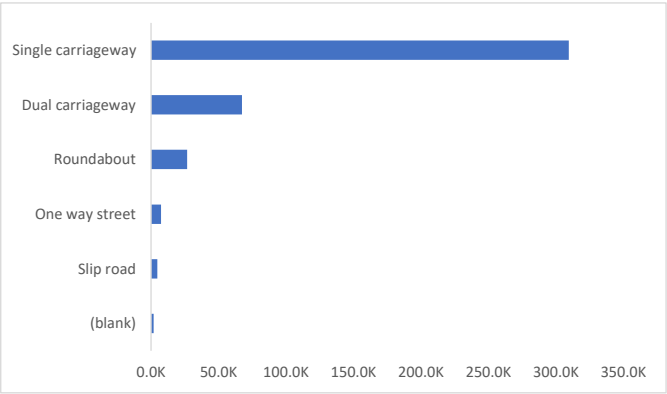
Year	2022
------	------

Row Labels	Sum of Number_of_Casualties
Jan	13163
Feb	14804
Mar	16575
Apr	15767
May	16775
Jun	17230
Jul	17201
Aug	16796
Sep	17500
Oct	18287
Nov	18439
Dec	13200
Grand Total	195737

Month	2021 Casualties	2022 Casualties
Jan	18173	13163
Feb	14648	14804
Mar	17815	16575
Apr	17335	15767
May	18852	16775
Jun	18728	17230
Jul	19682	17201
Aug	18797	16796
Sep	18456	17500
Oct	20109	18287
Nov	20975	18439
Dec	18576	13200

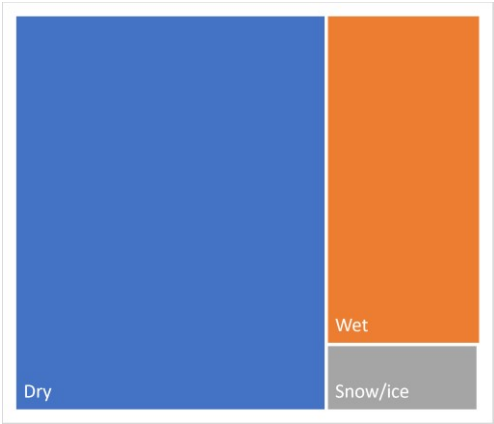


Row Labels	Sum of Number_of_Casualties
(blank)	1.9K
Slip road	4.7K
One way street	7.4K
Roundabout	26.8K
Dual carriageway	67.4K
Single carriageway	309.7K
Grand Total	417883

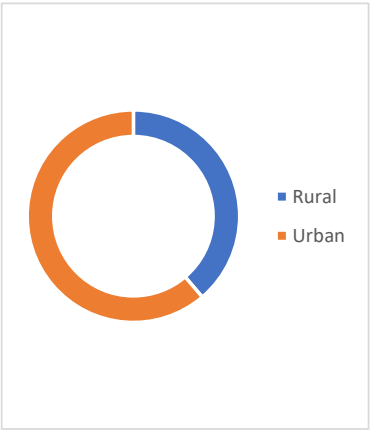


Row Labels	Sum of Number_of_Casualties
Dry	279445
(blank)	396
Wet	115261
Snow/ice	22781
Grand Total	417883

Road Surface	No. of Casualties
Dry	279445
(blank)	396
Wet	115261
Snow/ice	22781



Row Labels	Sum of Number_of_Casualties
Rural	162.0K
Urban	255.9K
Grand Total	417883



Row Labels	Sum of Number_of_Casualties
Daylight	305.0K
Dark	112.9K
Grand Total	417883

