

MOBILE COMPUTING
TSUNAMI PRONE AREAS MOCK-UP



Oleh

Tasha Syifa Aulia 1715061011

Kharisma Sukma Amin 1755061001

PROGRAM STUDI TEKNIK INFORMATIKA
JURUSAN TEKNIK ELEKTRO
FAKULTAS TEKNIK
UNIVERSITAS LAMPUNG

2020

Tsunami Prone Areas represent a mobile application that provided out information about a certain area which might get struck by The Tsunami. When a user first opening the mobile app, it will automatically show the current location of the individual. So, an internet connection and GPS access are basically needed. Here are the mock-ups:

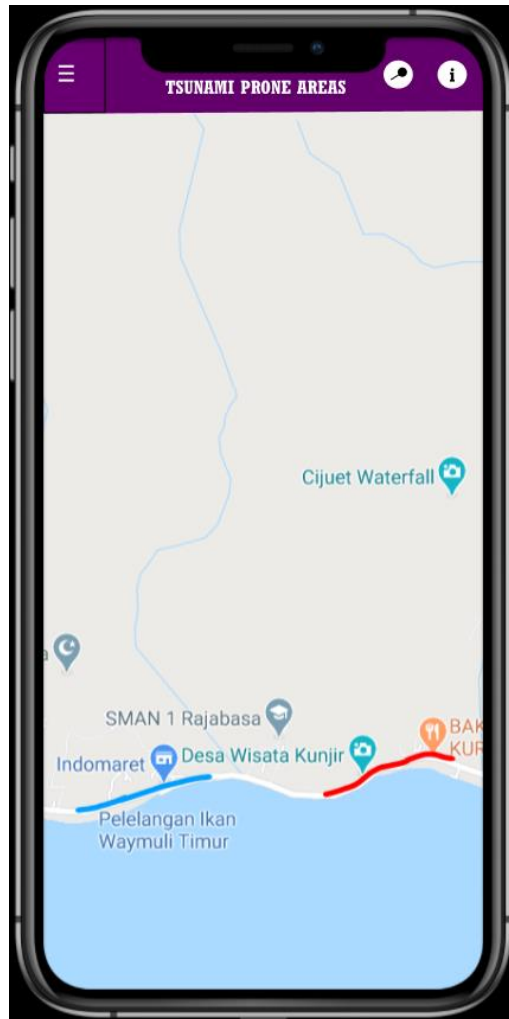


Image 1 Homepage

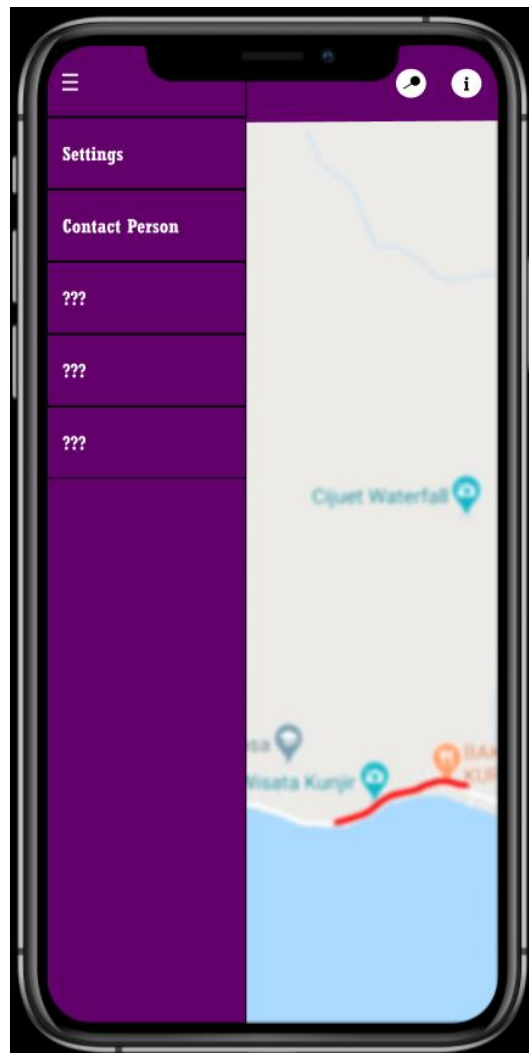


Image 2 Menu

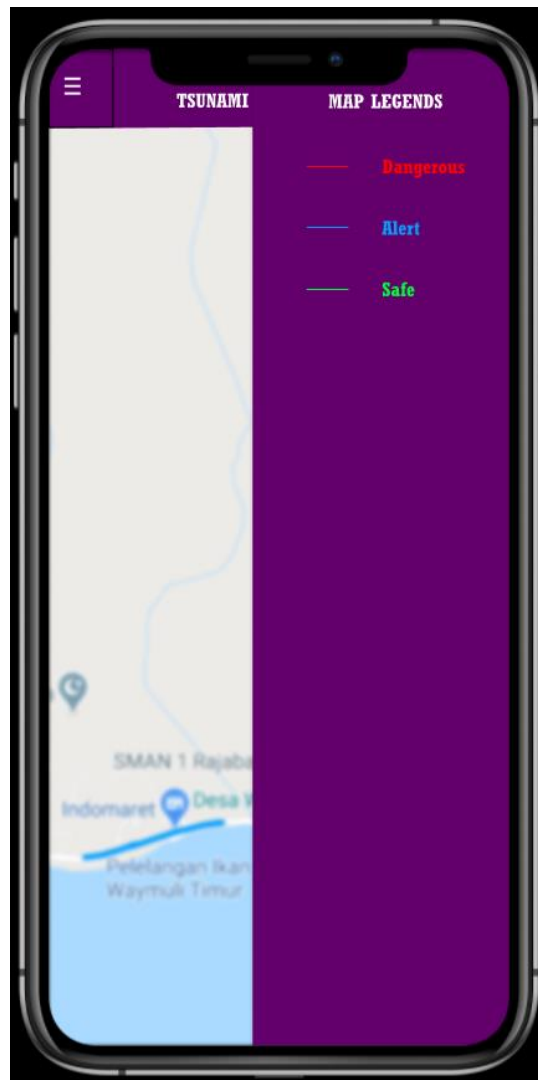


Image 3 Map Legends

Github link:

<https://github.com/tashasyifa31/mobcom>

Mock-up link:

<https://www.figma.com/file/y5XXjnCALFIwYm34IvTP3E/TSUNAMI-PRONE-AREAS?node-id=13%3A51>