

PETA JARINGAN ANGKUTAN UMUM BANJARNEGARA

PUBLIC TRANSPORTATION NETWORK MAP OF BANJARNEGARA

Transportasi Banjarnegara
Bagian dari  Transport for Indonesia

Rute Dalam Kota/Inner City Routes

A2 Terminal – Mrica	A15 Terminal – Sembawa
A3 Terminal – Madukara	A17 Terminal – Prendengan
A4 Terminal – Kesenet	A18 Terminal – Kemiri
A5 Terminal – Kenteng – Madukara	A21 Terminal – Nagasari
A6 Terminal – Kebutuh	A22 Terminal – Larangan
A7 Terminal – Lebakwangi	C3 Ps. Wanadadi – Mlaya
A8 Terminal – Masaran	D2 Ps. Klampok – Gandulekor
A9 Terminal – Tunggara	D3 Ps. Klampok – Ps. Pakikiran
A10 Terminal – Wanadri	E1 Terminal – Pagentan – Batur
A11 Terminal – Pandanarum	E2 Terminal – Punggelan
A13 Terminal – Wanadadi	E3 Terminal – Karangkobor – Kalibening
A14 Terminal – Lingasari	E4 Terminal – Wanayasa – Batur

Bus Sekolah/School Bus





Khusus pelajar/Students only

S Dishub – Tapan – Rakit – Mandiraja

Rute Antar Kota/Inter City Routes

P Purwokerto – Banjarnegara – Wonosobo

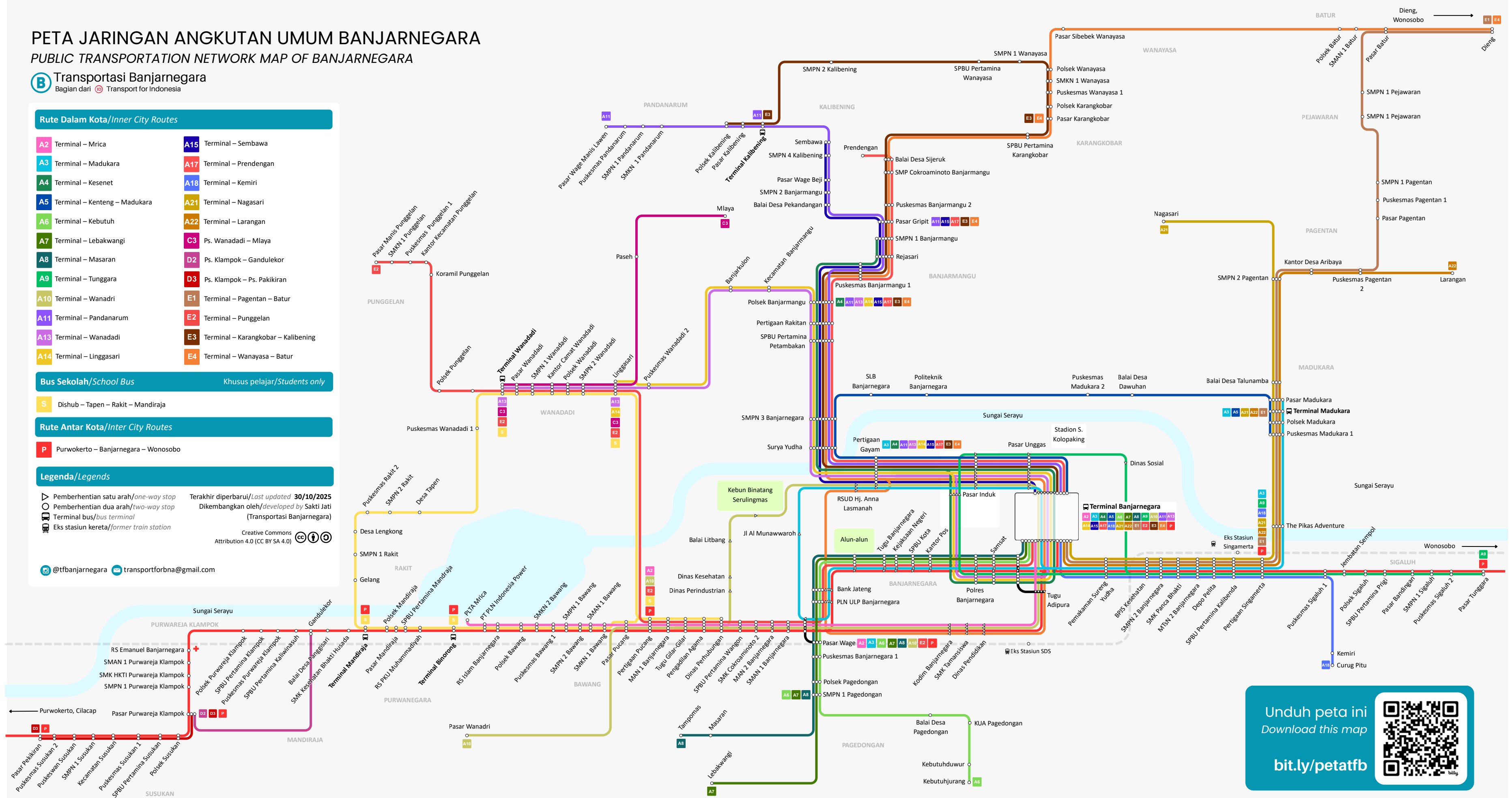
Legenda/Legends

-  Pemberhentian satu arah/one-way stop
-  Pemberhentian dua arah/two-way stop
-  Terminal bus/bus terminal
-  Eks stasiun kereta/former train station

Terakhir diperbarui/Last updated **30/10/2025**
Dikembangkan oleh/developed by Sakti Jati
(Transportasi Banjarnegara)

Creative Commons
Attribution 4.0 (CC BY SA 4.0)

 @tfbanjarnegara  transportforbna@gmail.com



Unduh peta ini
Download this map

bit.ly/petatfb

