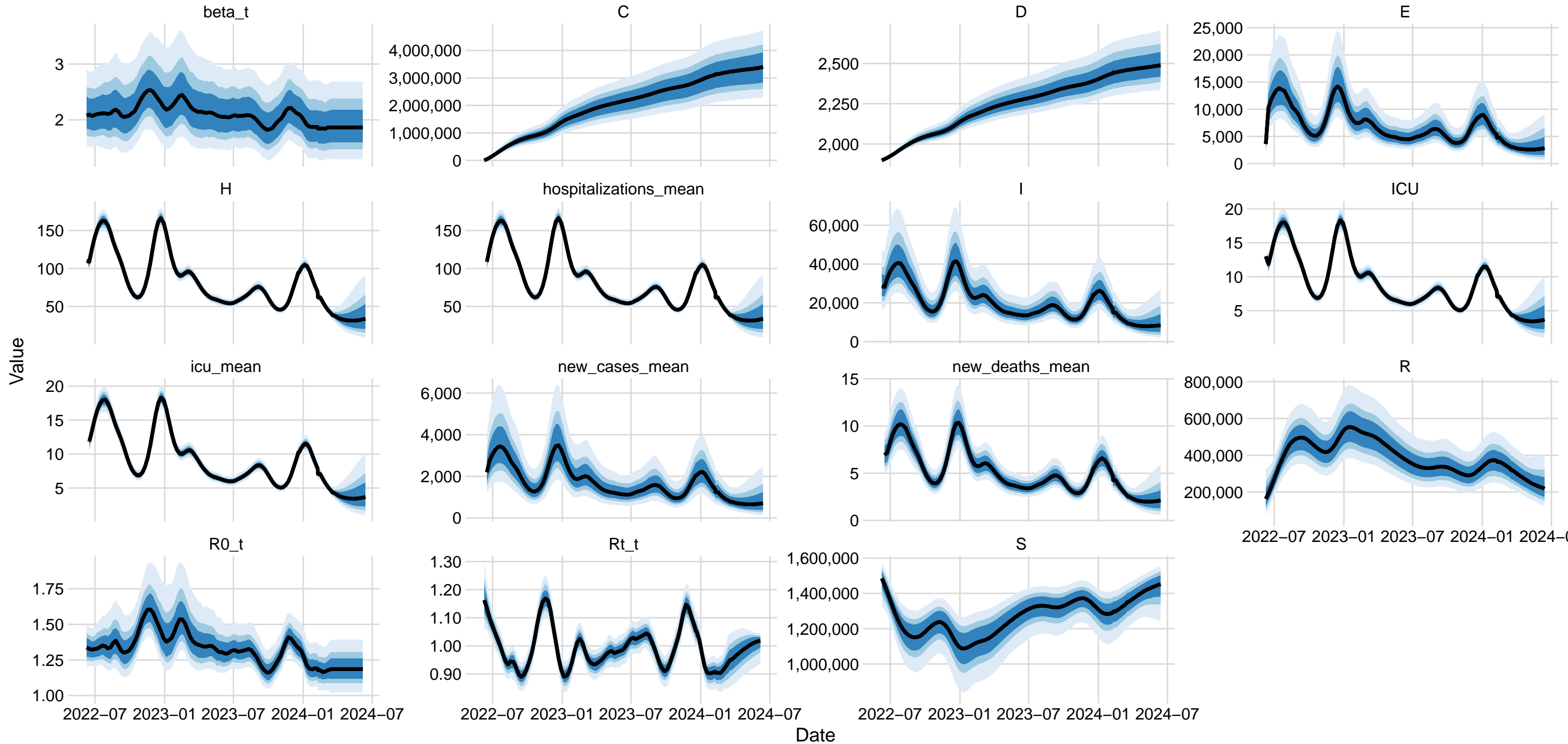


Alameda County

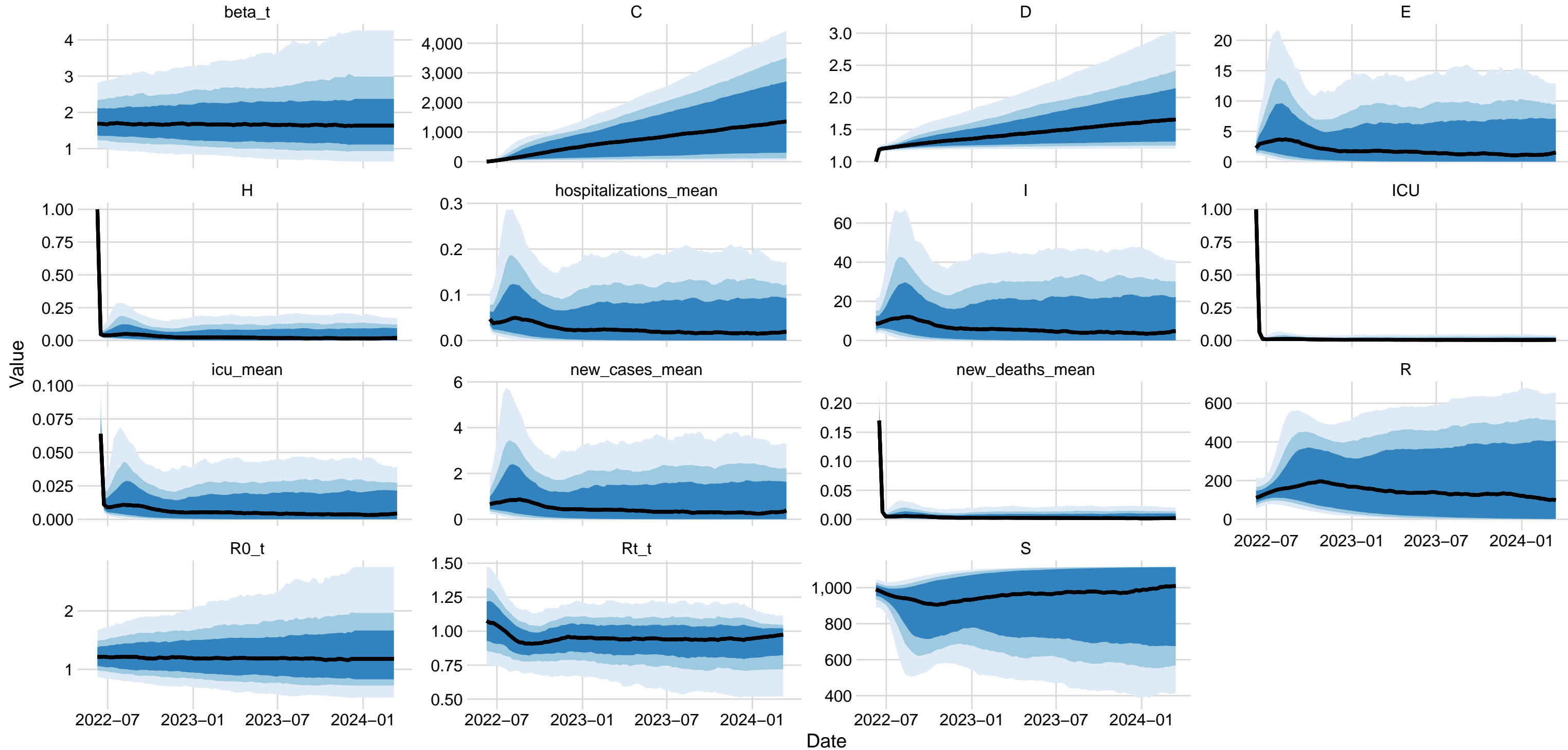
Data Through 2024-03-21



Credible Interval Width 50% 70% 90%

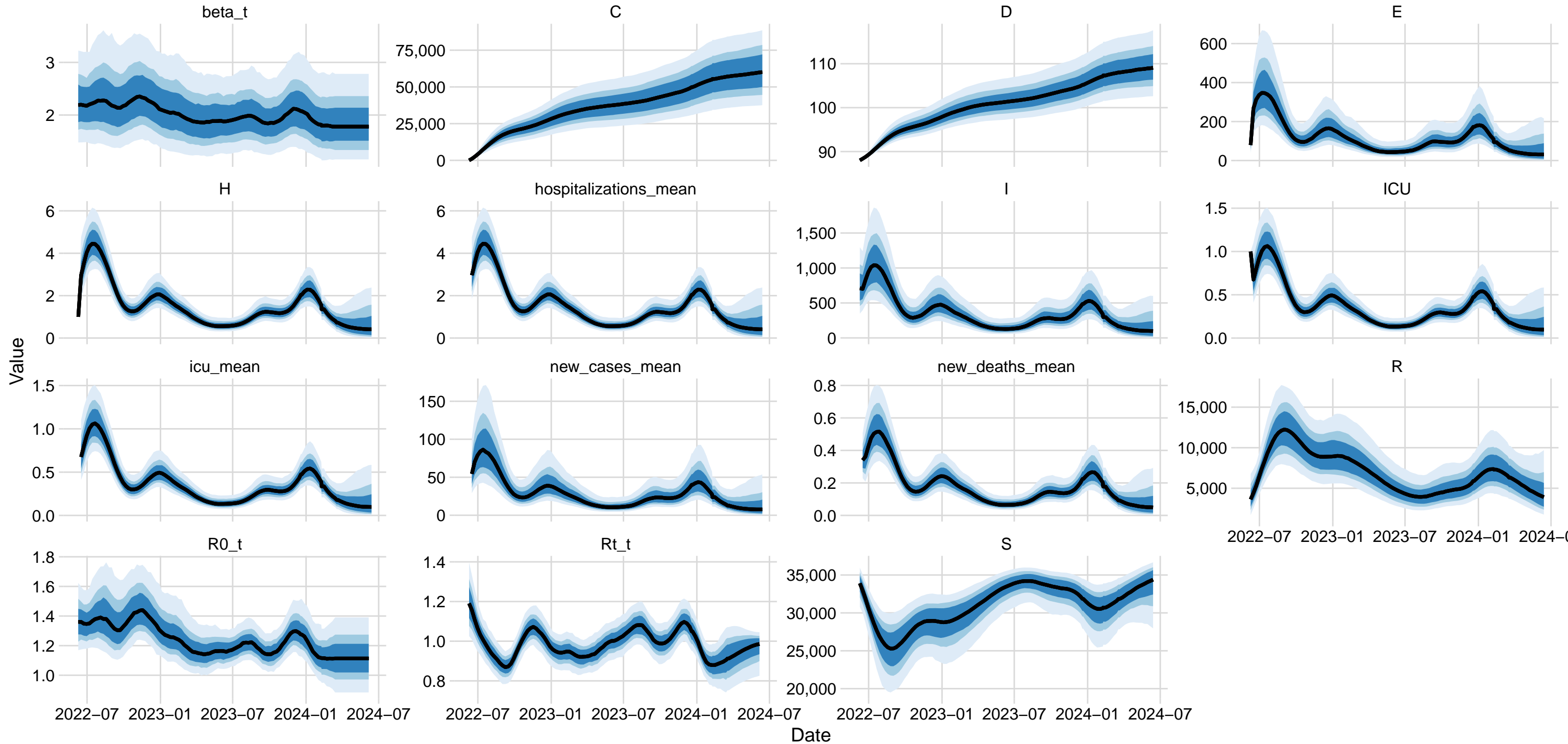
Alpine County

Data Through 2024-03-21



Amador County

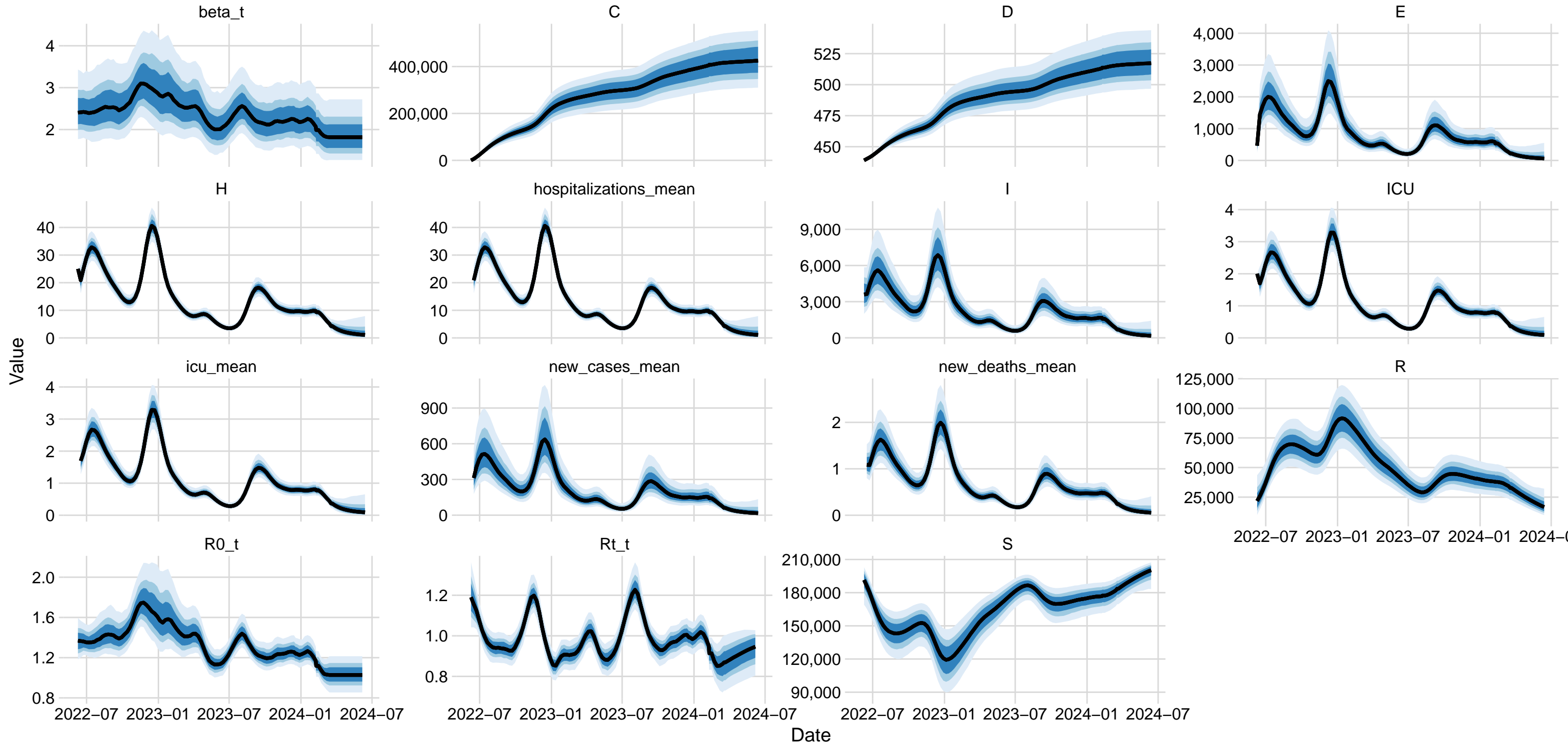
Data Through 2024-03-21



Credible Interval Width 50% 70% 90%

Butte County

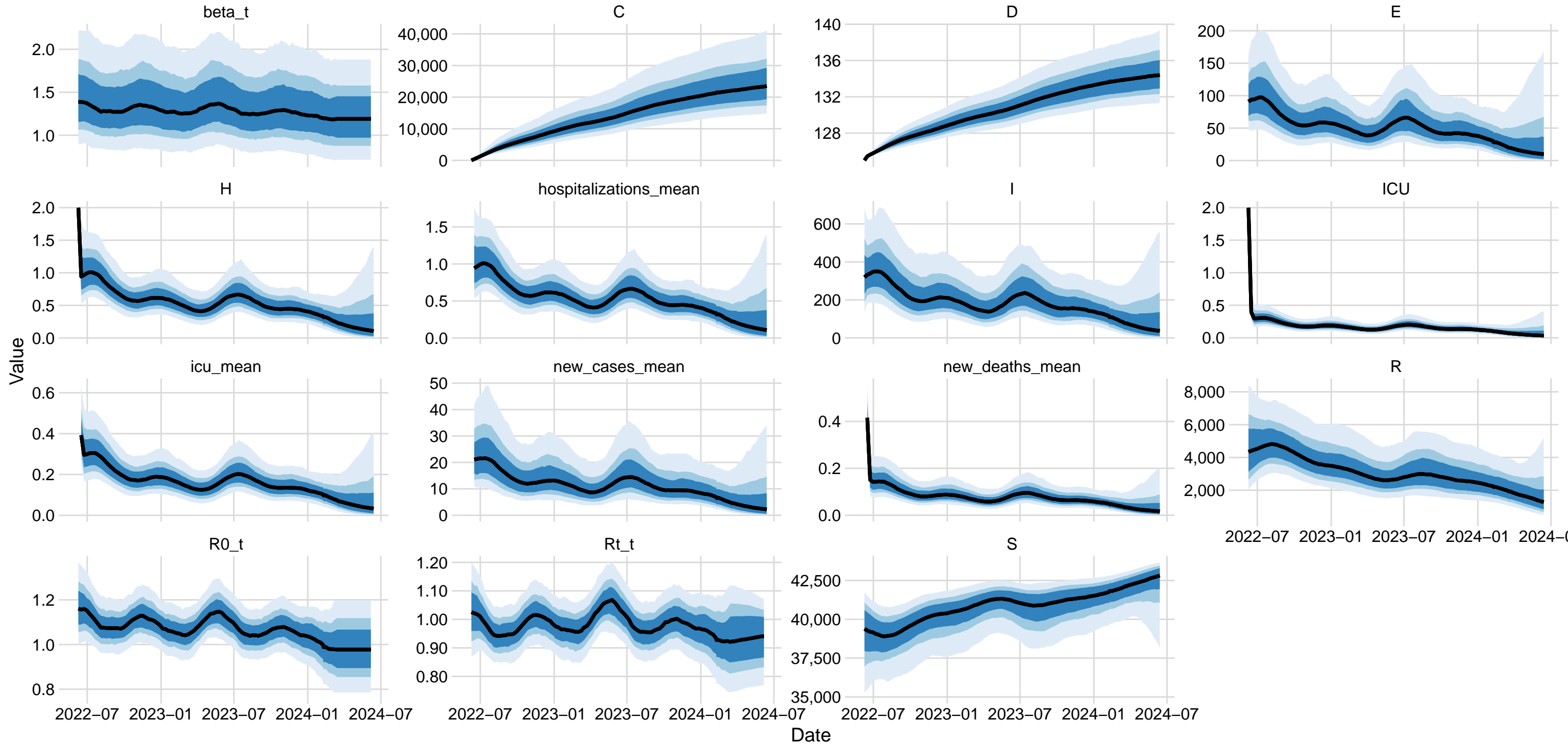
Data Through 2024-03-21



Credible Interval Width 50% 70% 90%

Calaveras County

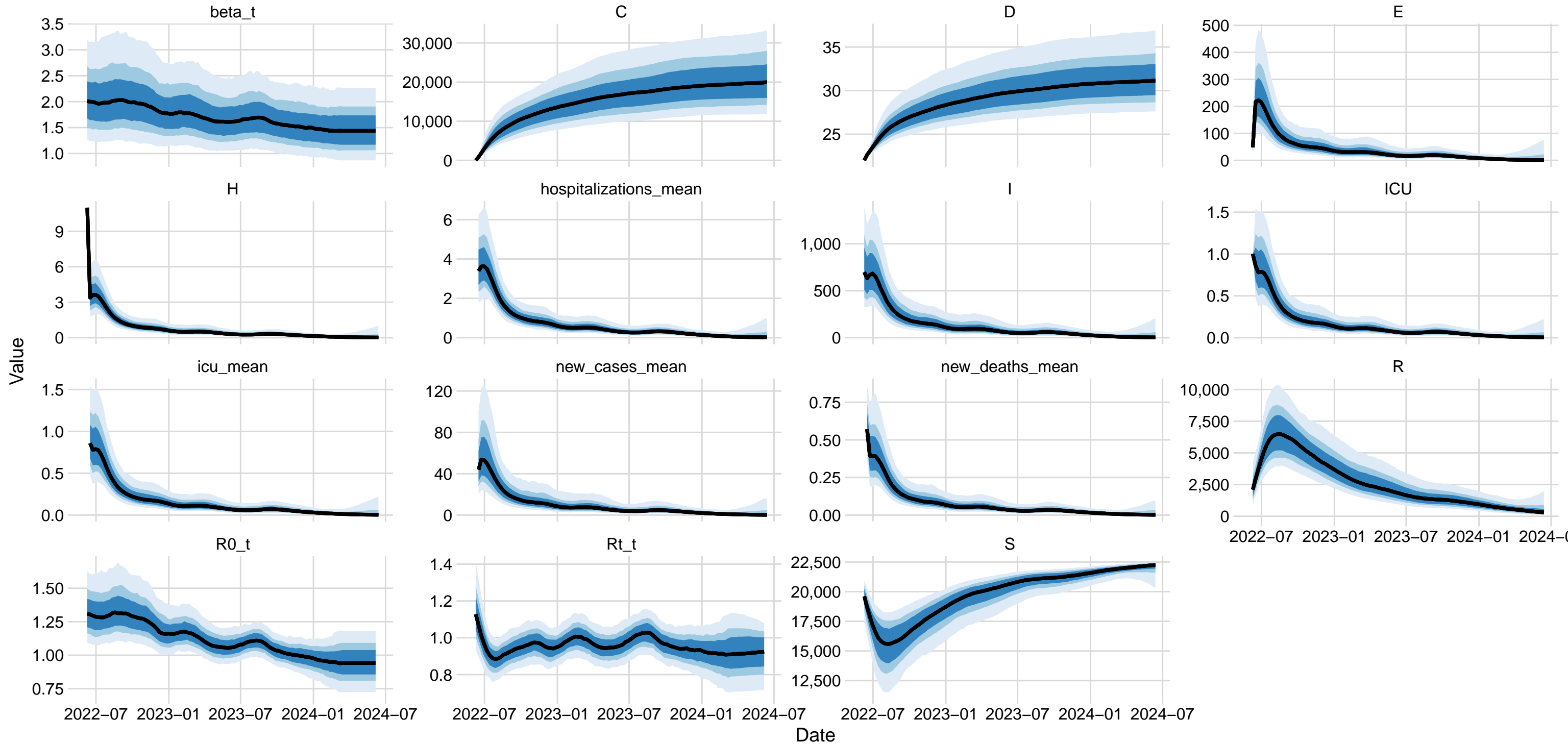
Data Through 2024-03-21



Credible Interval Width 50% 70% 90%

Colusa County

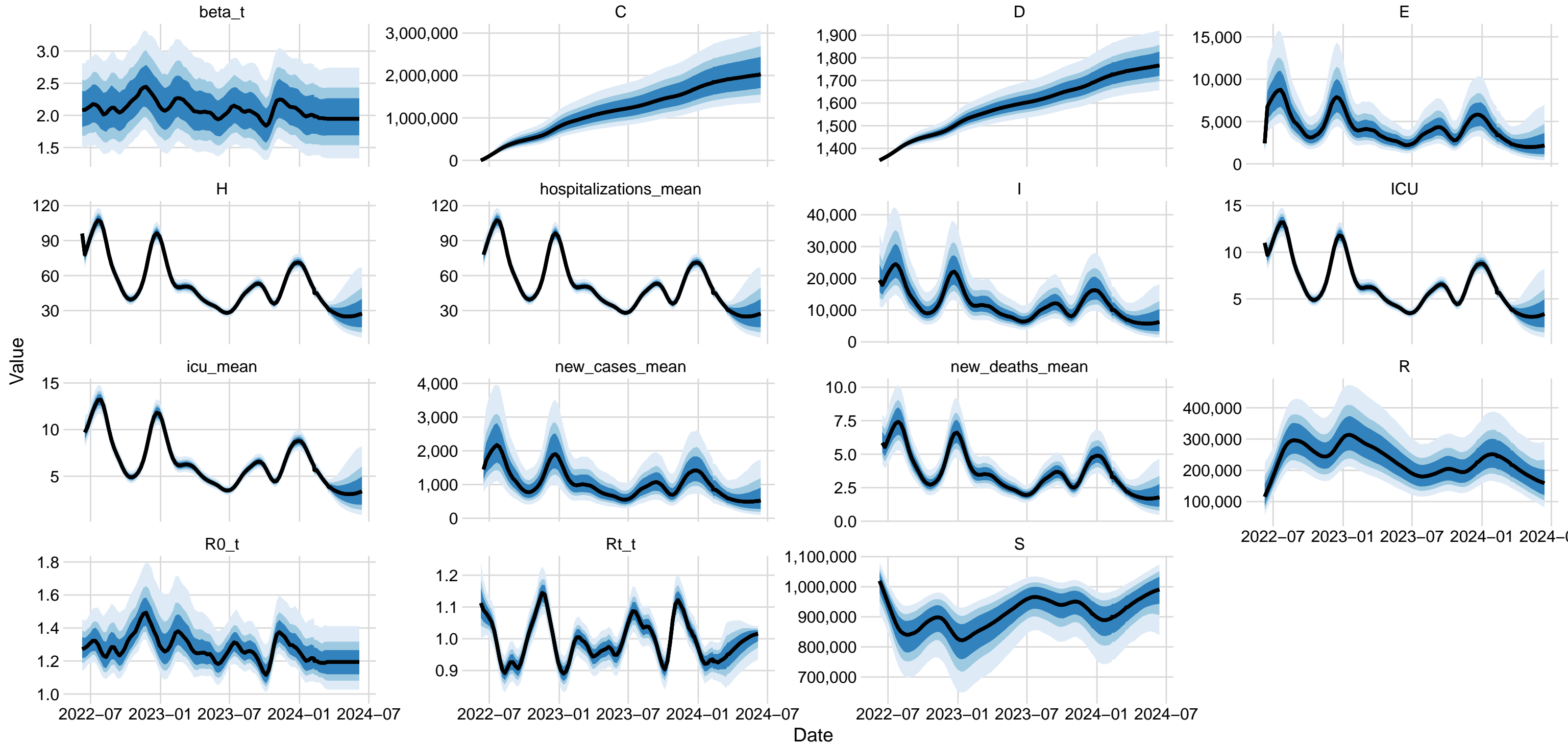
Data Through 2024-03-21



Credible Interval Width 50% 70% 90%

Contra Costa County

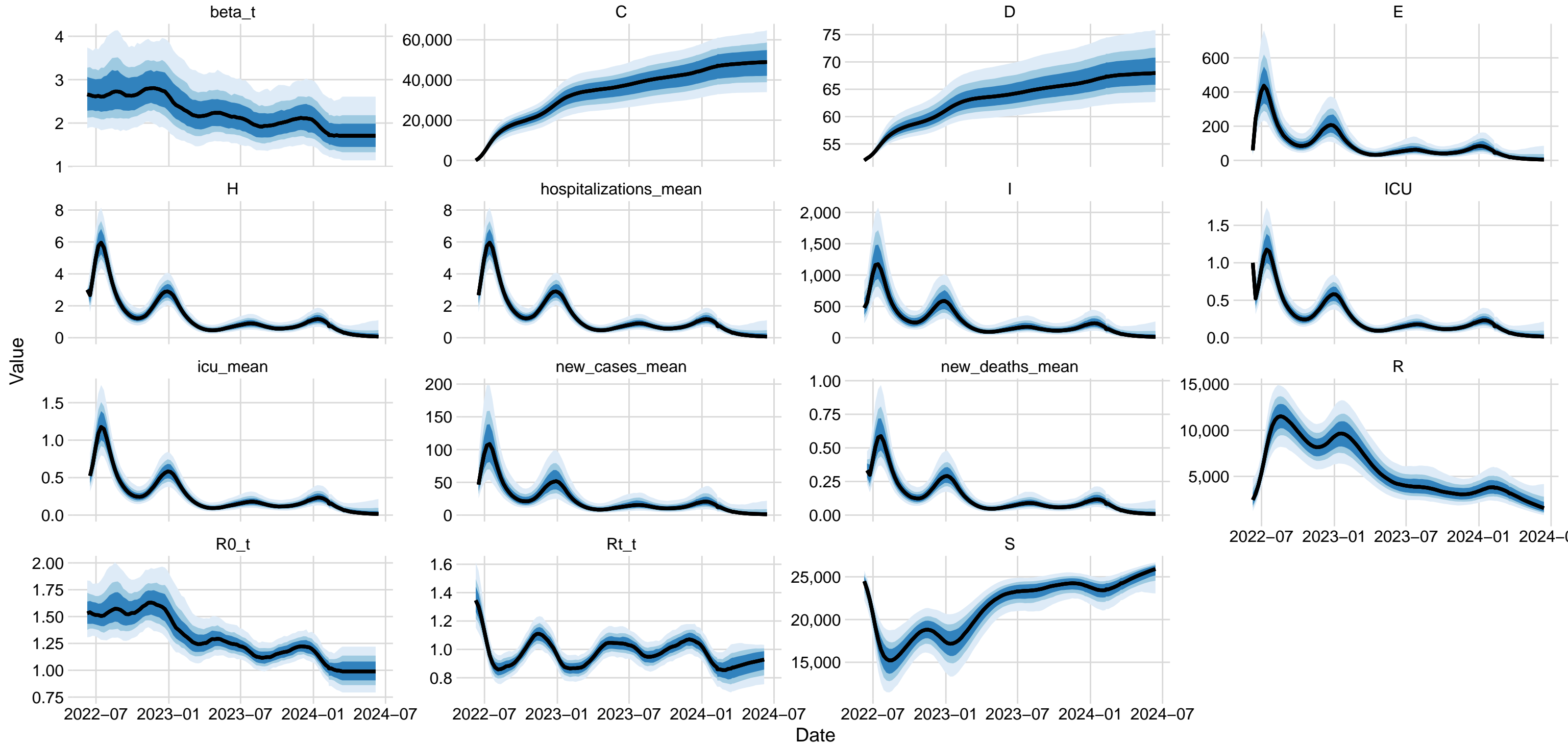
Data Through 2024-03-21



Credible Interval Width 50% 70% 90%

Del Norte County

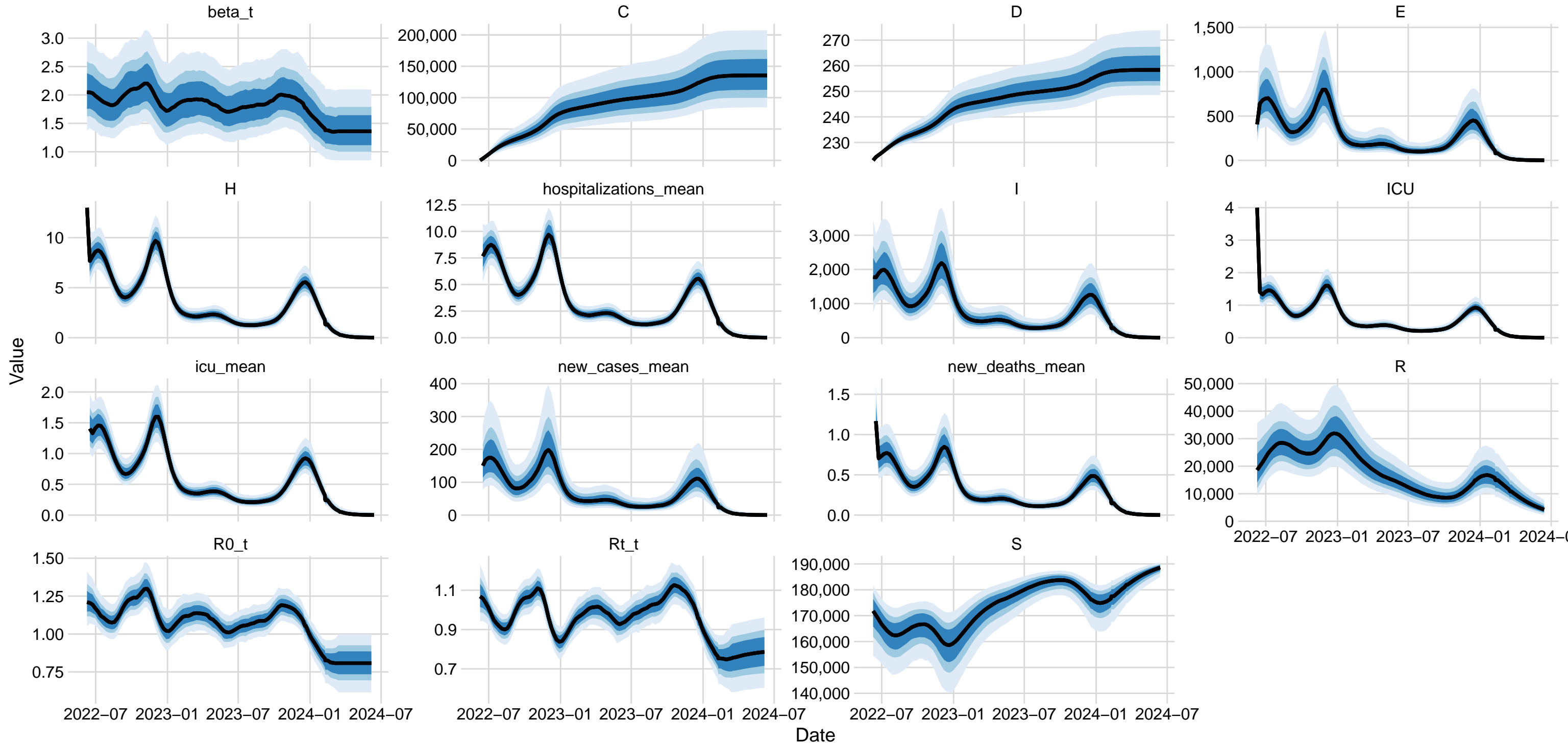
Data Through 2024-03-21



Credible Interval Width 50% 70% 90%

El Dorado County

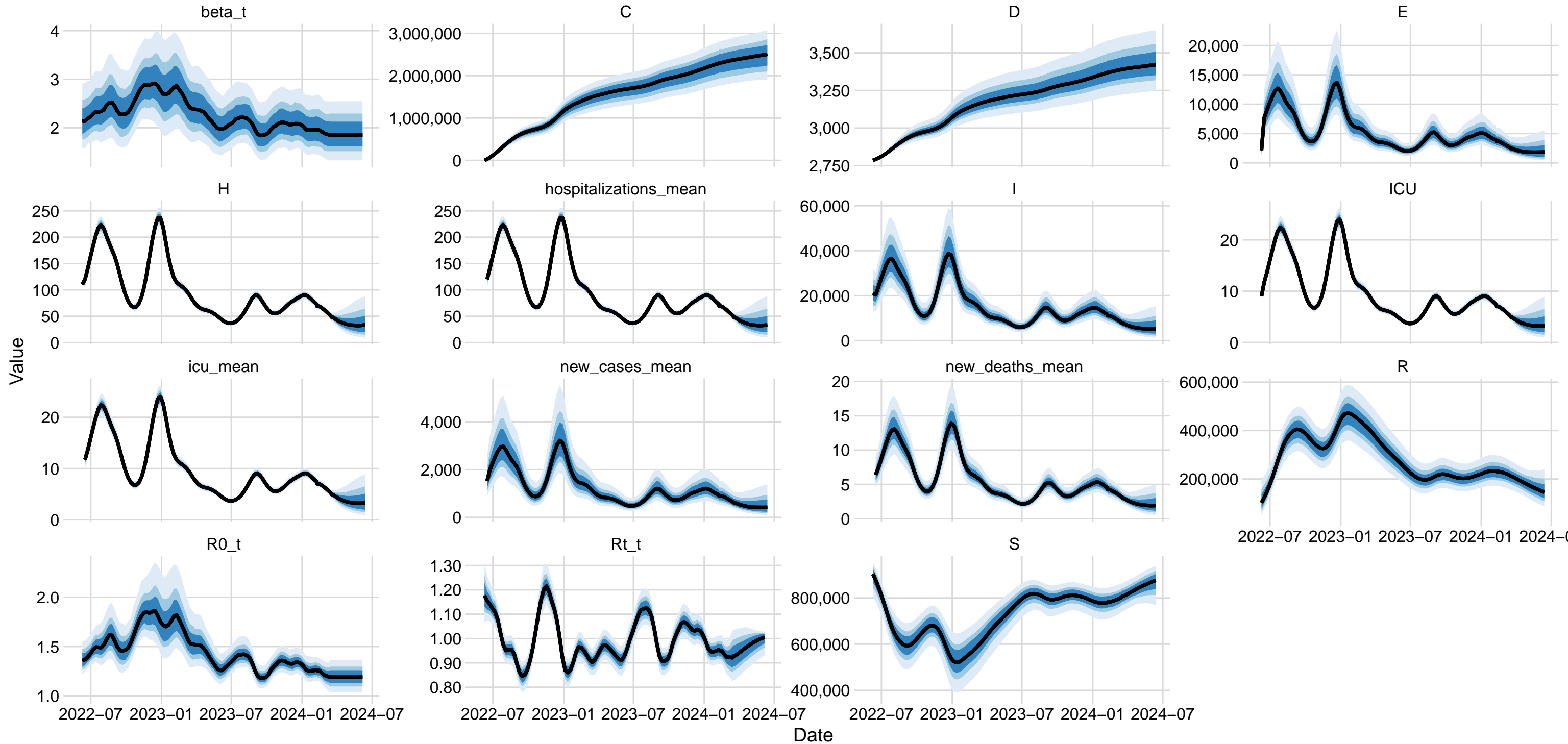
Data Through 2024-03-21



Credible Interval Width 50% 70% 90%

Fresno County

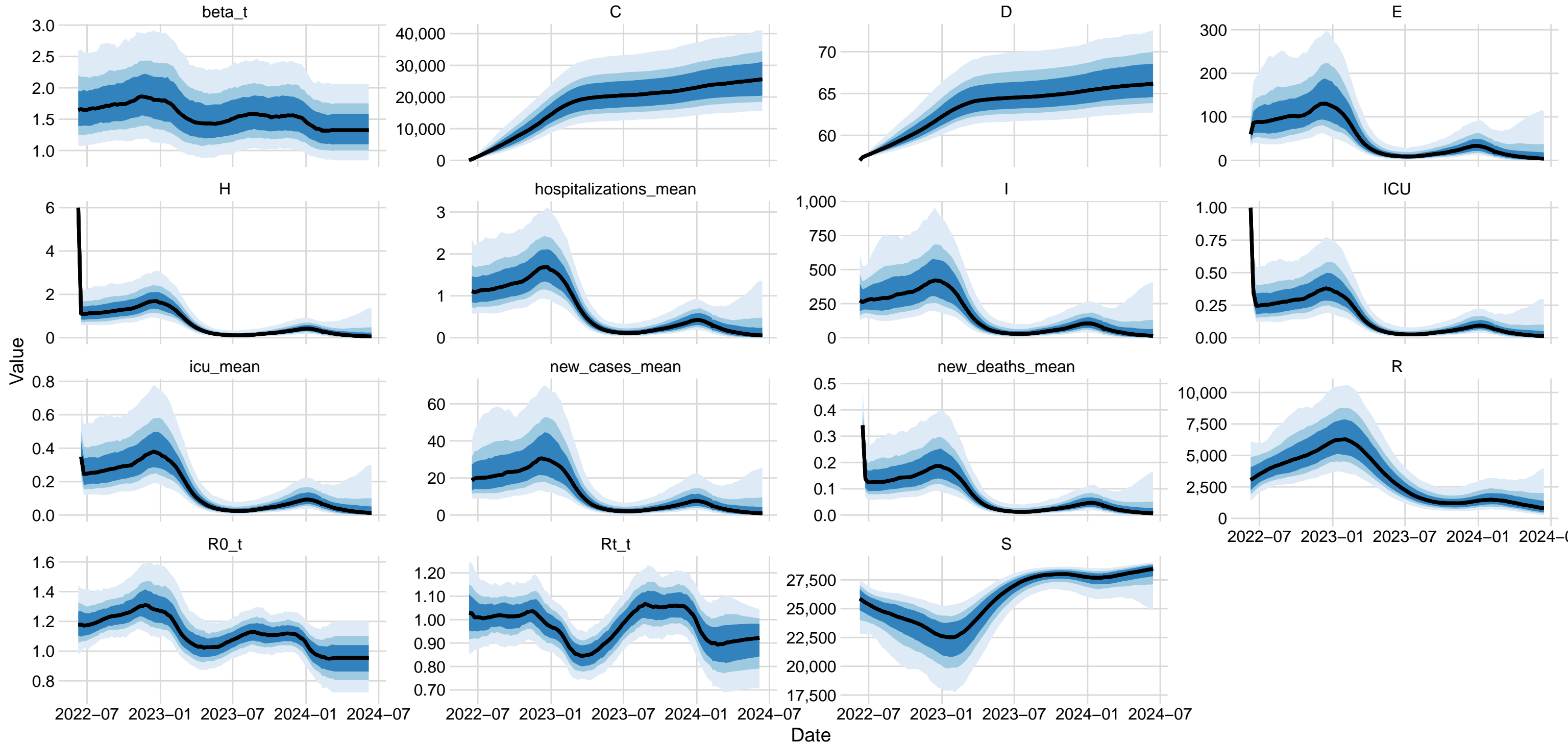
Data Through 2024-03-21



Credible Interval Width 50% 70% 90%

Glenn County

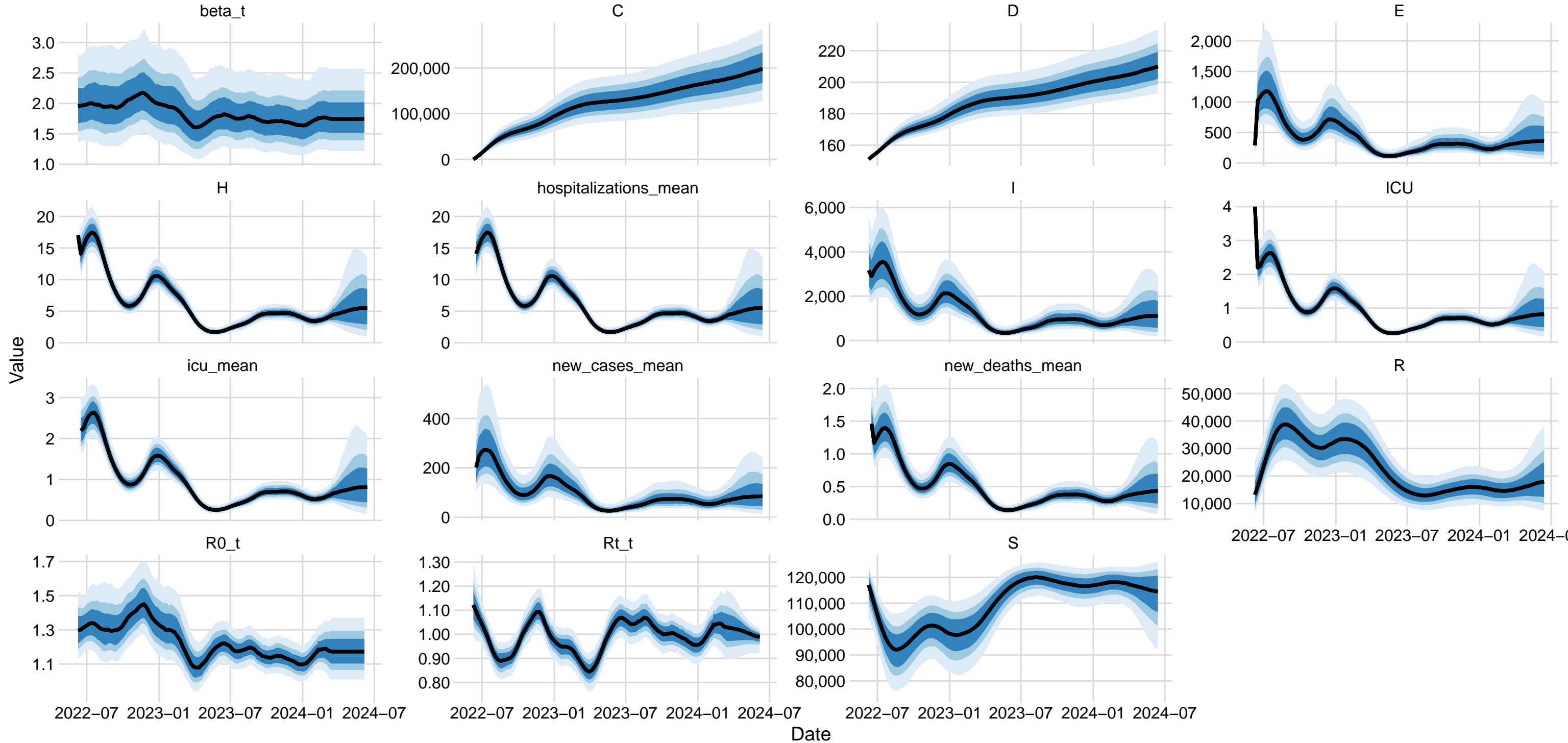
Data Through 2024-03-21



Credible Interval Width 50% 70% 90%

Humboldt County

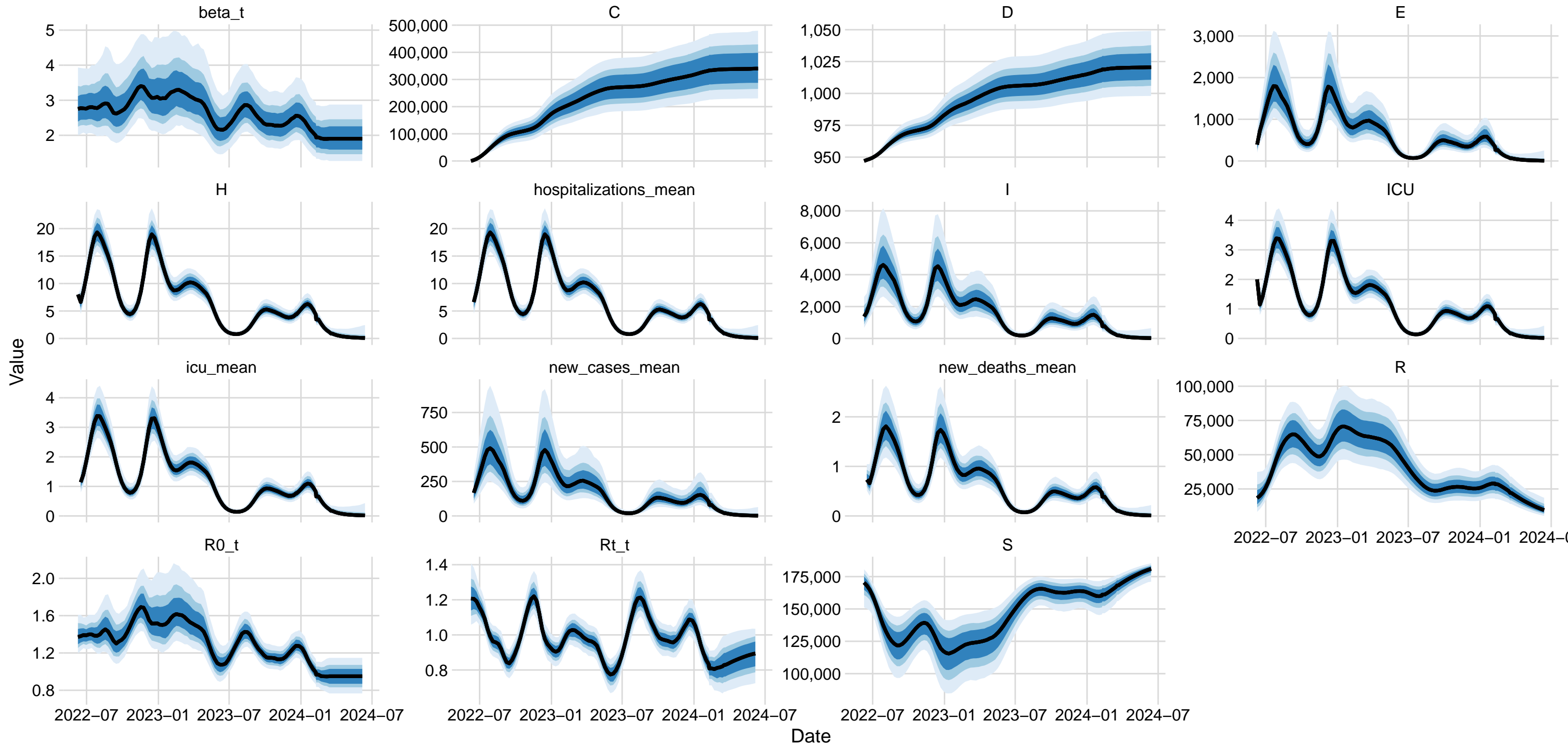
Data Through 2024-03-21



Credible Interval Width 50% 70% 90%

Imperial County

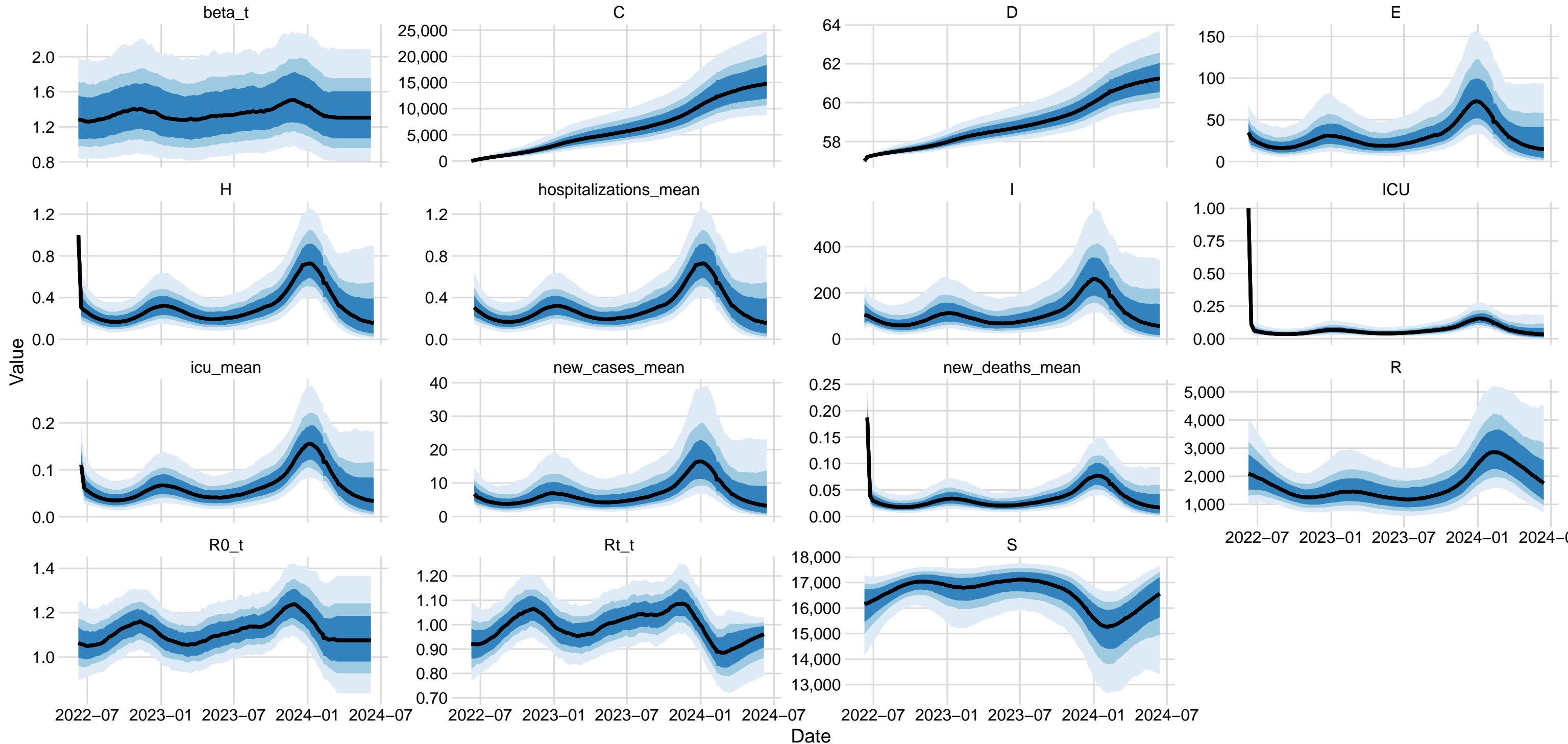
Data Through 2024-03-21



Credible Interval Width 50% 70% 90%

Inyo County

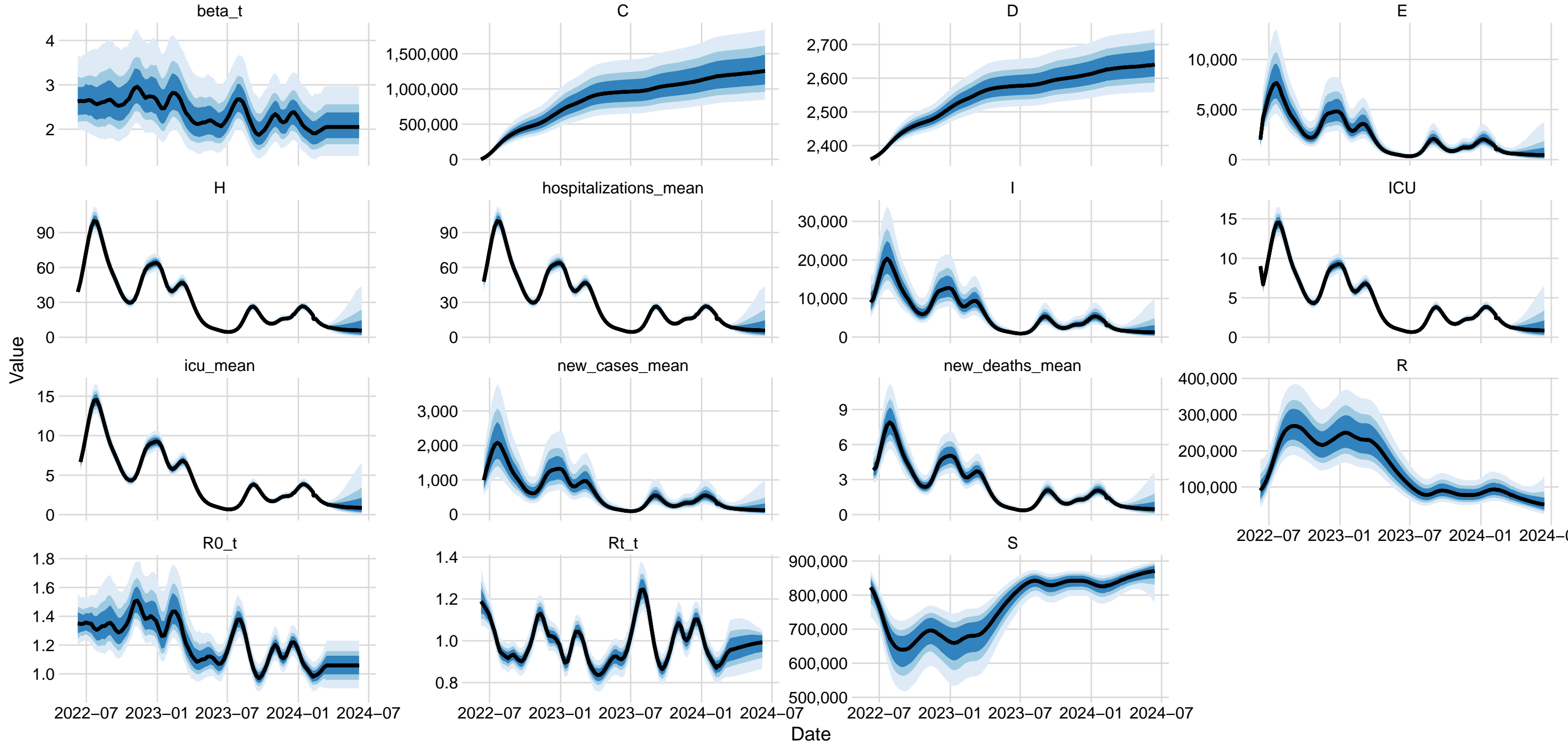
Data Through 2024-03-21



Credible Interval Width 50% 70% 90%

Kern County

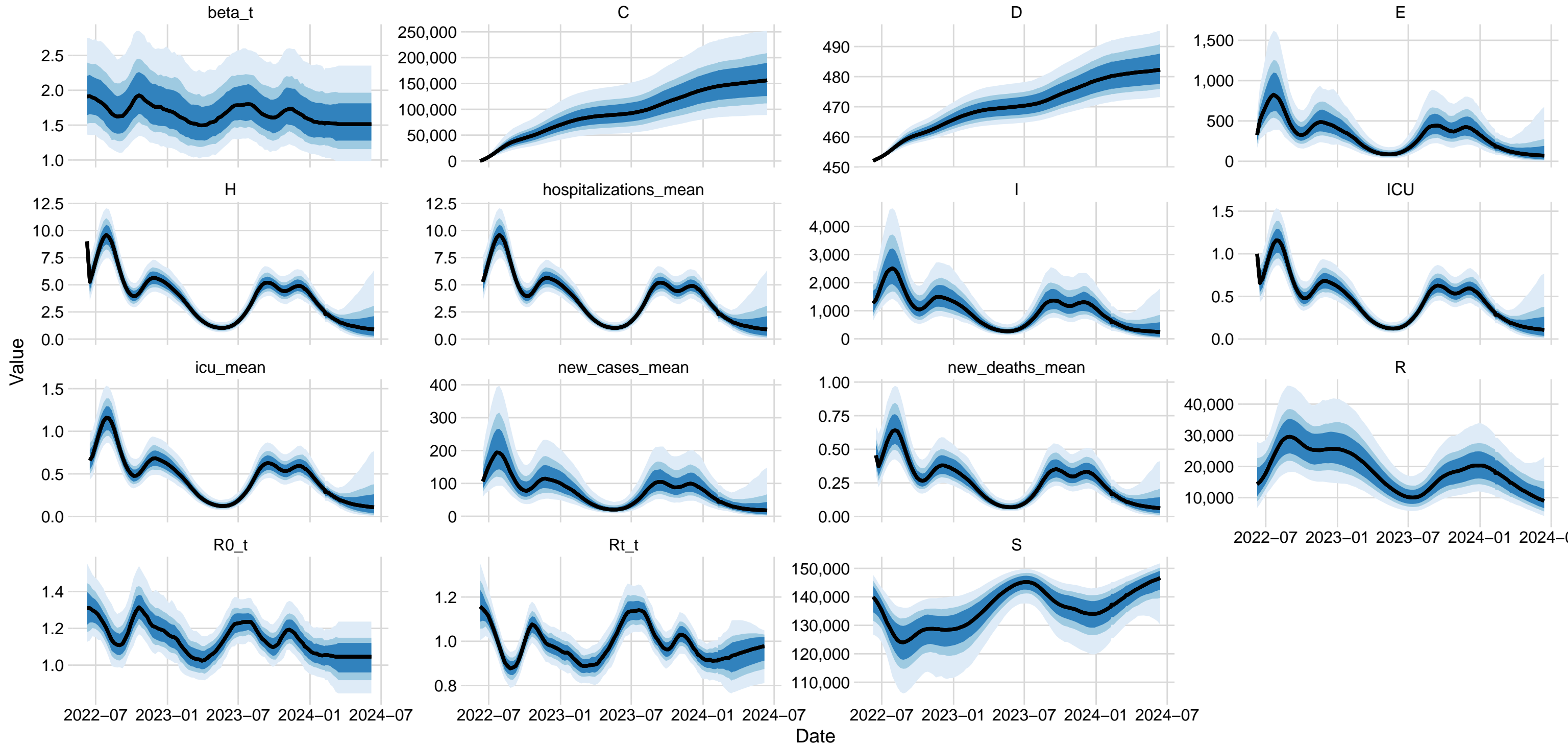
Data Through 2024-03-21



Credible Interval Width 50% 70% 90%

Kings County

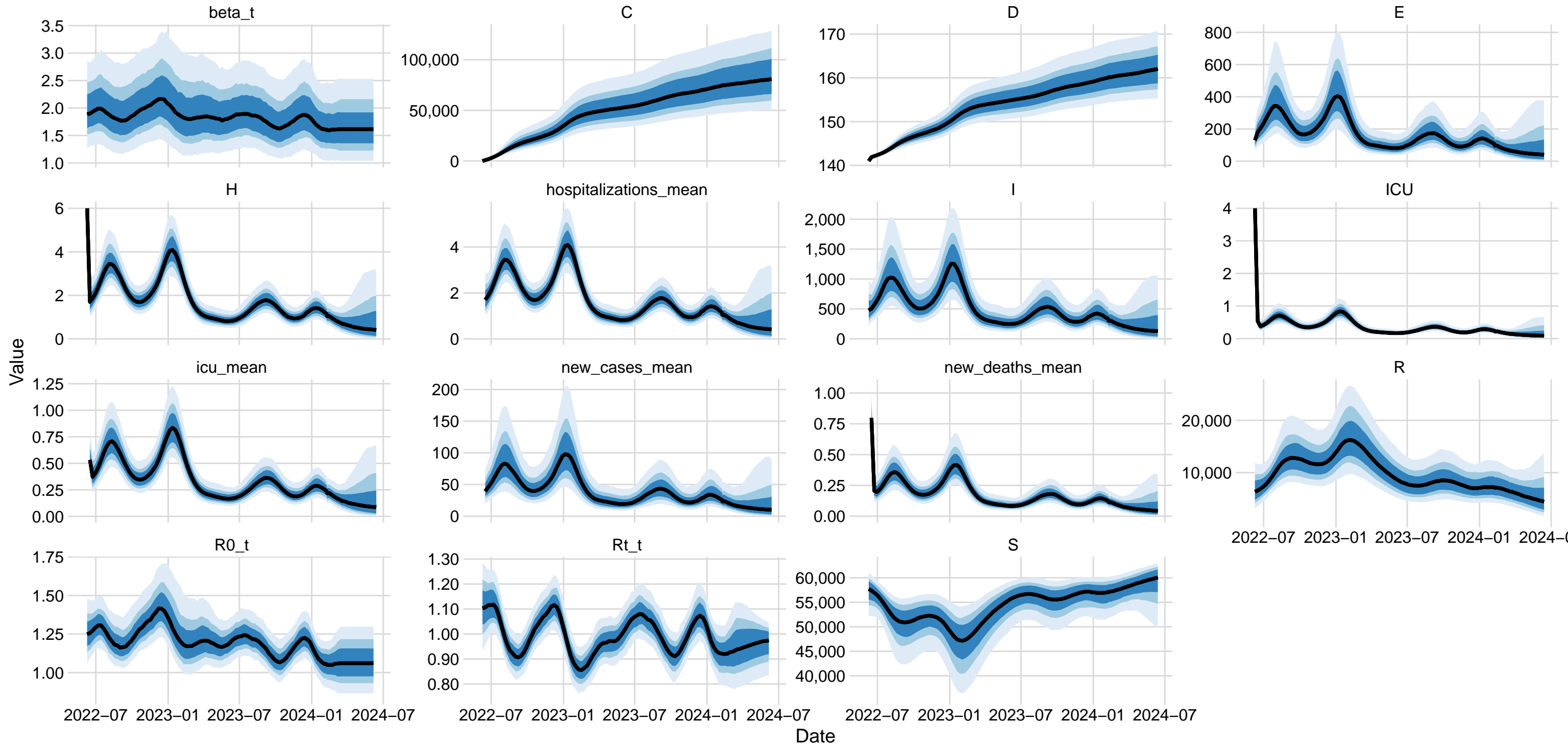
Data Through 2024-03-21



Credible Interval Width 50% 70% 90%

Lake County

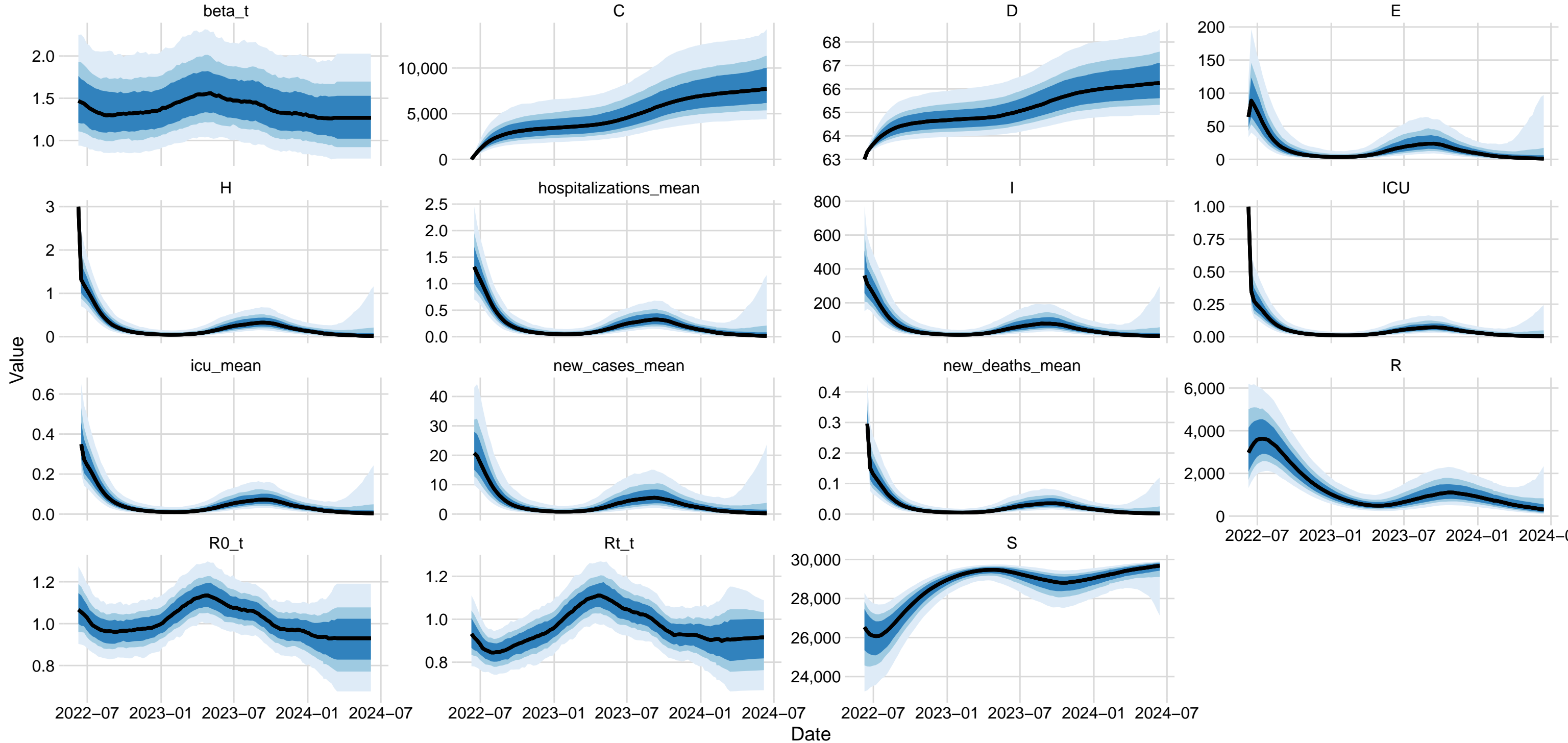
Data Through 2024-03-21



Credible Interval Width 50% 70% 90%

Lassen County

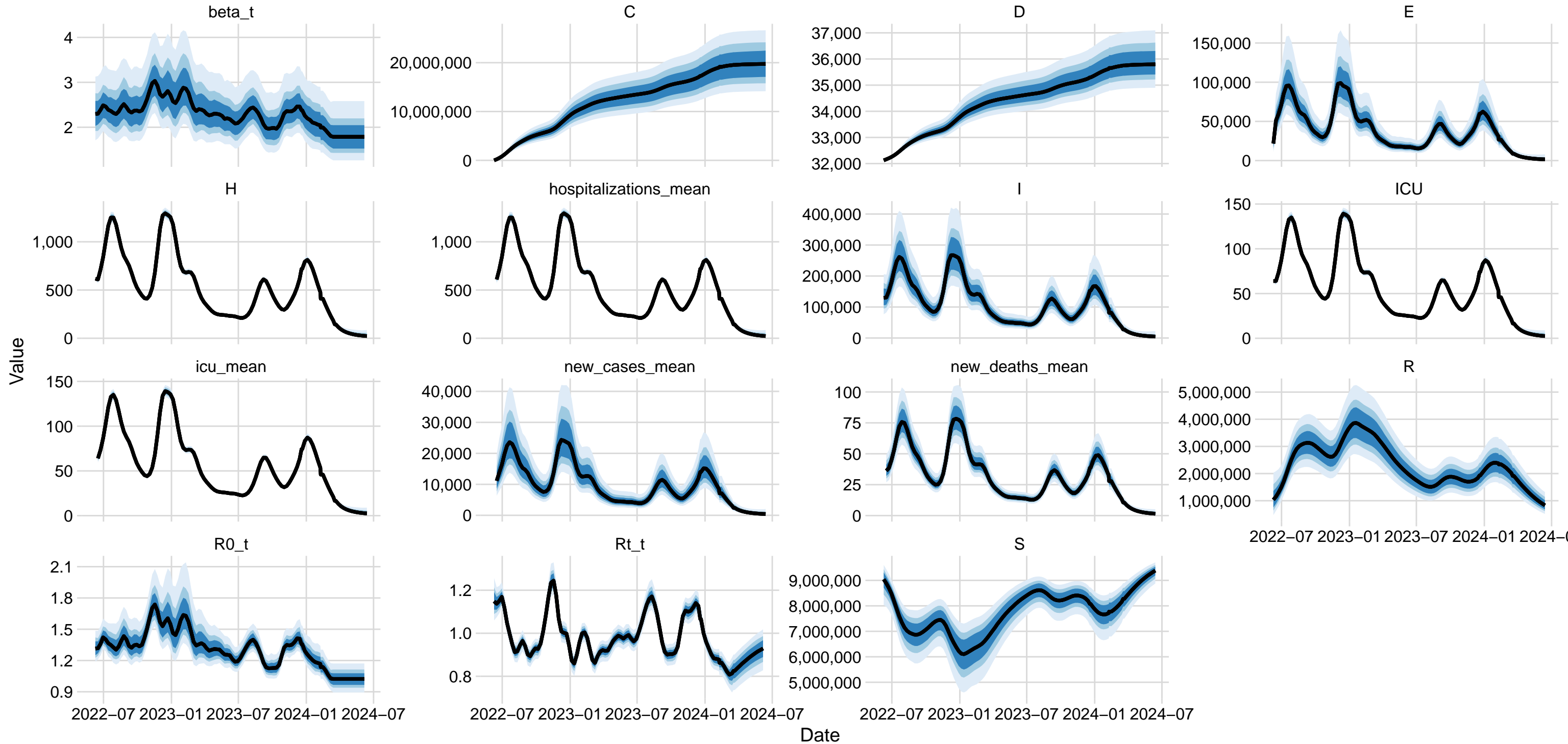
Data Through 2024-03-21



Credible Interval Width 50% 70% 90%

Los Angeles County

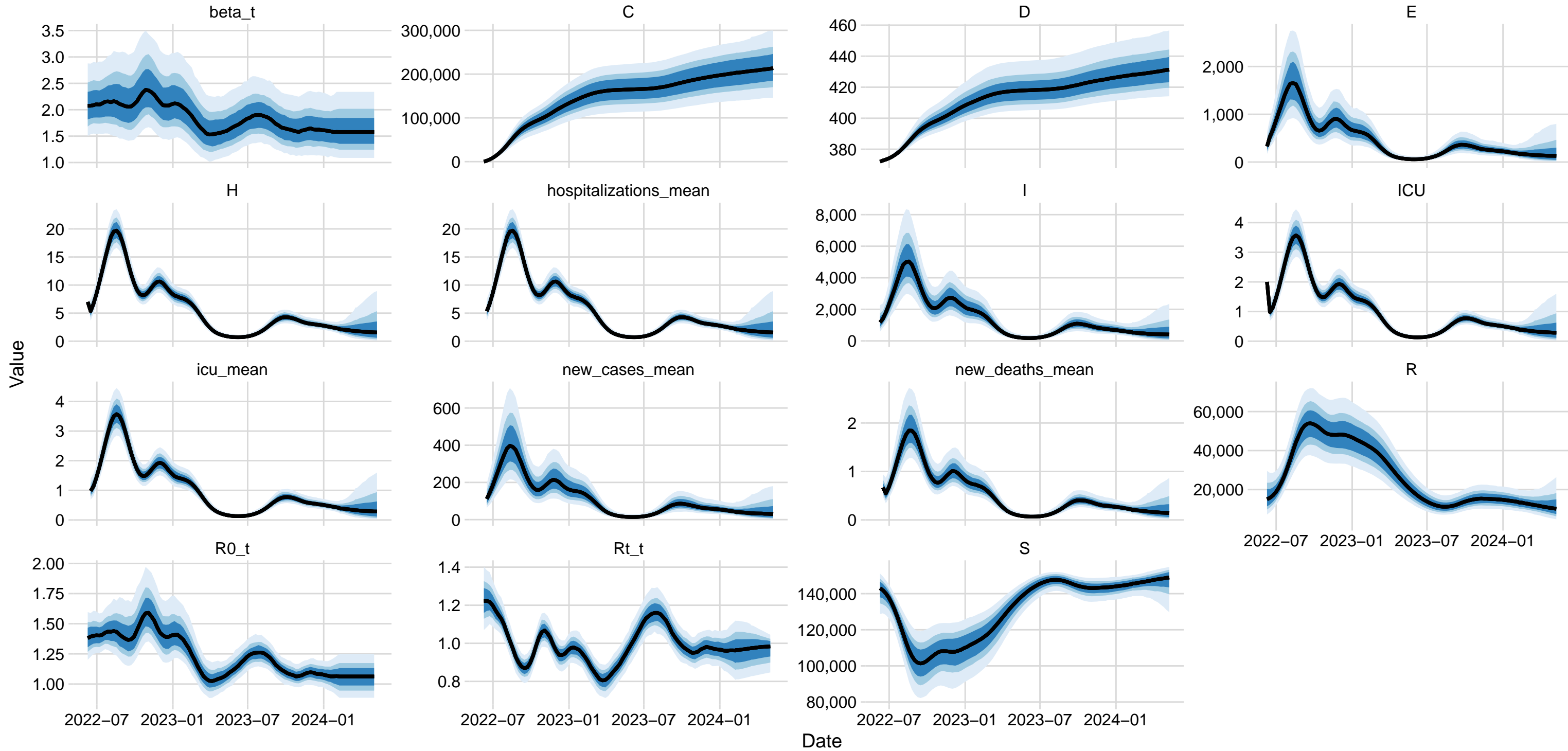
Data Through 2024-03-21



Credible Interval Width 50% 70% 90%

Madera County

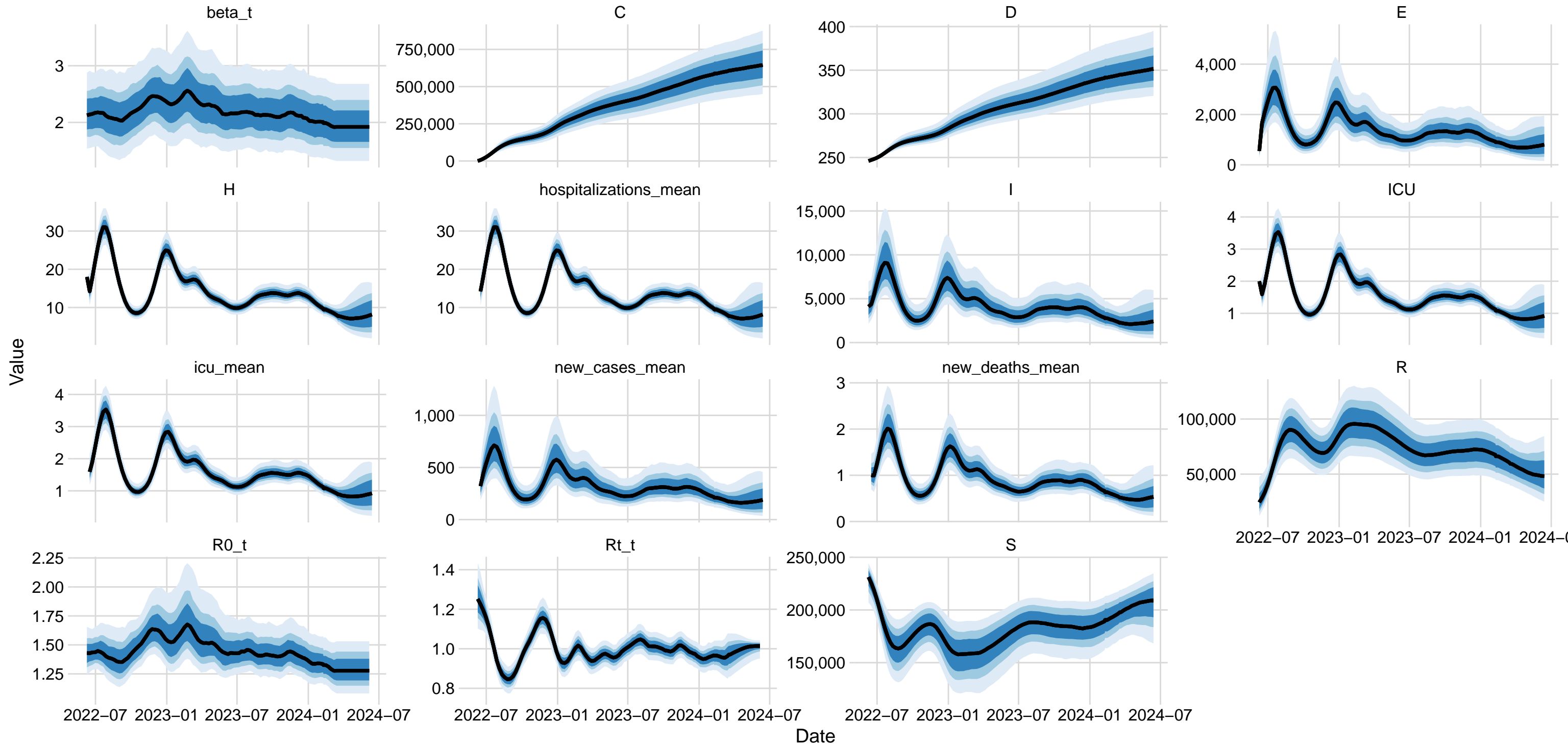
Data Through 2024-03-21



Credible Interval Width 50% 70% 90%

Marin County

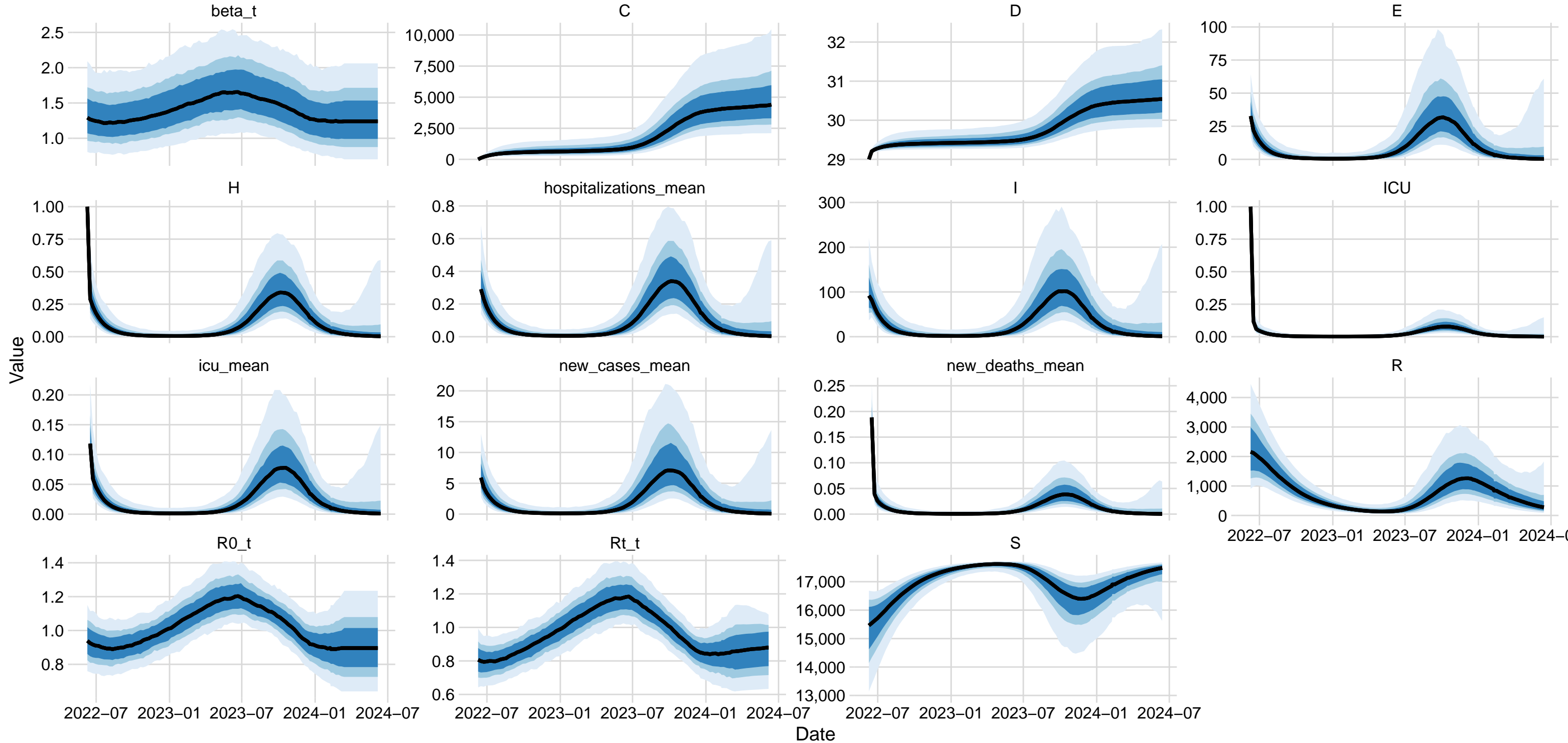
Data Through 2024-03-21



Credible Interval Width 50% 70% 90%

Mariposa County

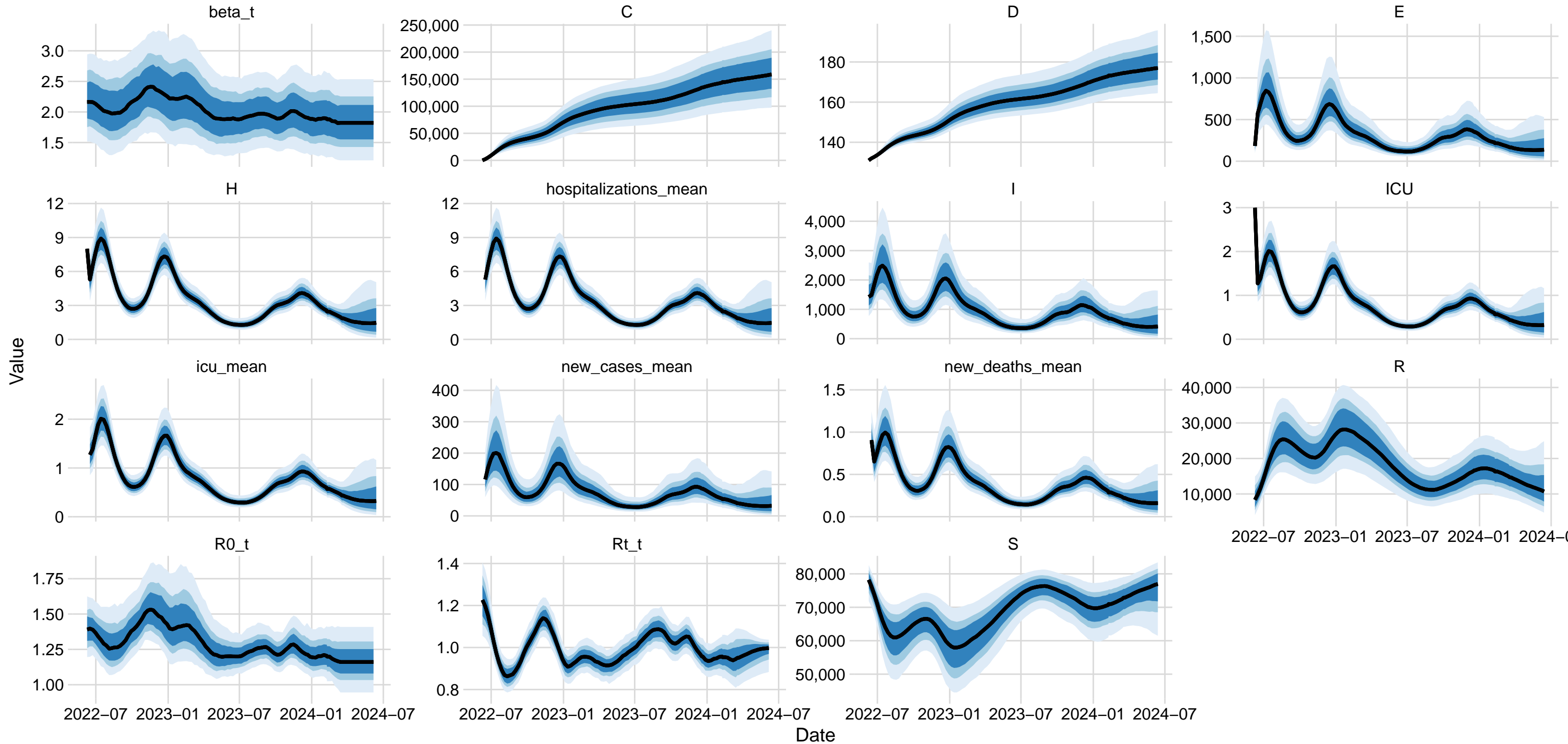
Data Through 2024-03-21



Credible Interval Width 50% 70% 90%

Mendocino County

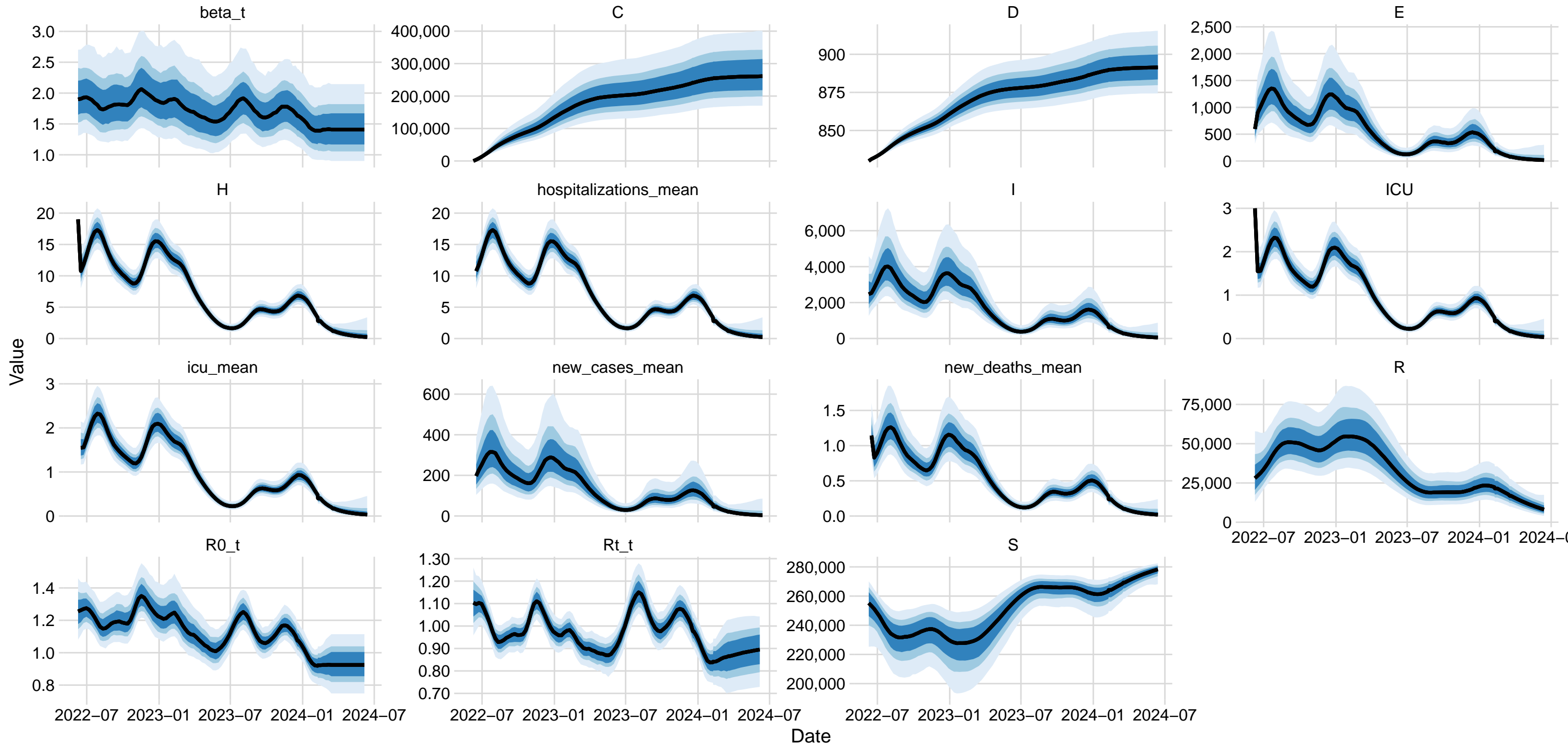
Data Through 2024-03-21



Credible Interval Width 50% 70% 90%

Merced County

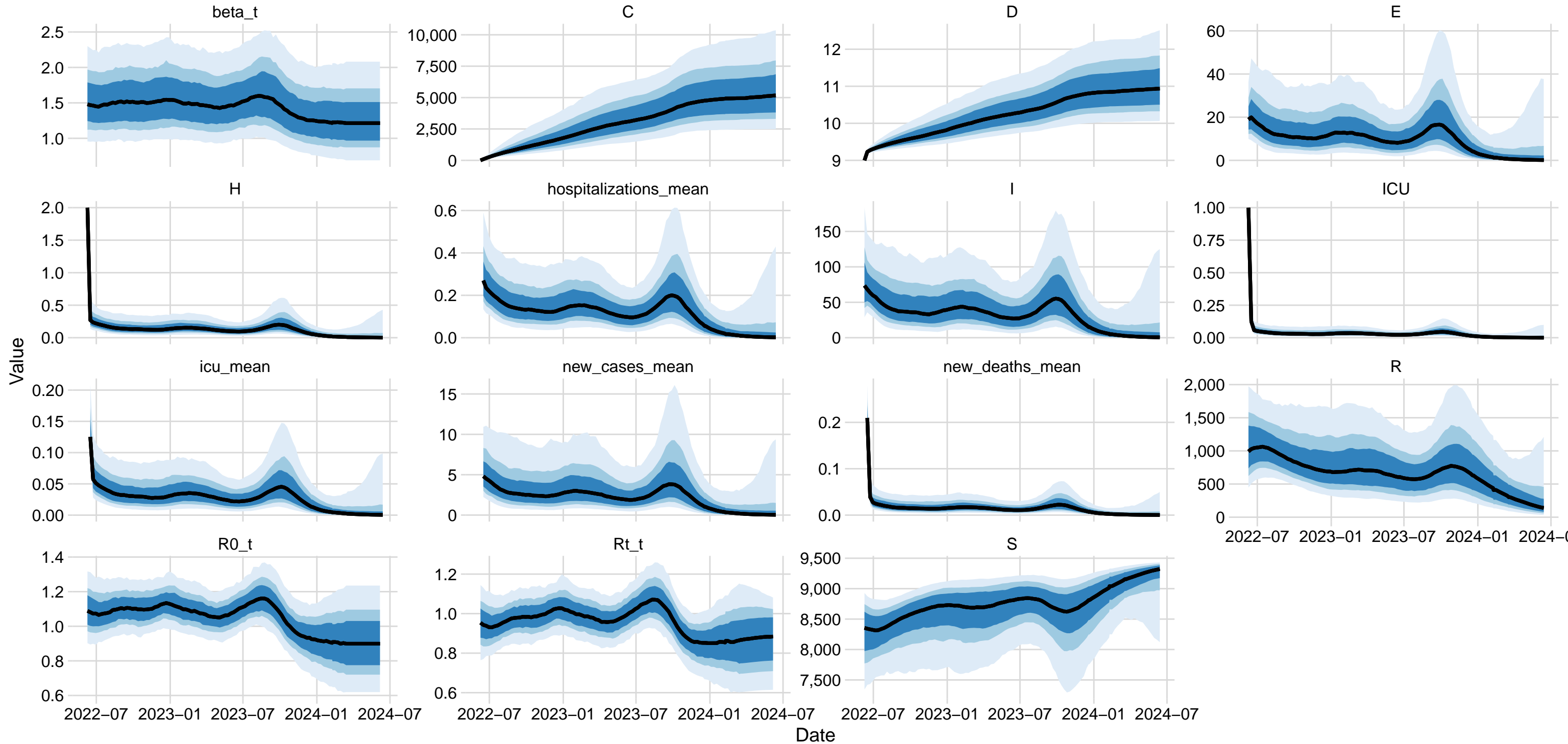
Data Through 2024-03-21



Credible Interval Width 50% 70% 90%

Modoc County

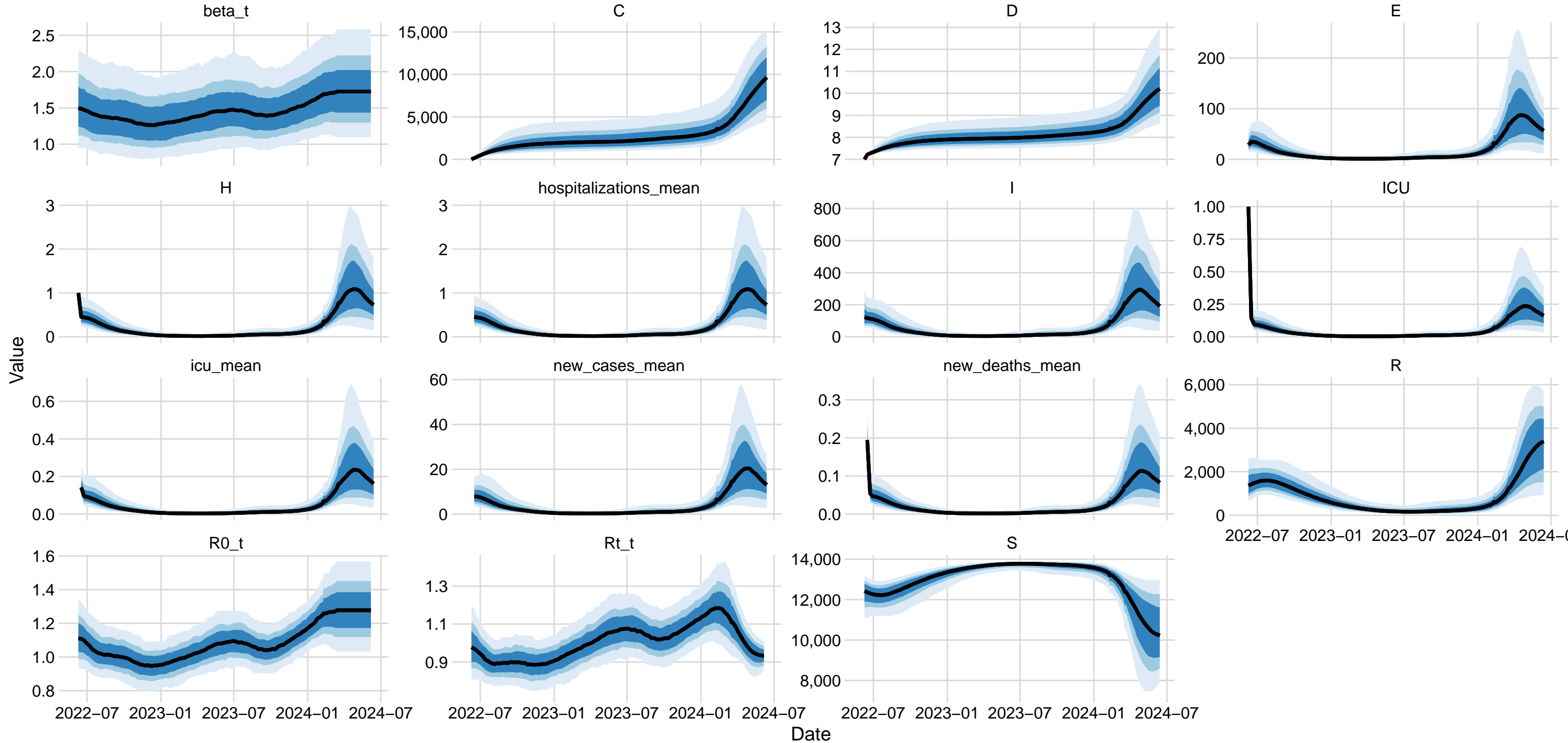
Data Through 2024-03-21



Credible Interval Width 50% 70% 90%

Mono County

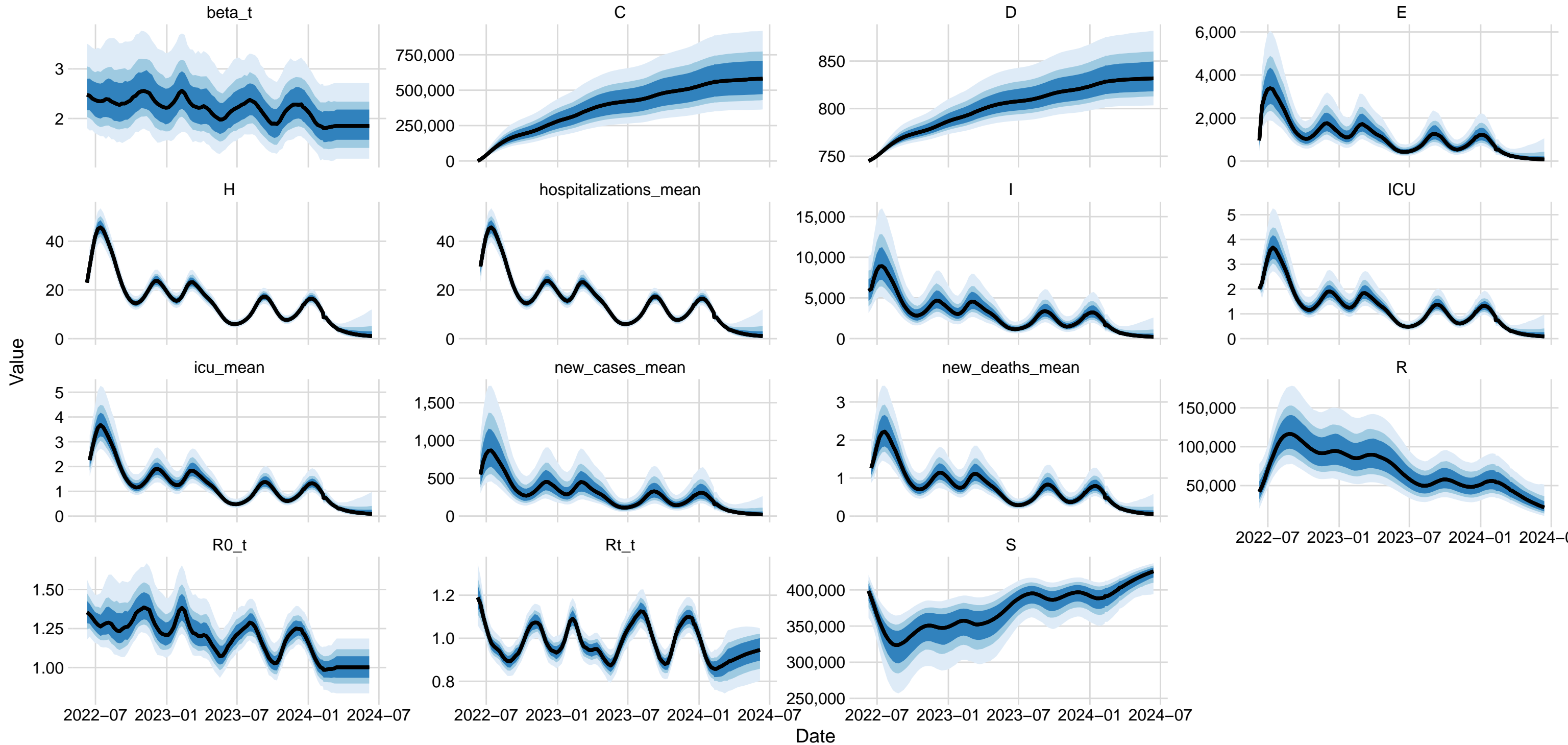
Data Through 2024-03-21



Credible Interval Width 50% 70% 90%

Monterey County

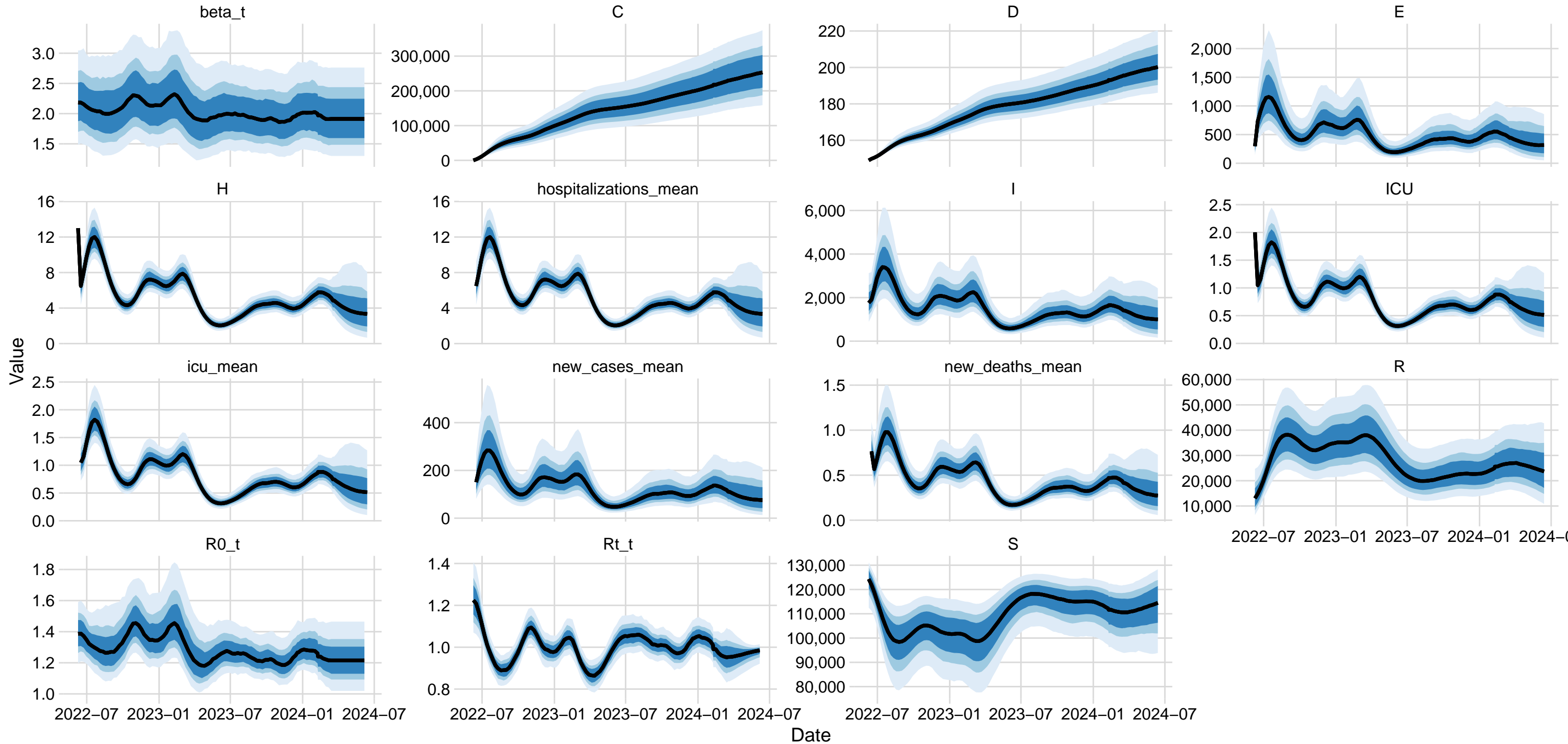
Data Through 2024-03-21



Credible Interval Width 50% 70% 90%

Napa County

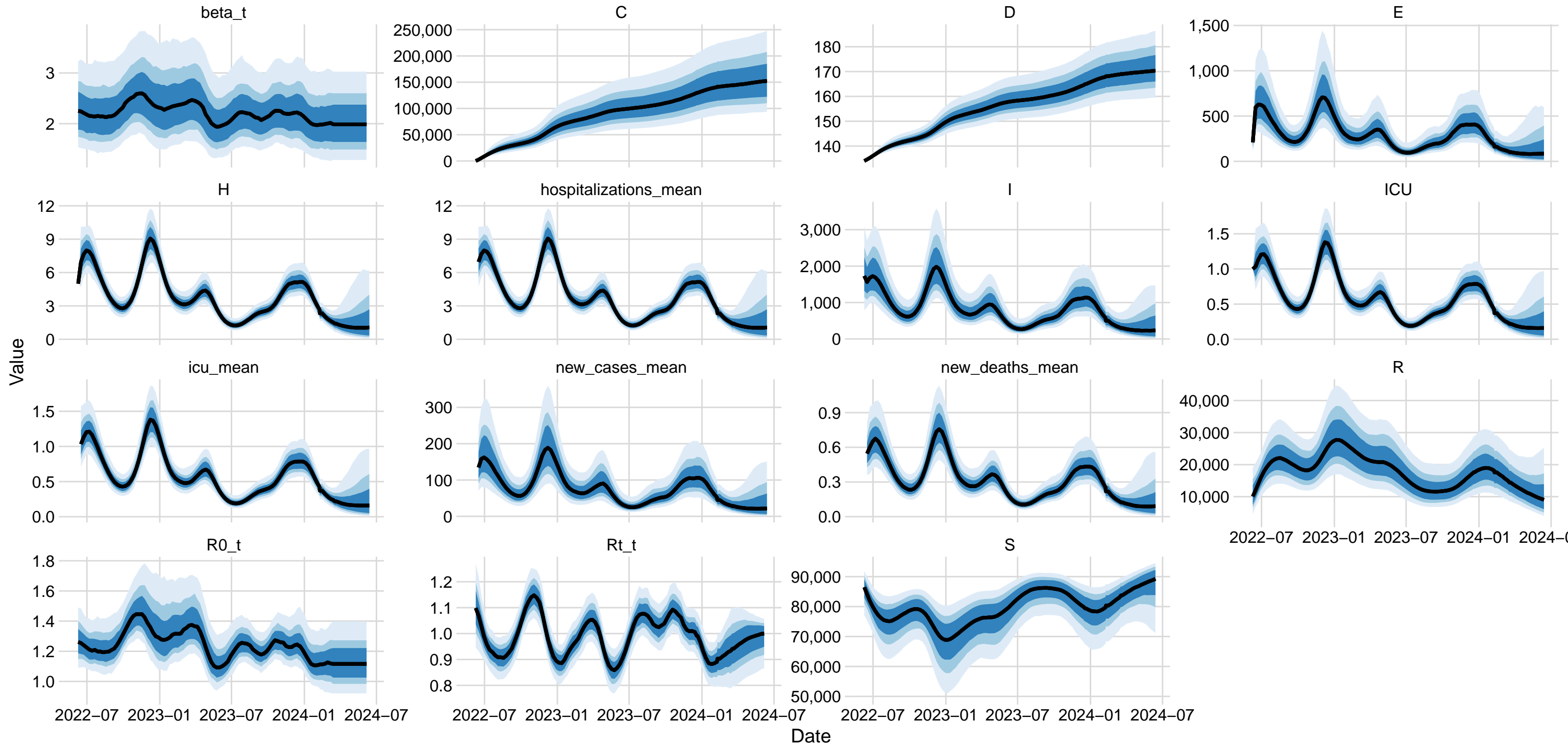
Data Through 2024-03-21



Credible Interval Width 50% 70% 90%

Nevada County

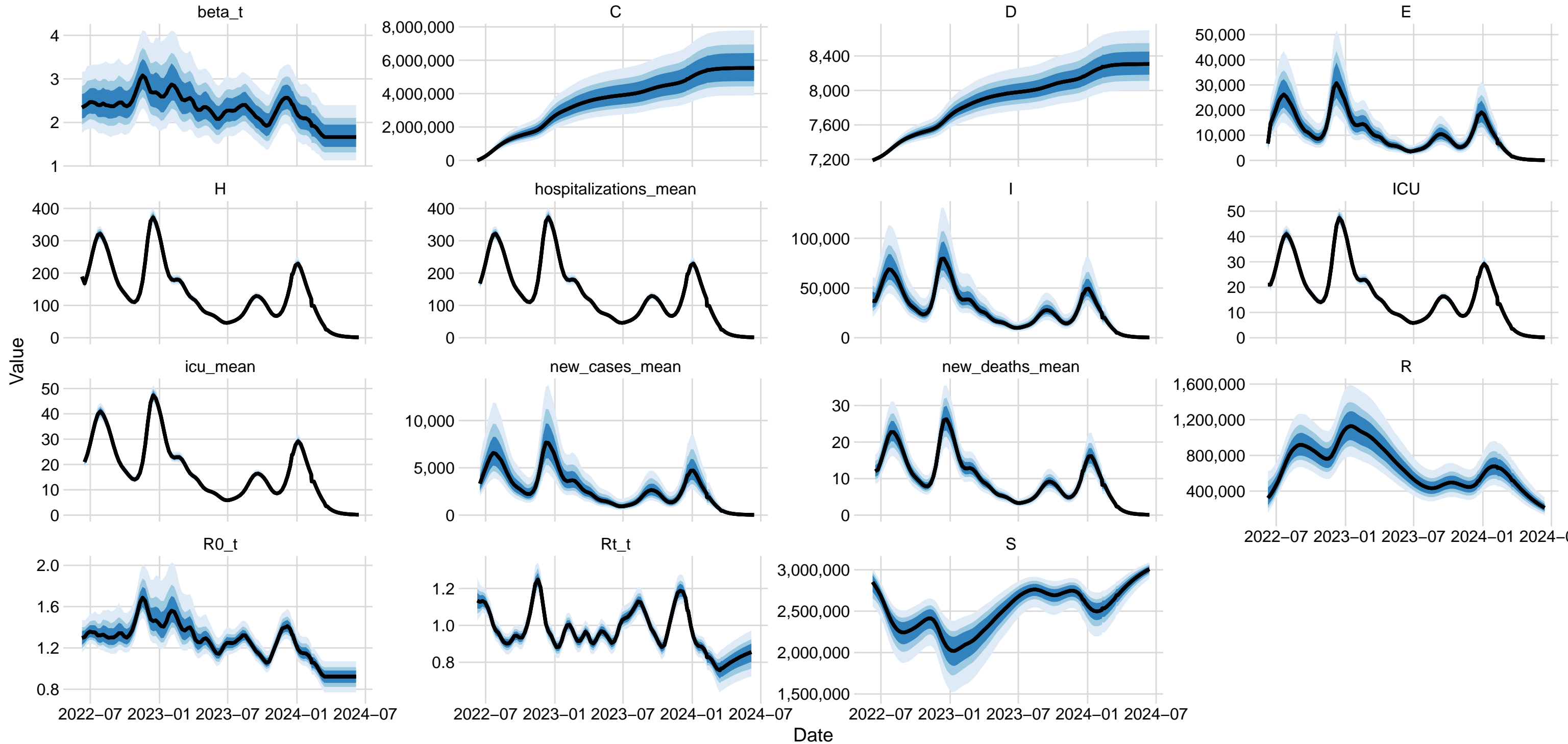
Data Through 2024-03-21



Credible Interval Width 50% 70% 90%

Orange County

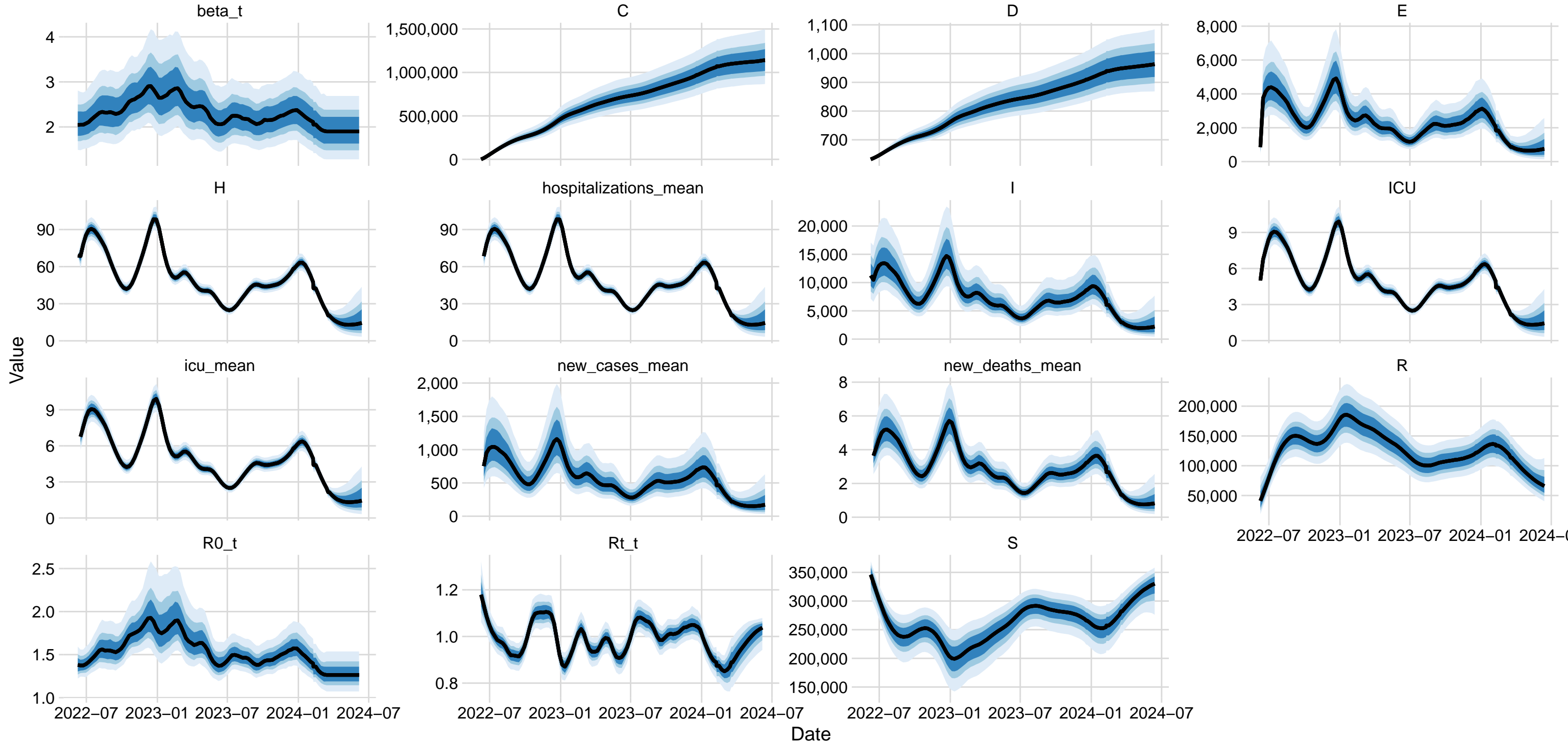
Data Through 2024-03-21



Credible Interval Width 50% 70% 90%

Placer County

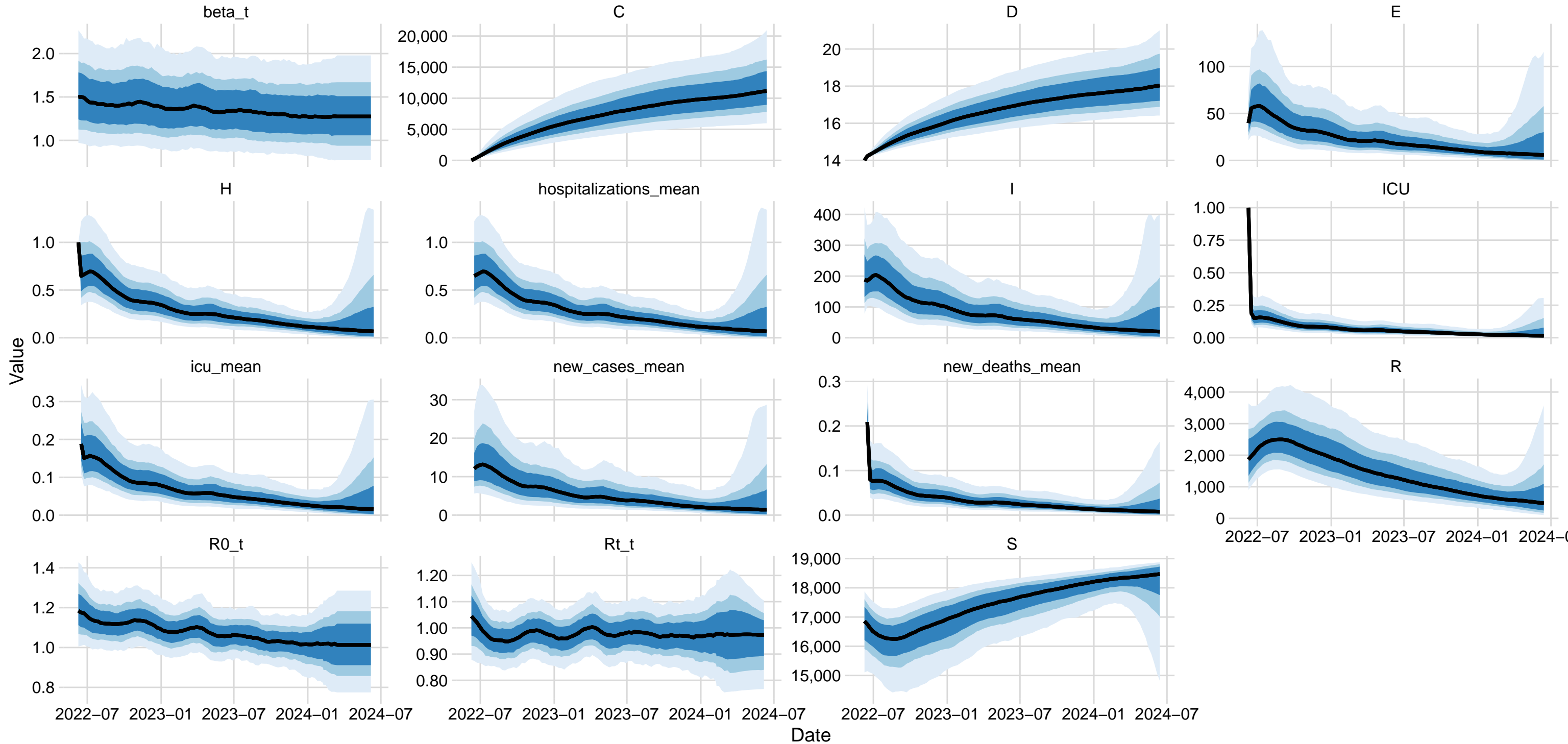
Data Through 2024-03-21



Credible Interval Width 50% 70% 90%

Plumas County

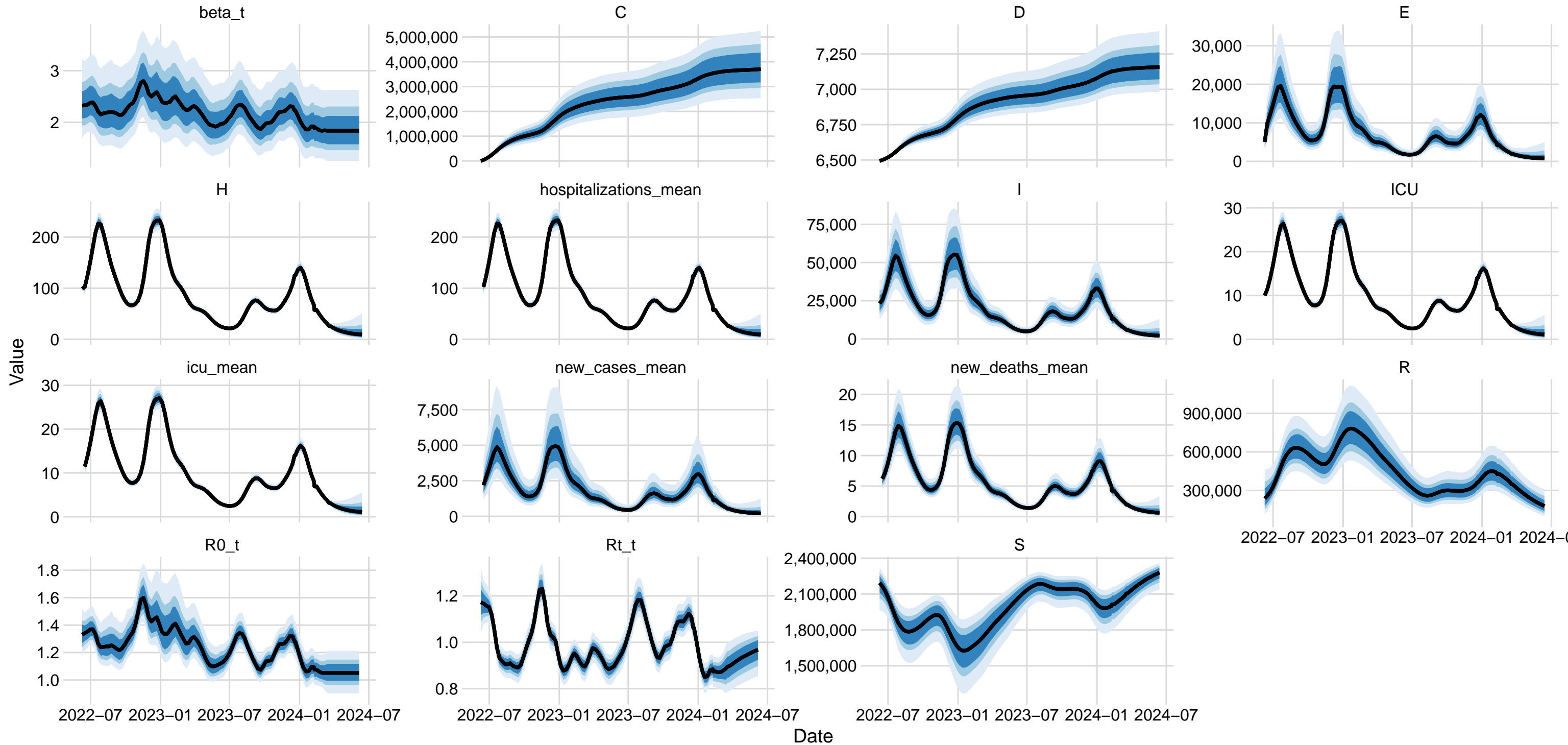
Data Through 2024-03-21



Credible Interval Width 50% 70% 90%

Riverside County

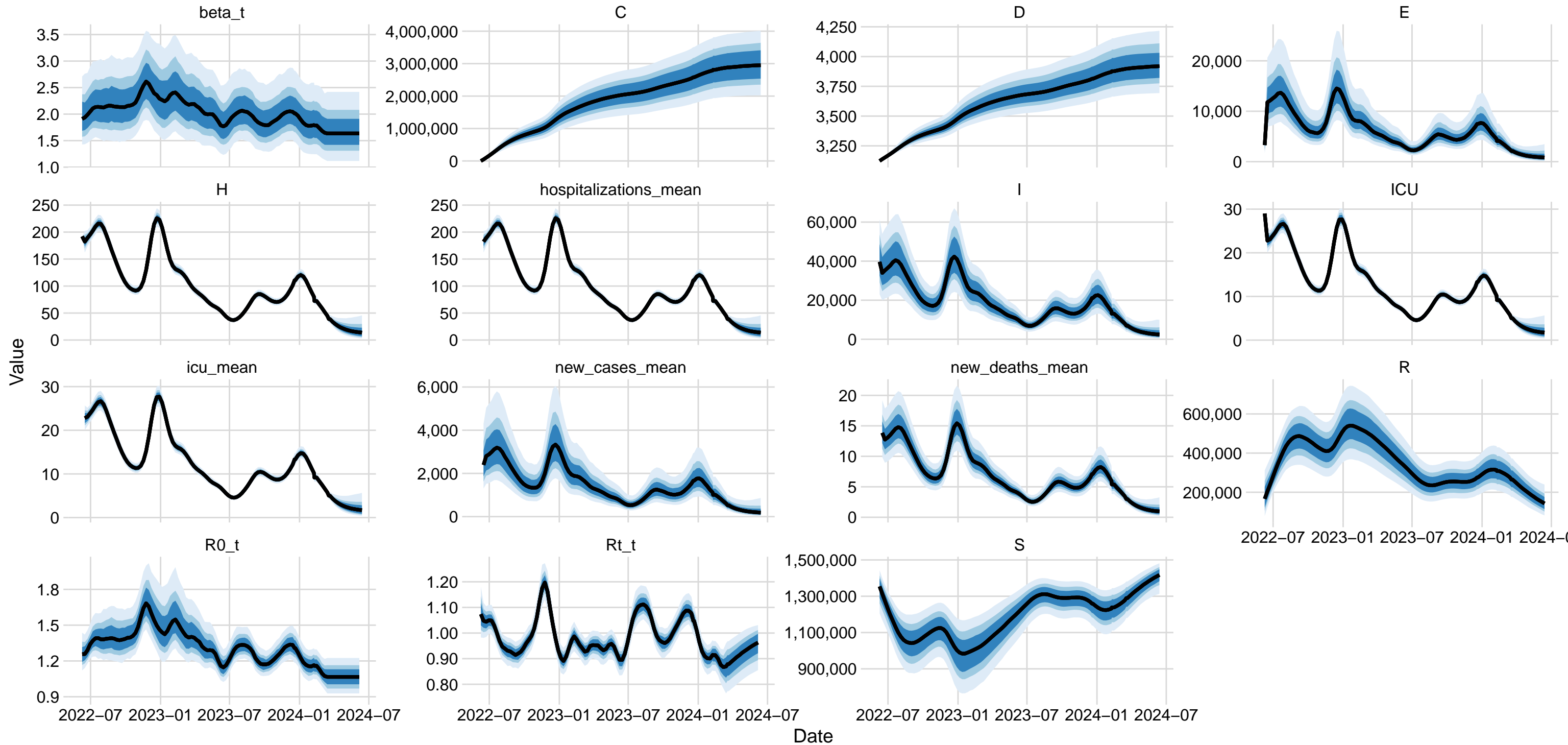
Data Through 2024-03-21



Credible Interval Width 50% 70% 90%

Sacramento County

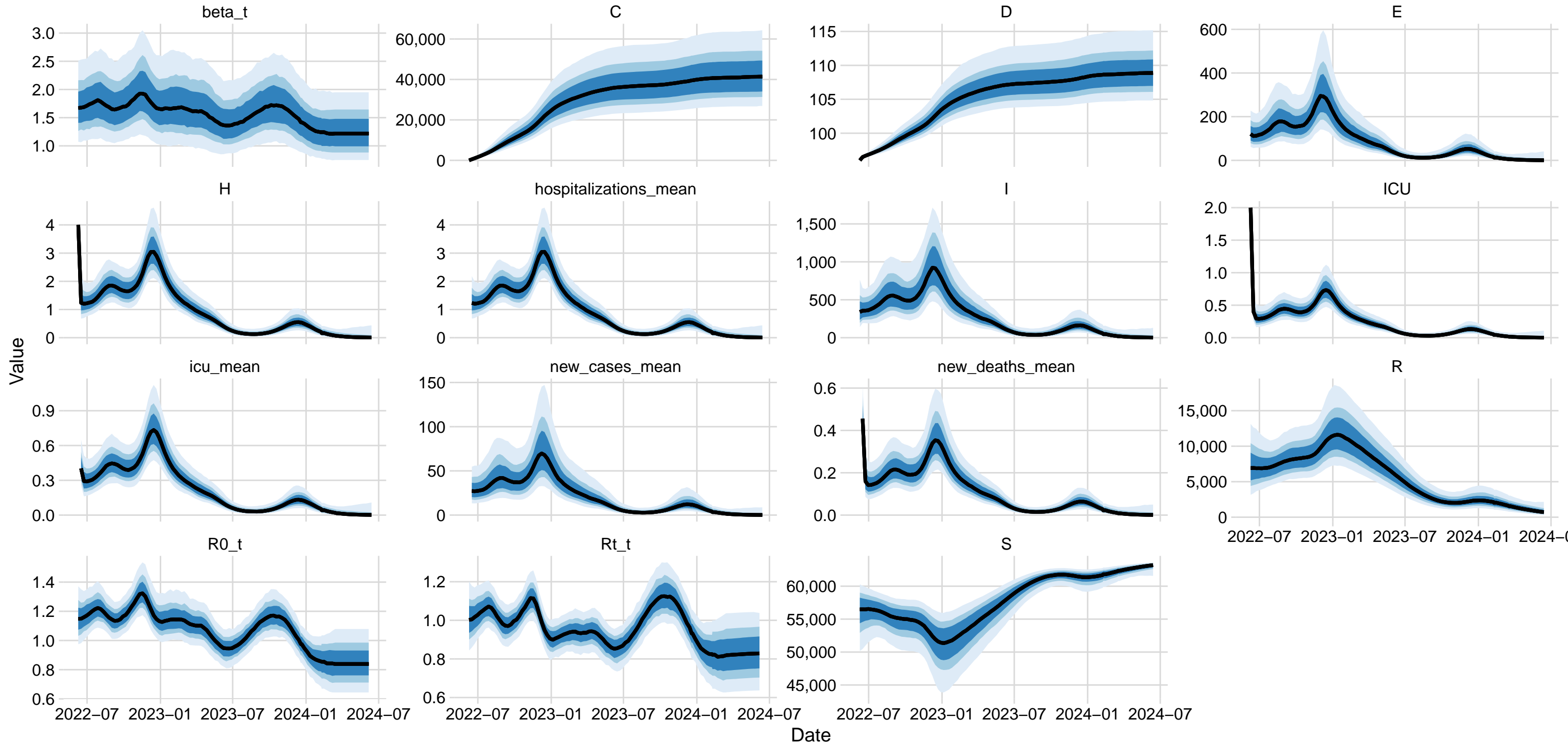
Data Through 2024-03-21



Credible Interval Width 50% 70% 90%

San Benito County

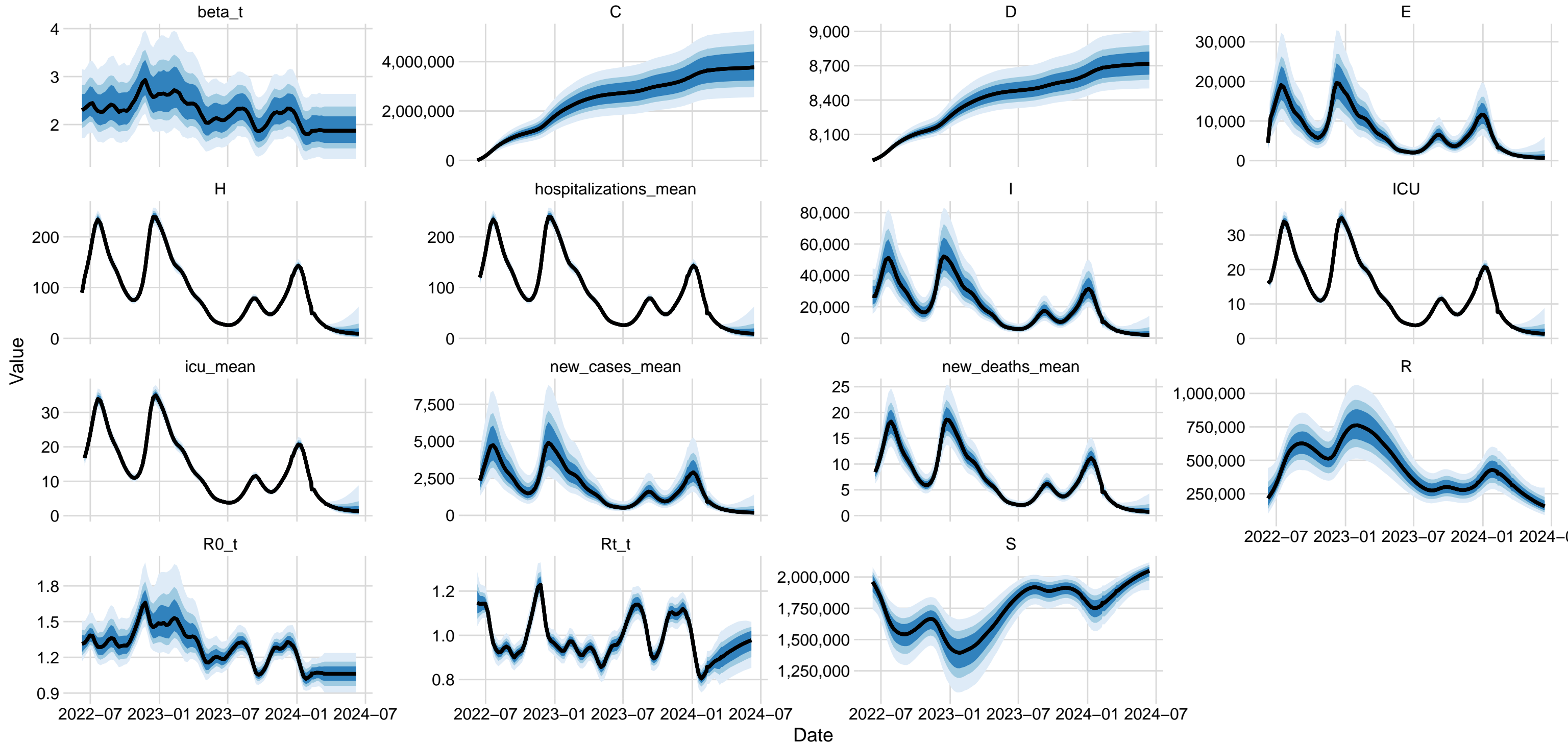
Data Through 2024-03-21



Credible Interval Width 50% 70% 90%

San Bernardino County

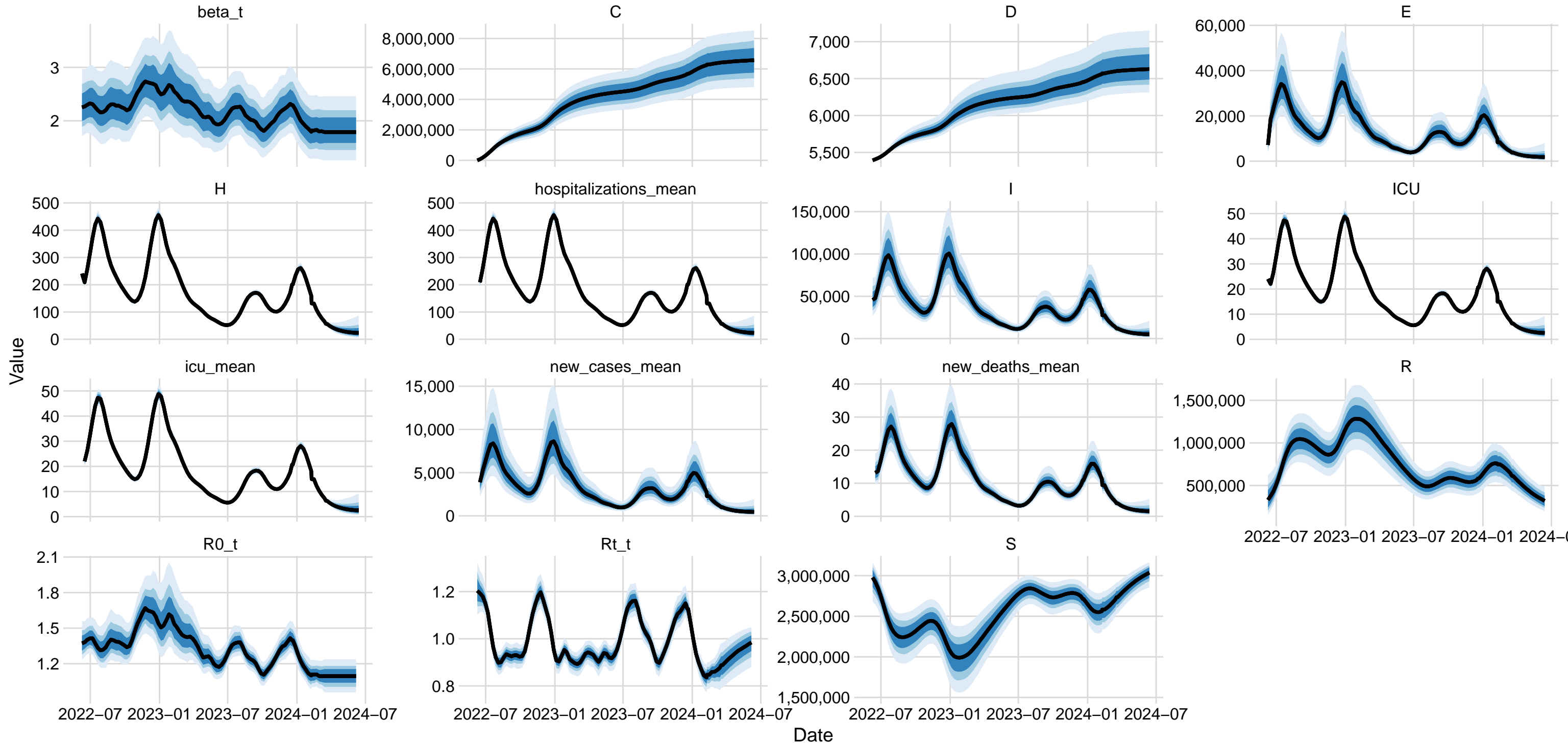
Data Through 2024-03-21



Credible Interval Width 50% 70% 90%

San Diego County

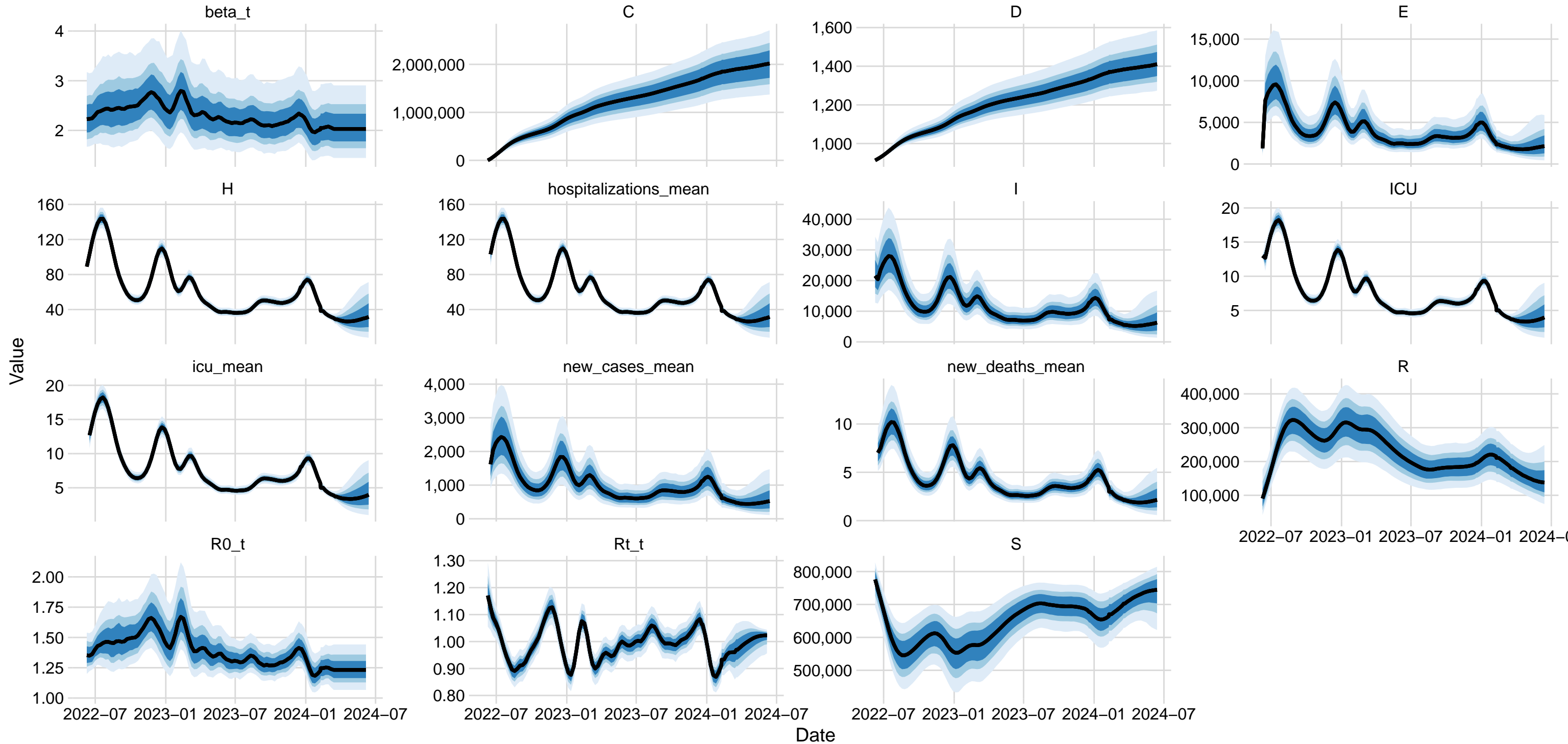
Data Through 2024-03-21



Credible Interval Width 50% 70% 90%

San Francisco County

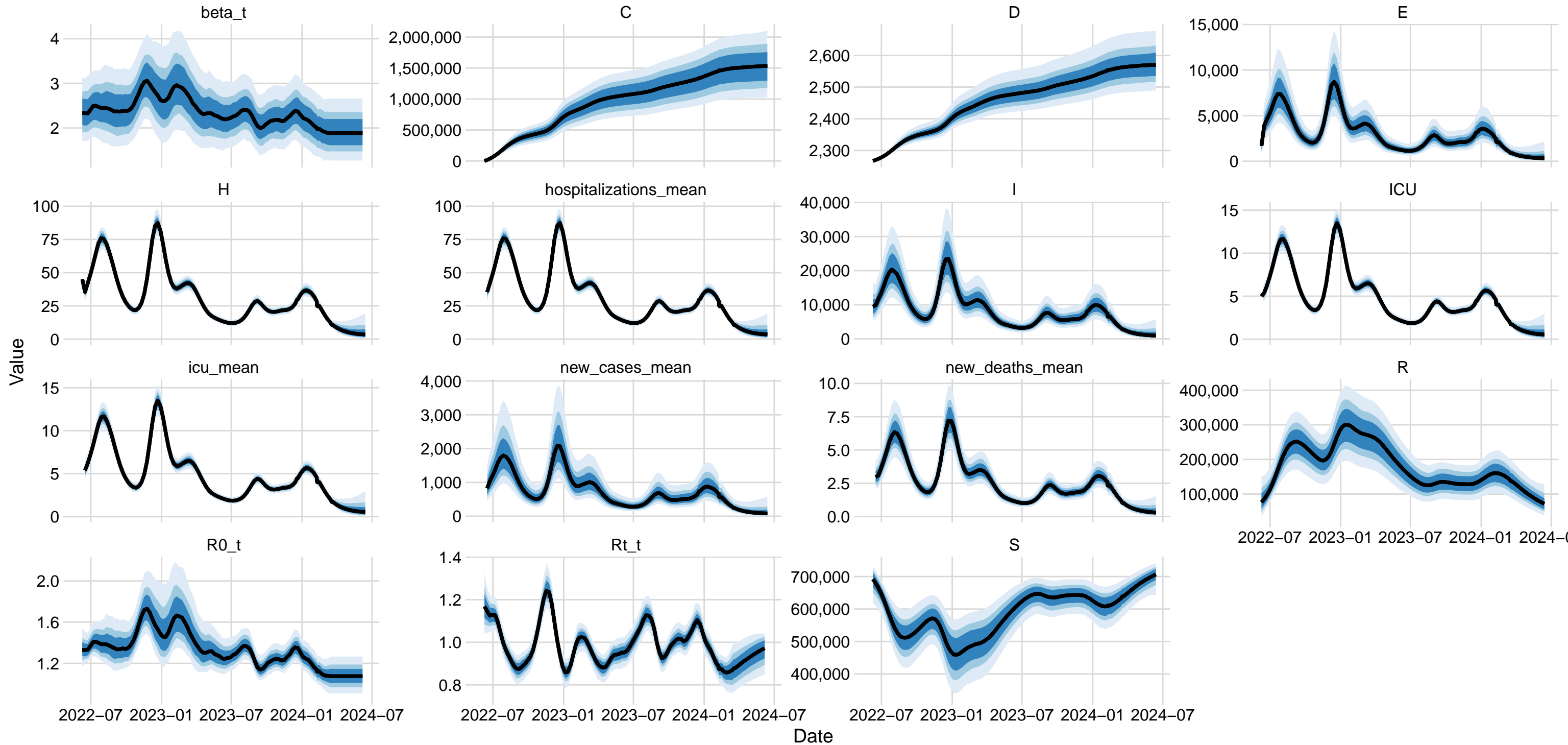
Data Through 2024-03-21



Credible Interval Width 50% 70% 90%

San Joaquin County

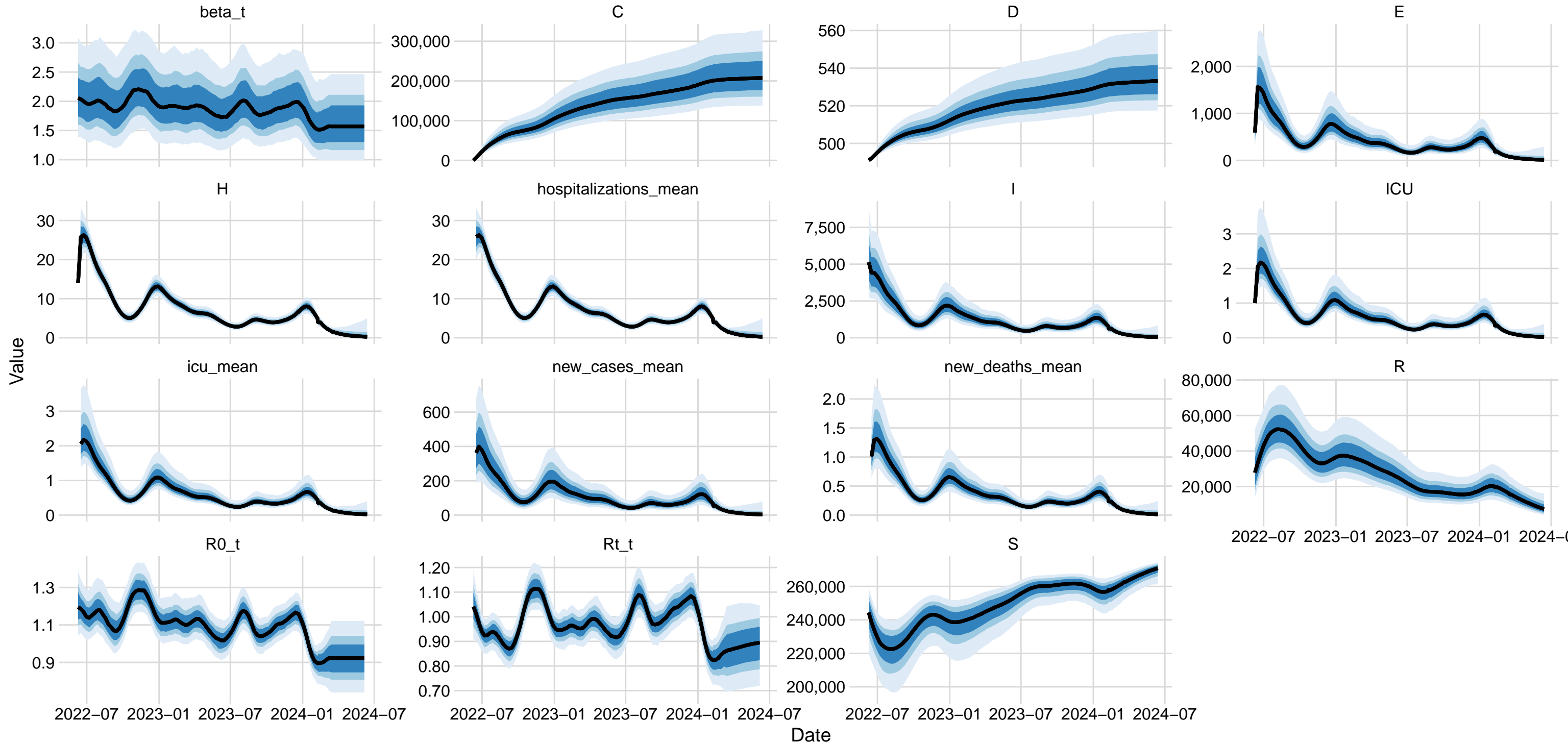
Data Through 2024-03-21



Credible Interval Width 50% 70% 90%

San Luis Obispo County

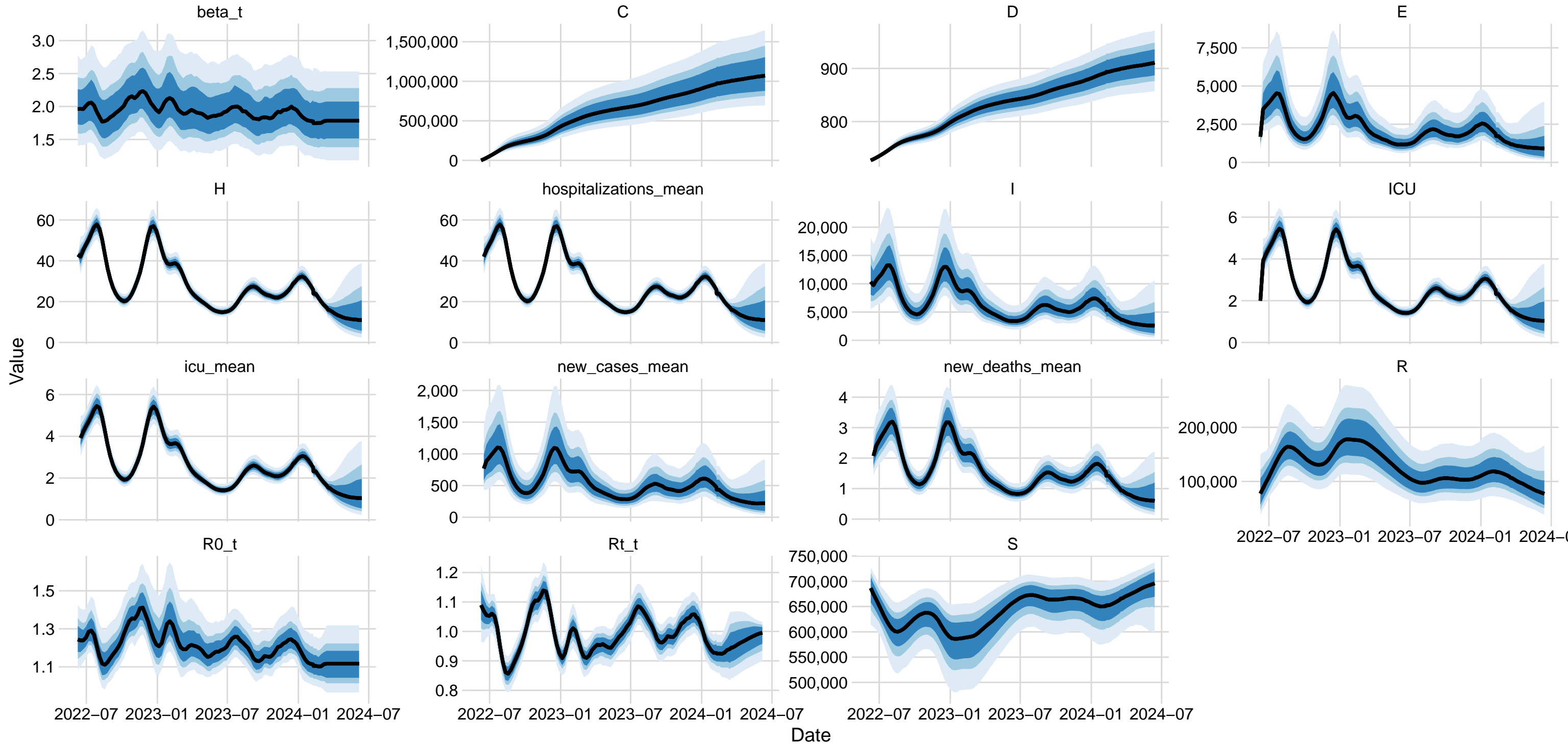
Data Through 2024-03-21



Credible Interval Width 50% 70% 90%

San Mateo County

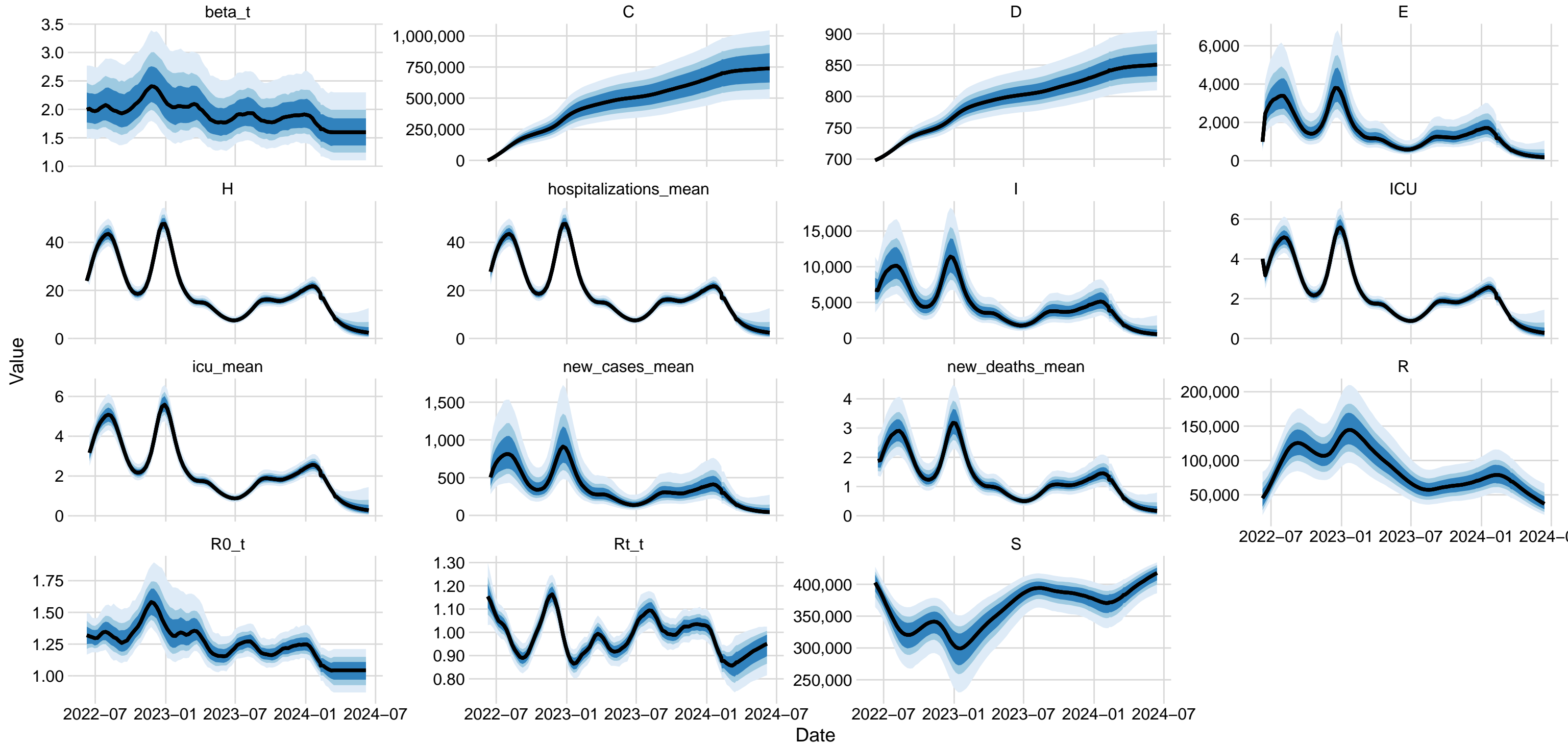
Data Through 2024-03-21



Credible Interval Width 50% 70% 90%

Santa Barbara County

Data Through 2024-03-21

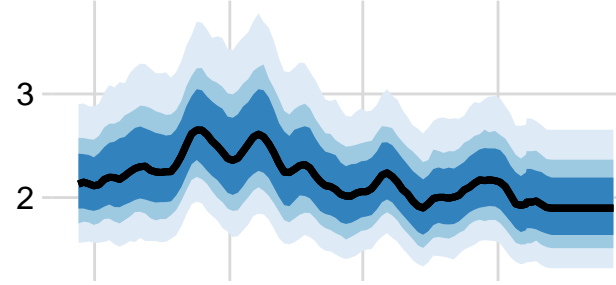


Credible Interval Width 50% 70% 90%

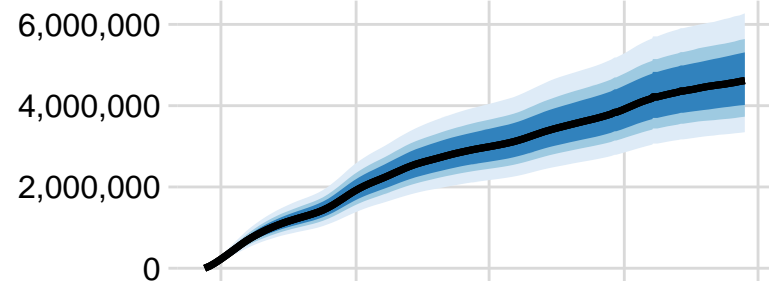
Santa Clara County

Data Through 2024-03-21

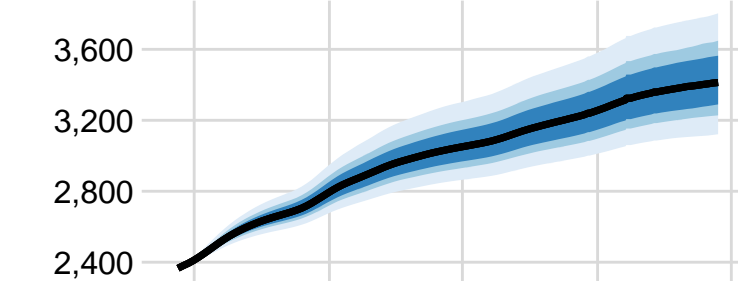
beta_t



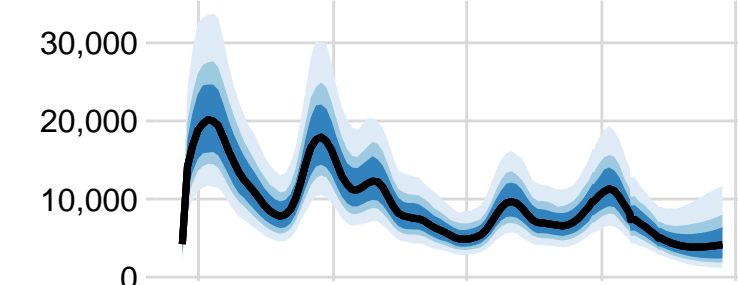
C



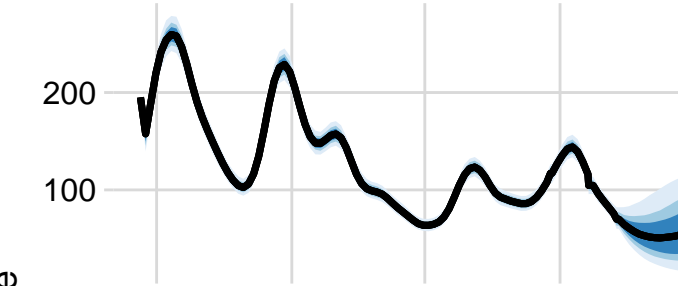
D



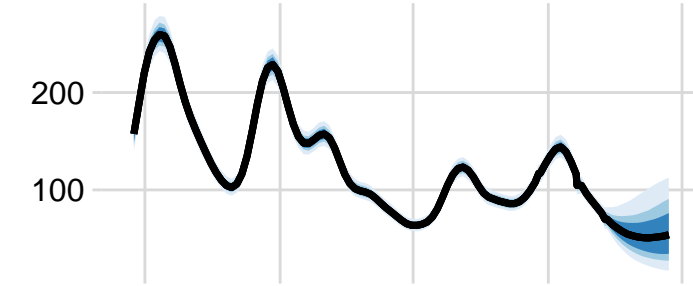
E



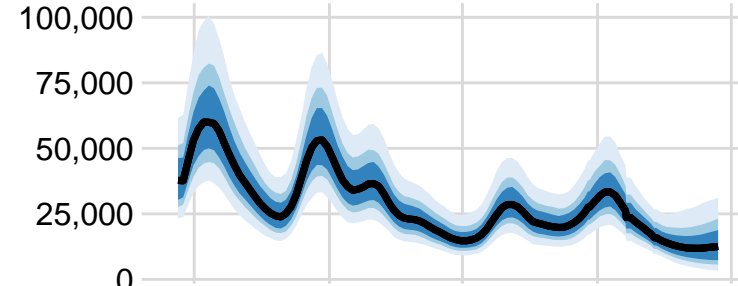
H



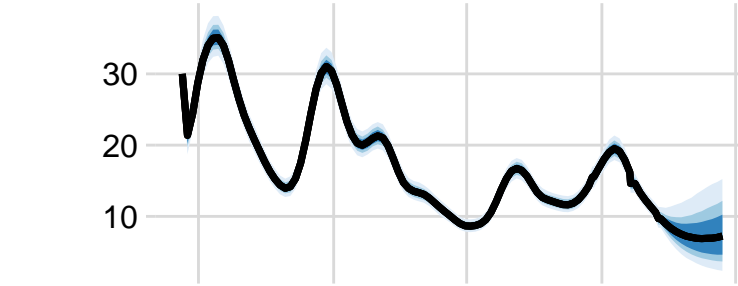
hospitalizations_mean



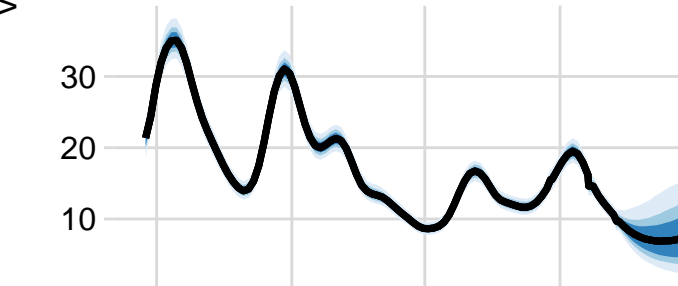
I



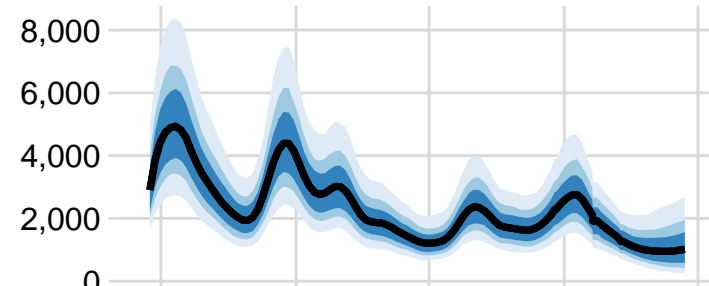
ICU



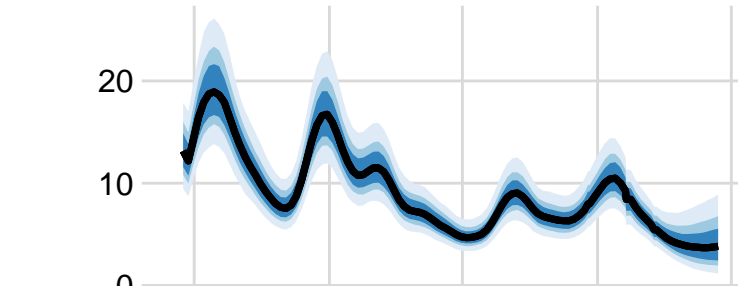
icu_mean



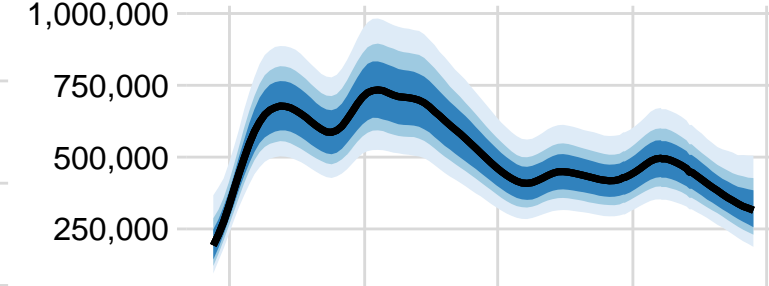
new_cases_mean



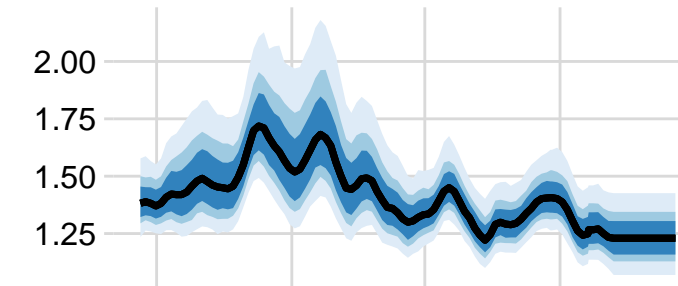
new_deaths_mean



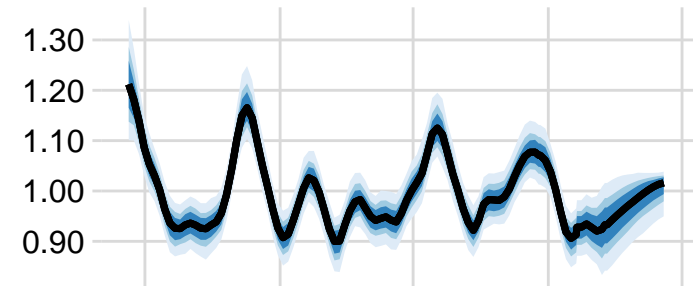
R



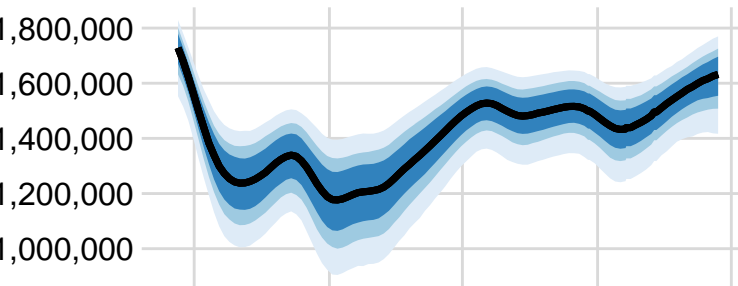
R0_t



Rt_t



S



2022-07 2023-01 2023-07 2024-01 2024-07

2022-07 2023-01 2023-07 2024-01 2024-07

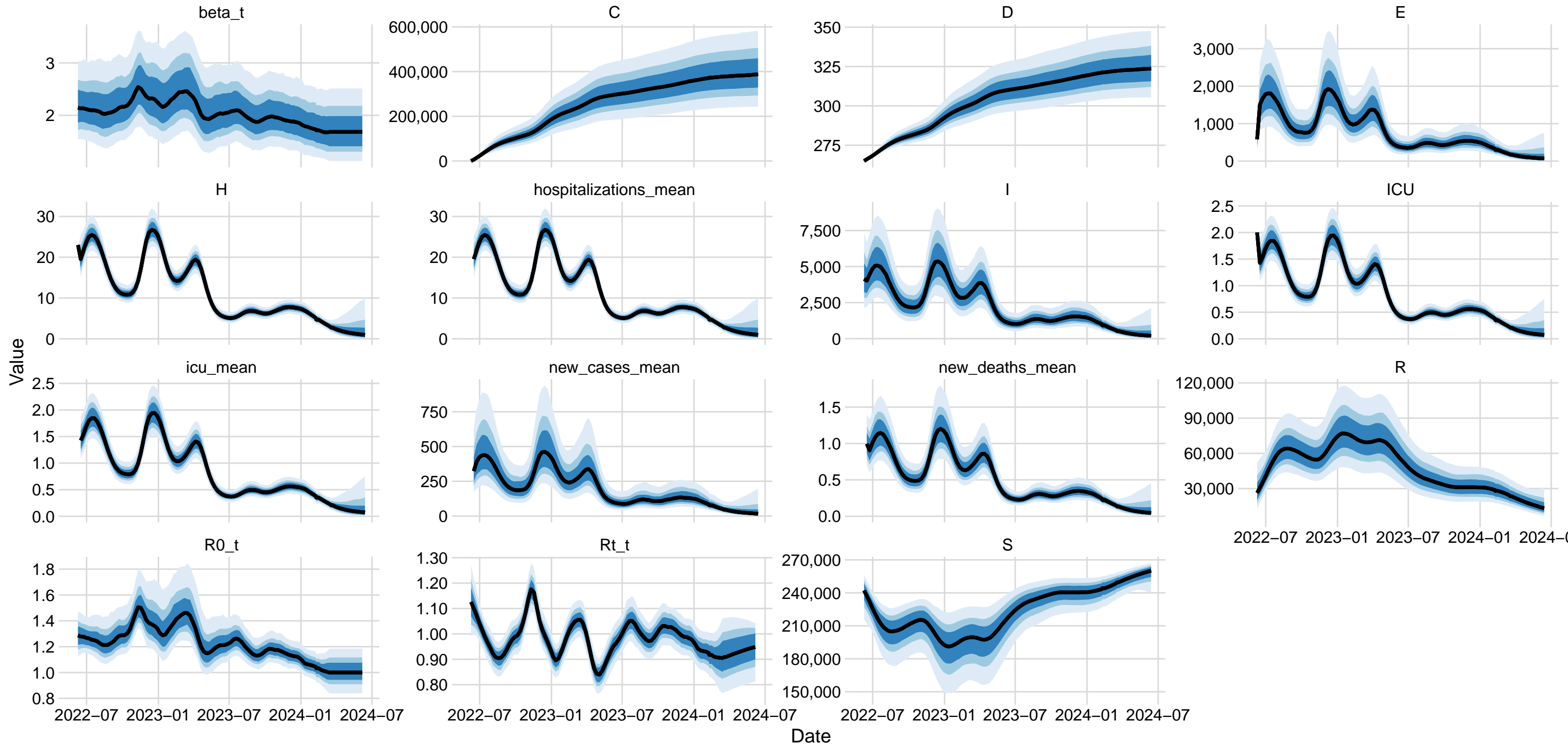
2022-07 2023-01 2023-07 2024-01 2024-07

Date

Credible Interval Width 50% 70% 90%

Santa Cruz County

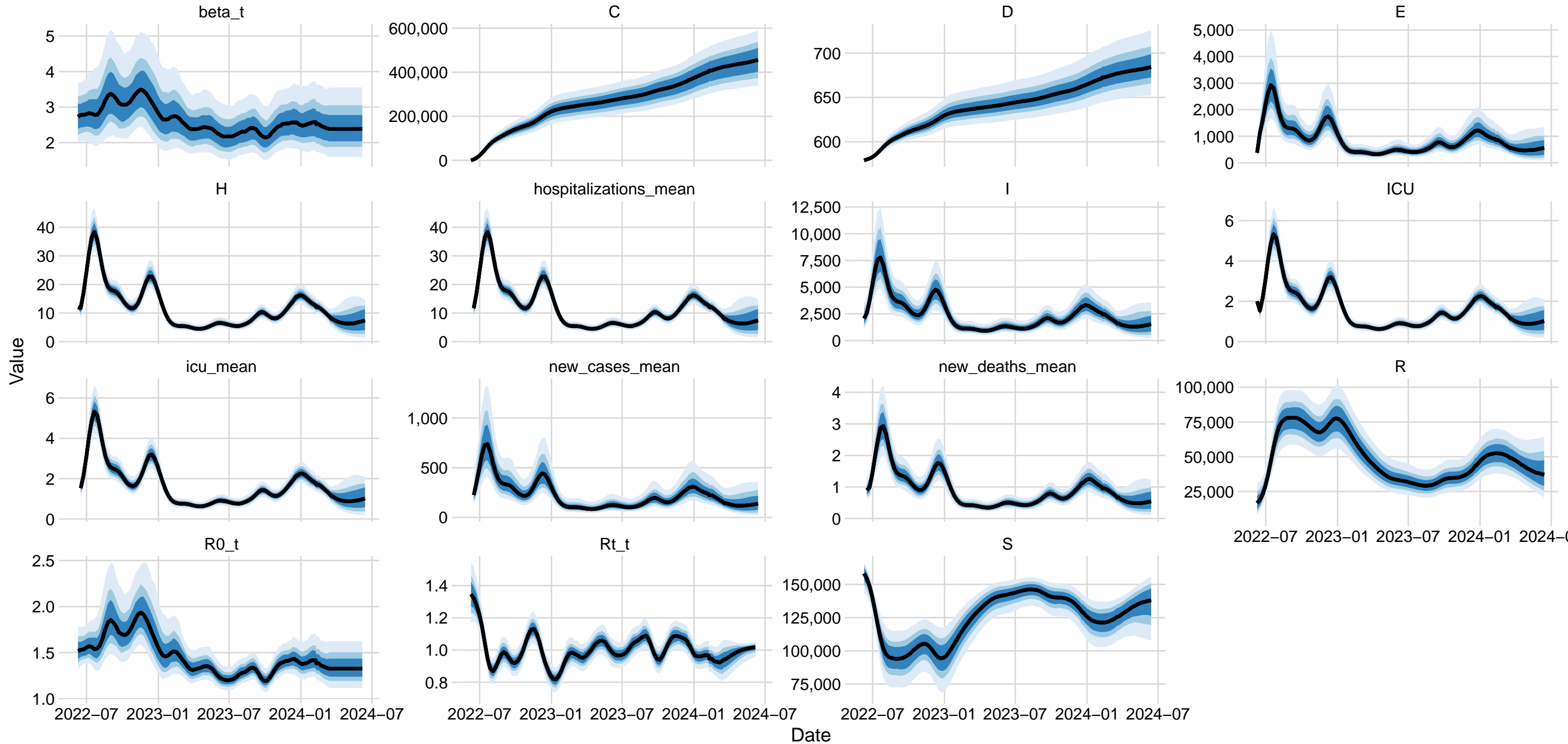
Data Through 2024-03-21



Credible Interval Width 50% 70% 90%

Shasta County

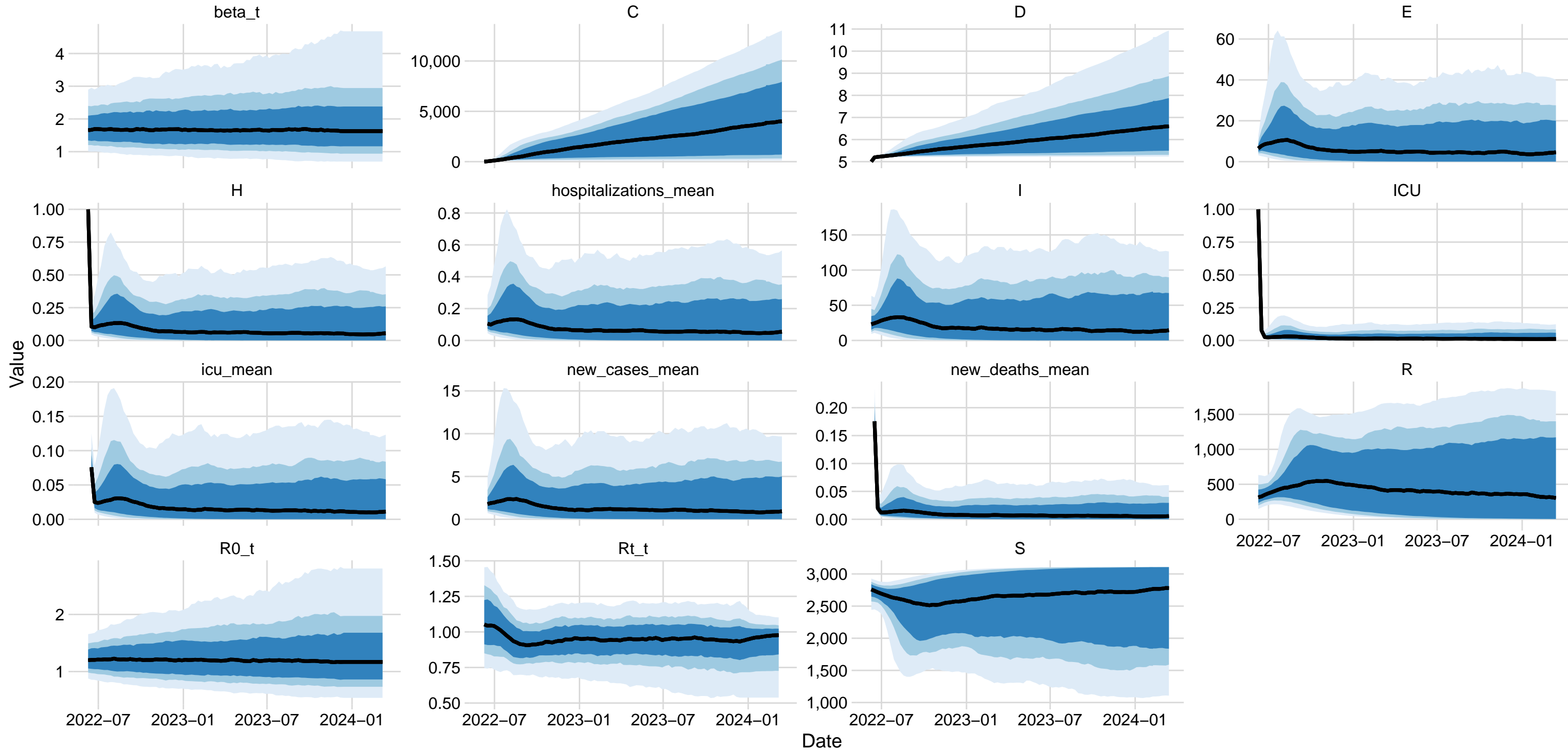
Data Through 2024-03-21



Credible Interval Width 50% 70% 90%

Sierra County

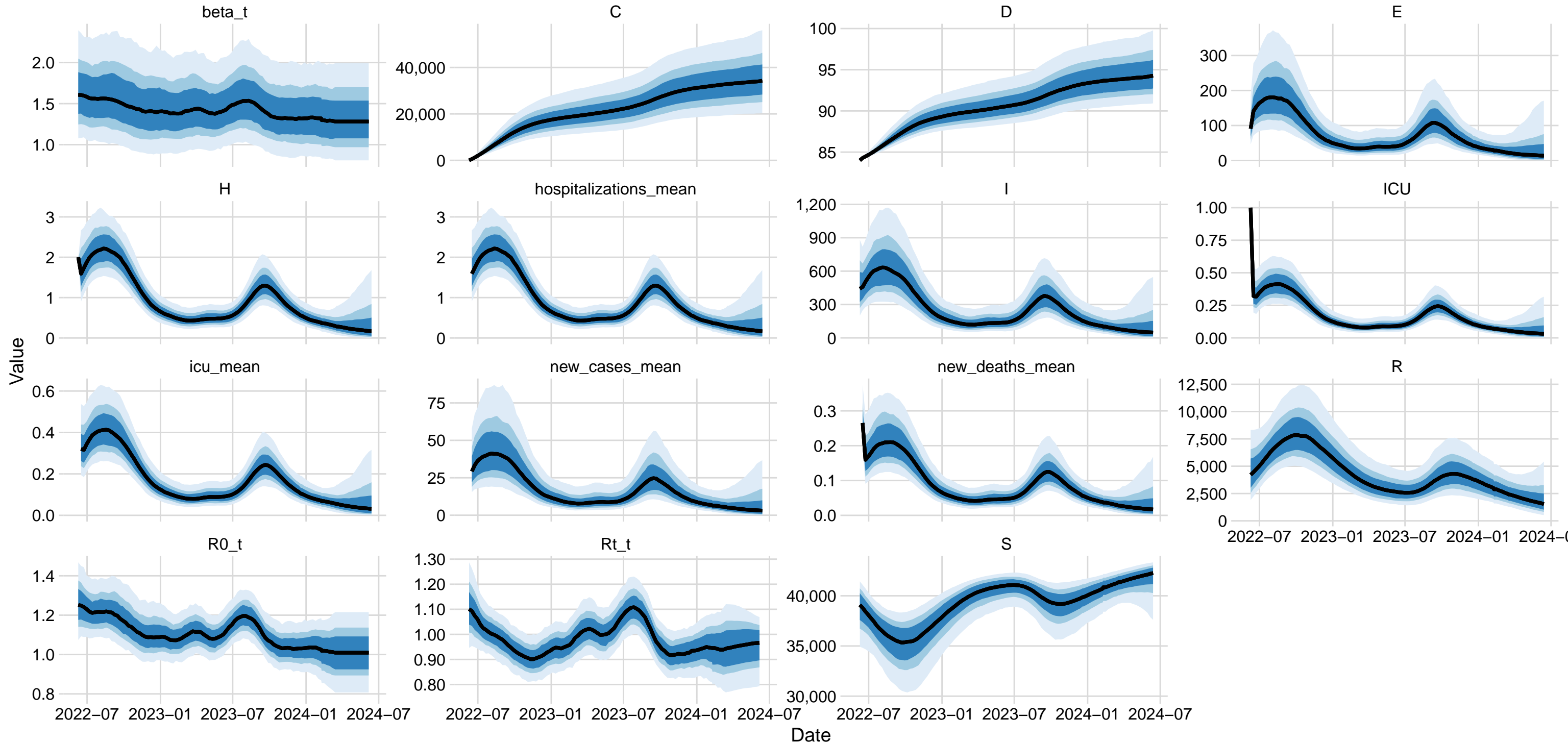
Data Through 2024-03-21



Credible Interval Width 50% 70% 90%

Siskiyou County

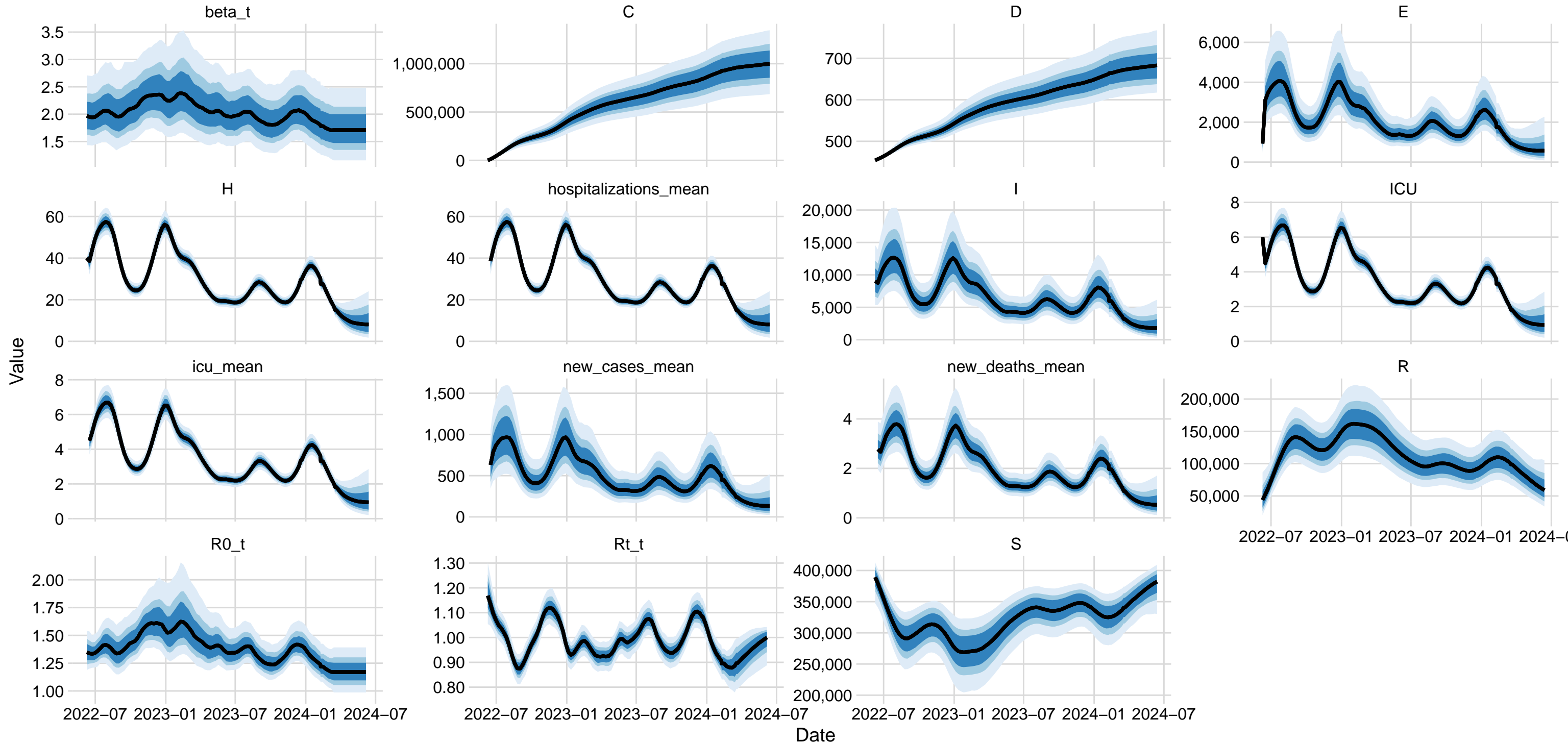
Data Through 2024-03-21



Credible Interval Width 50% 70% 90%

Solano County

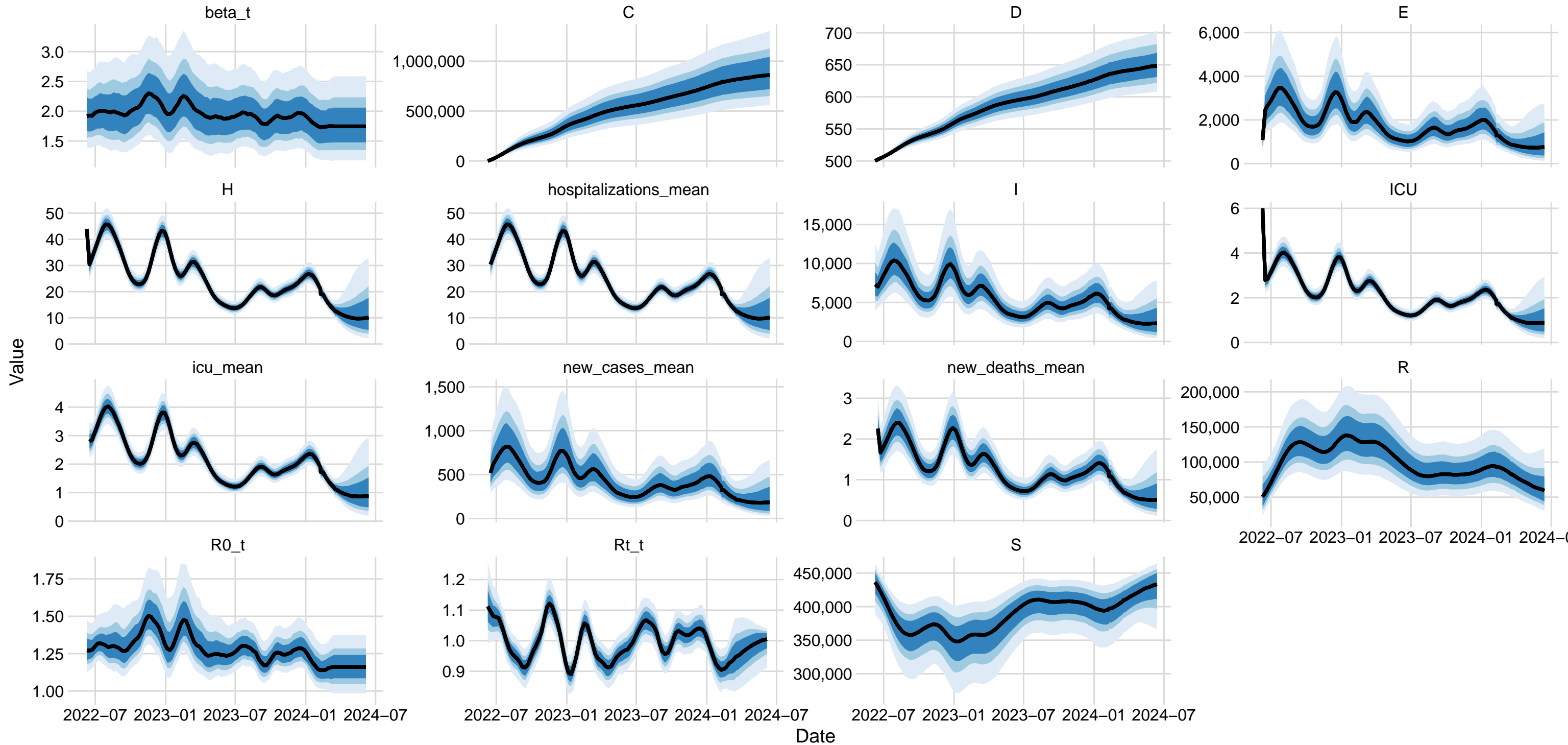
Data Through 2024-03-21



Credible Interval Width 50% 70% 90%

Sonoma County

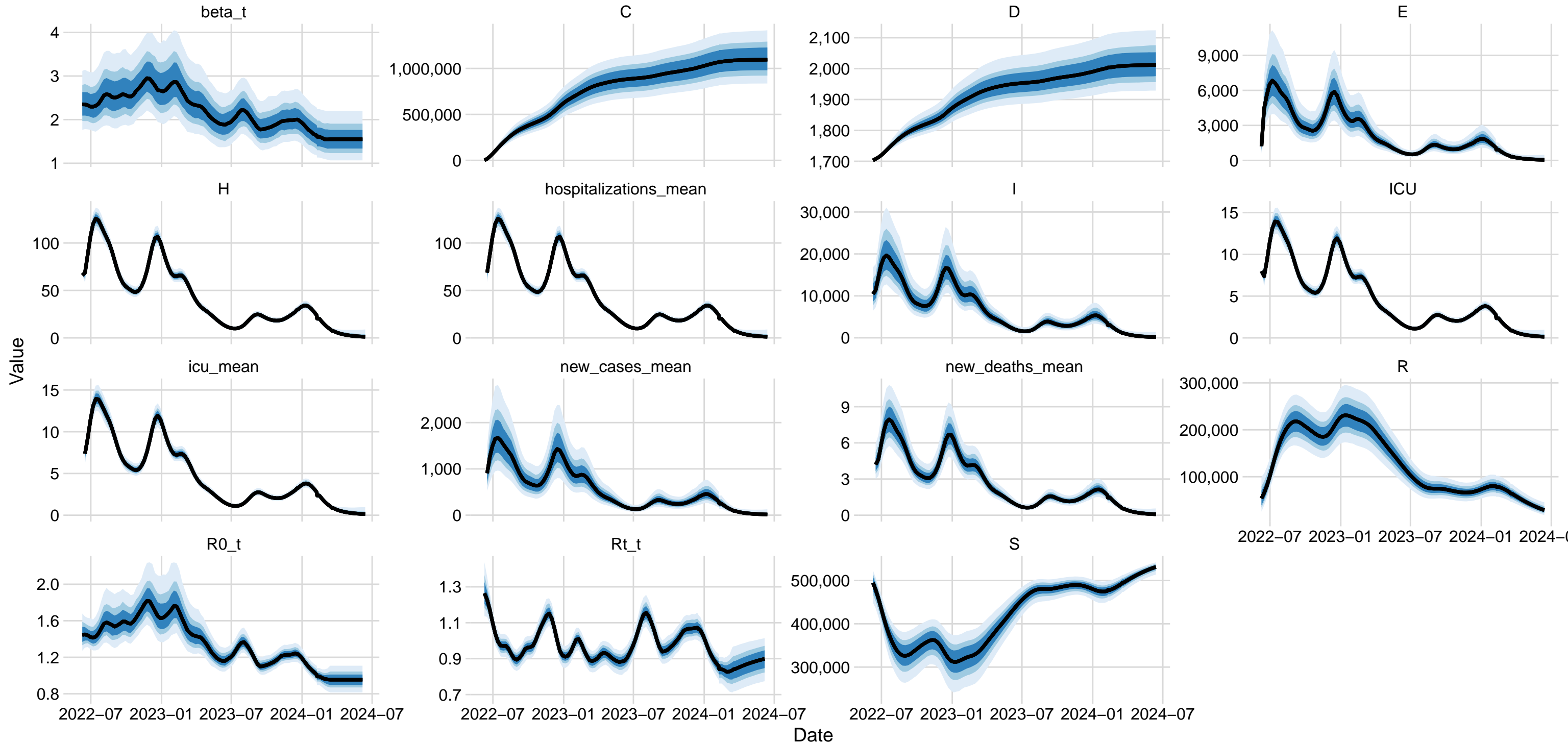
Data Through 2024-03-21



Credible Interval Width 50% 70% 90%

Stanislaus County

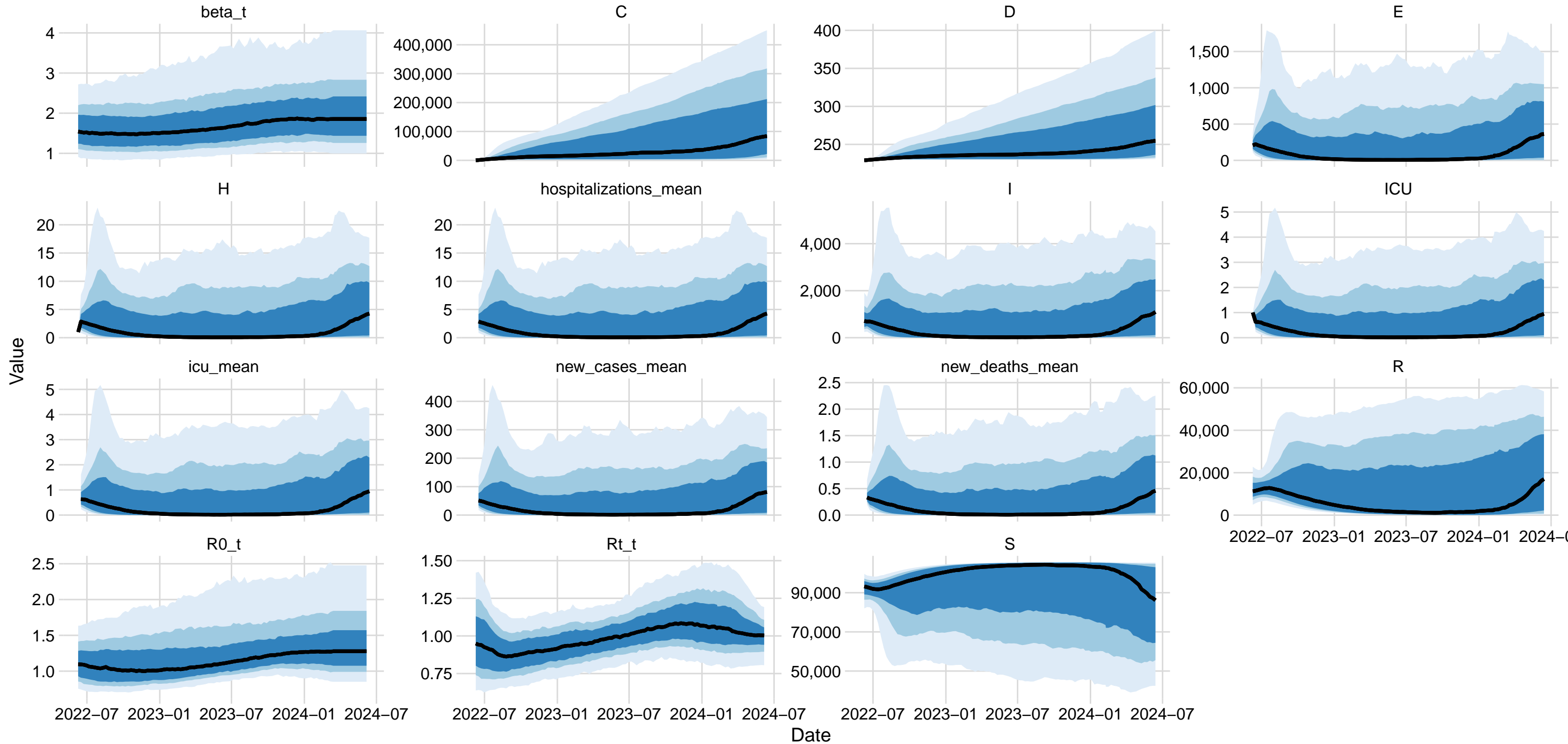
Data Through 2024-03-21



Credible Interval Width 50% 70% 90%

Sutter County

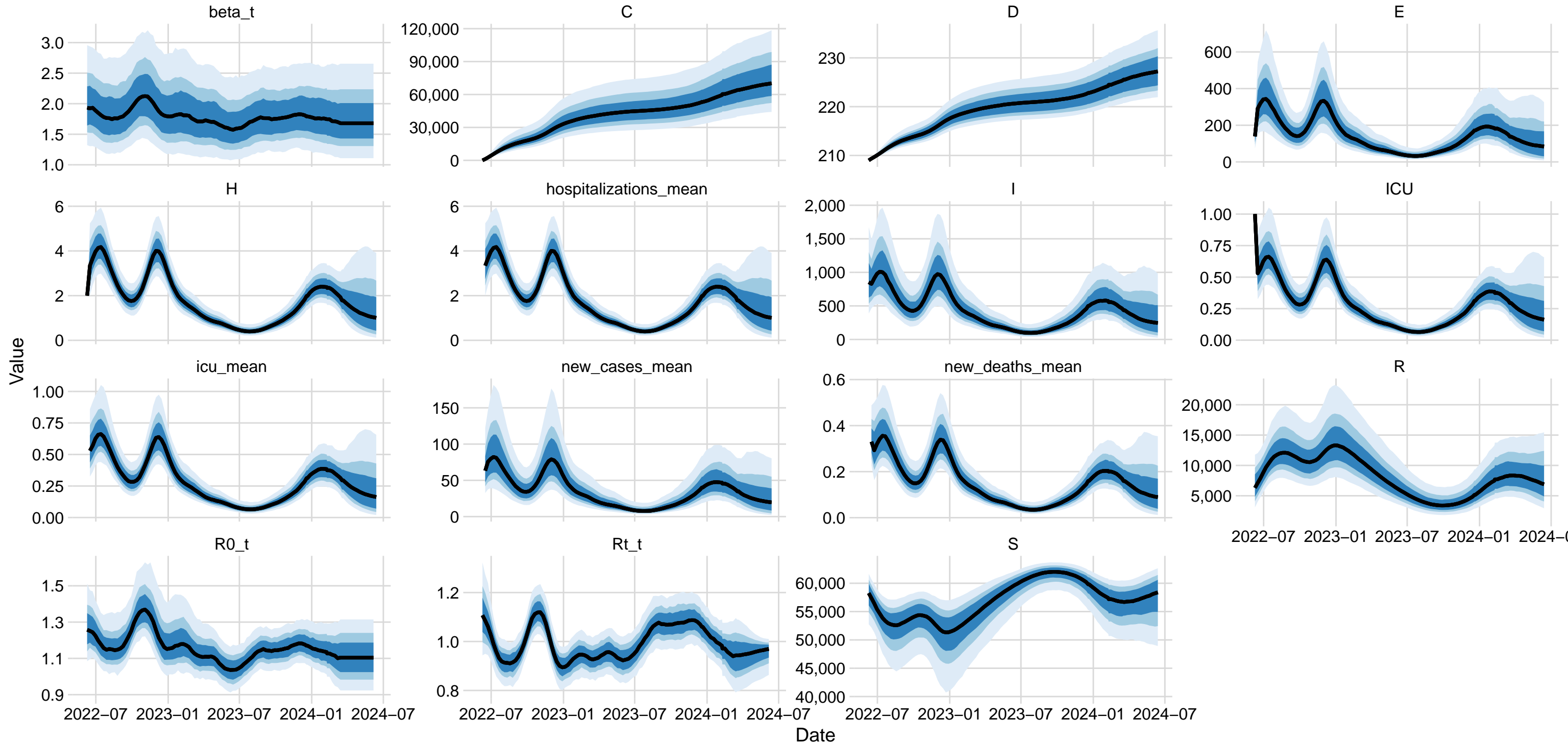
Data Through 2024-03-21



Credible Interval Width 50% 70% 90%

Tehama County

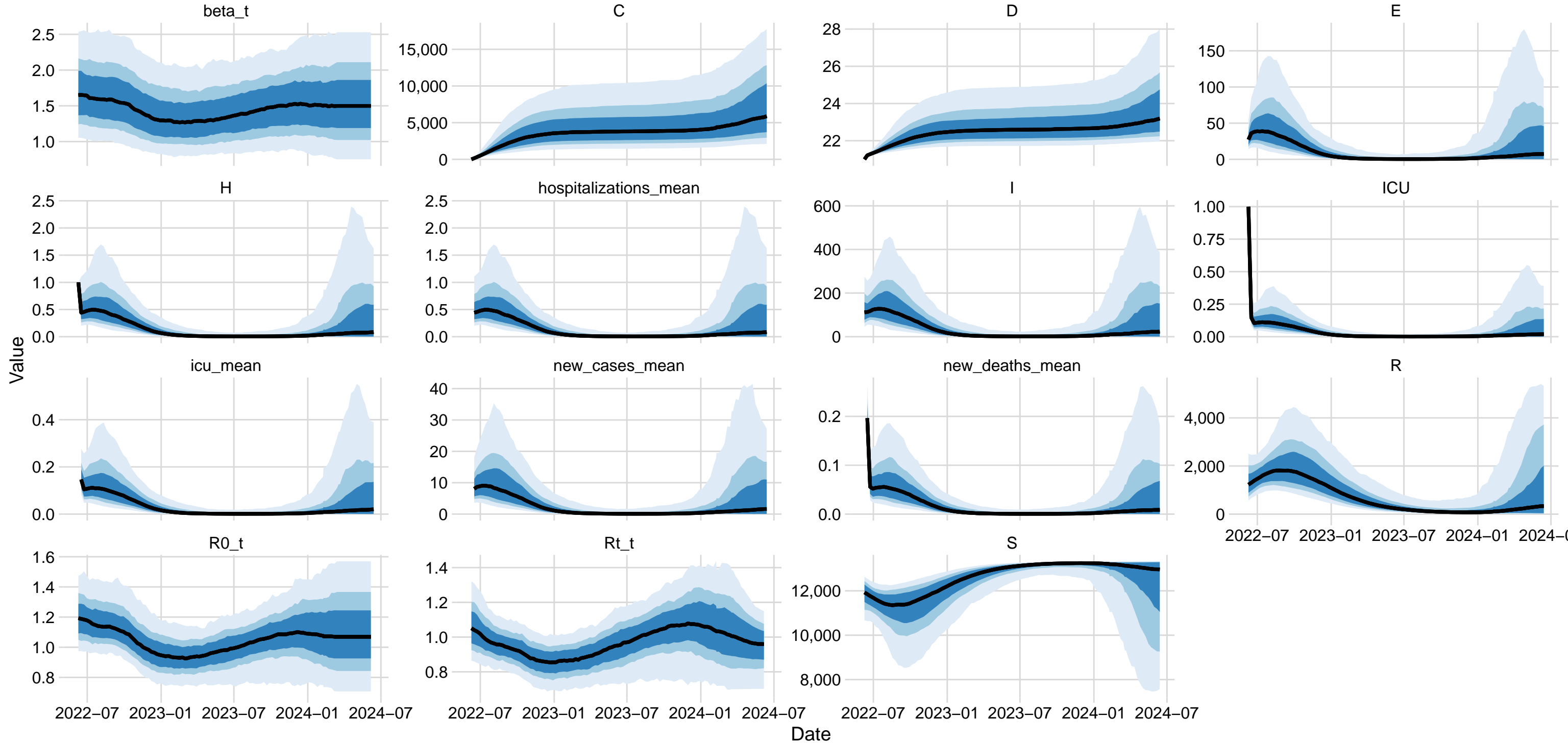
Data Through 2024-03-21



Credible Interval Width 50% 70% 90%

Trinity County

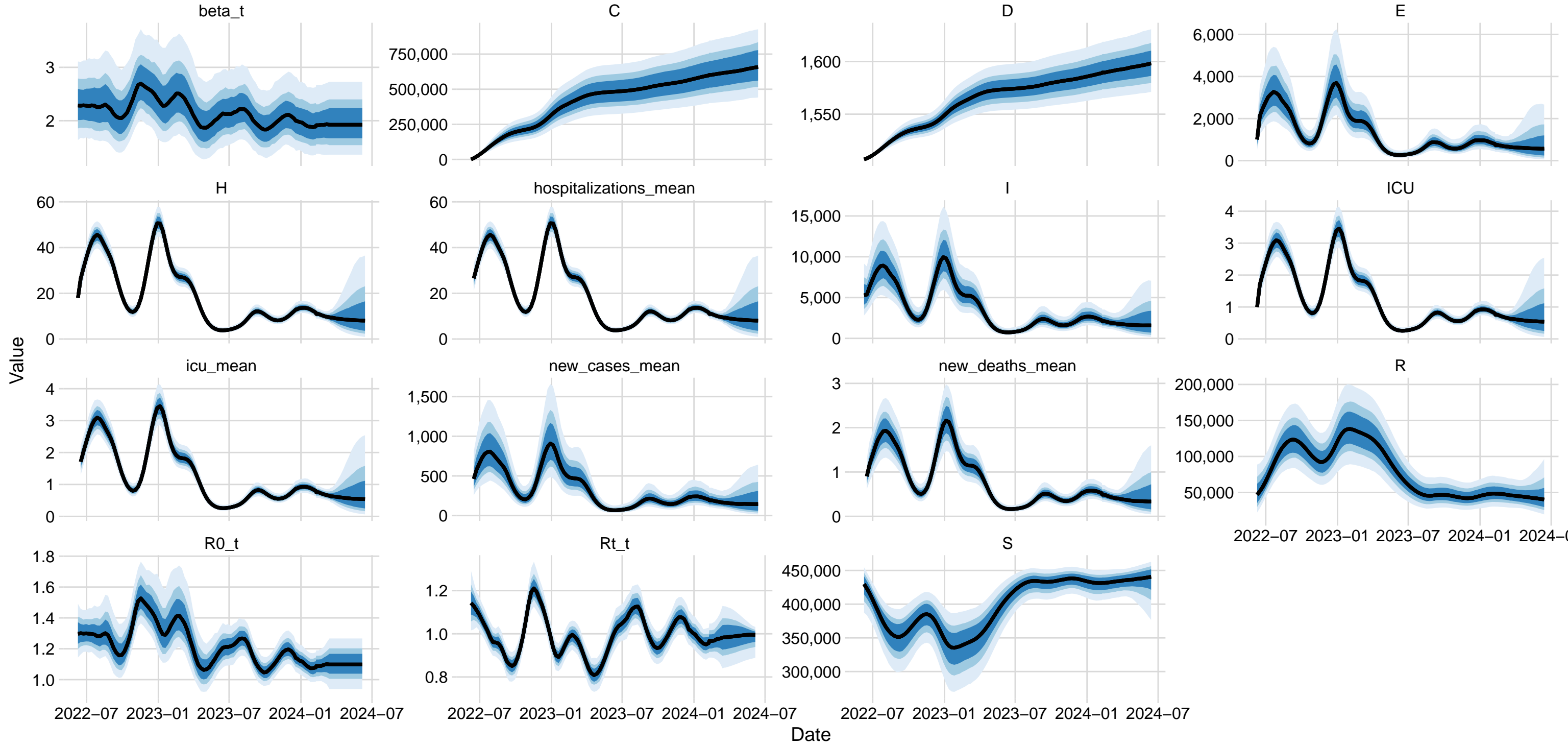
Data Through 2024-03-21



Credible Interval Width 50% 70% 90%

Tulare County

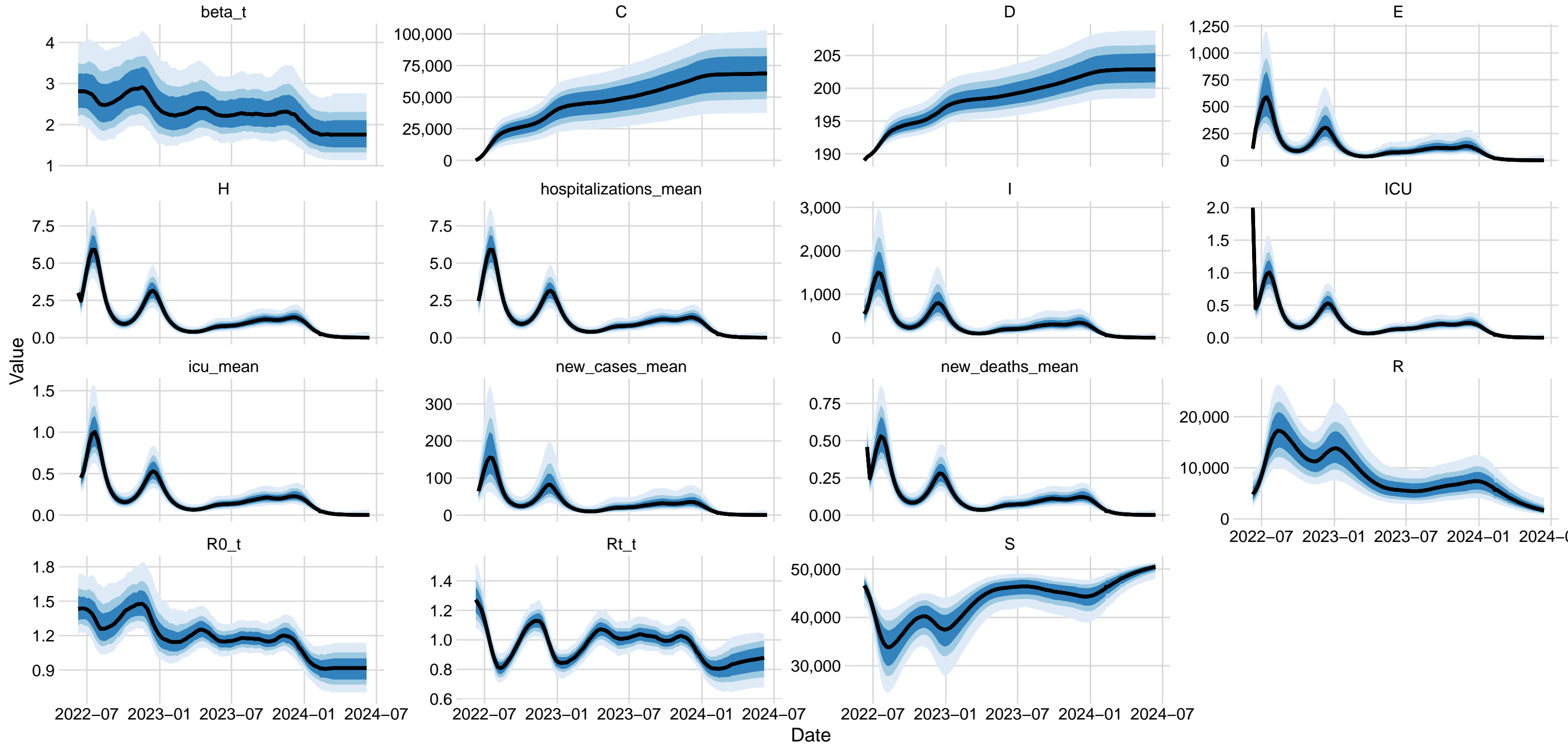
Data Through 2024-03-21



Credible Interval Width 50% 70% 90%

Tuolumne County

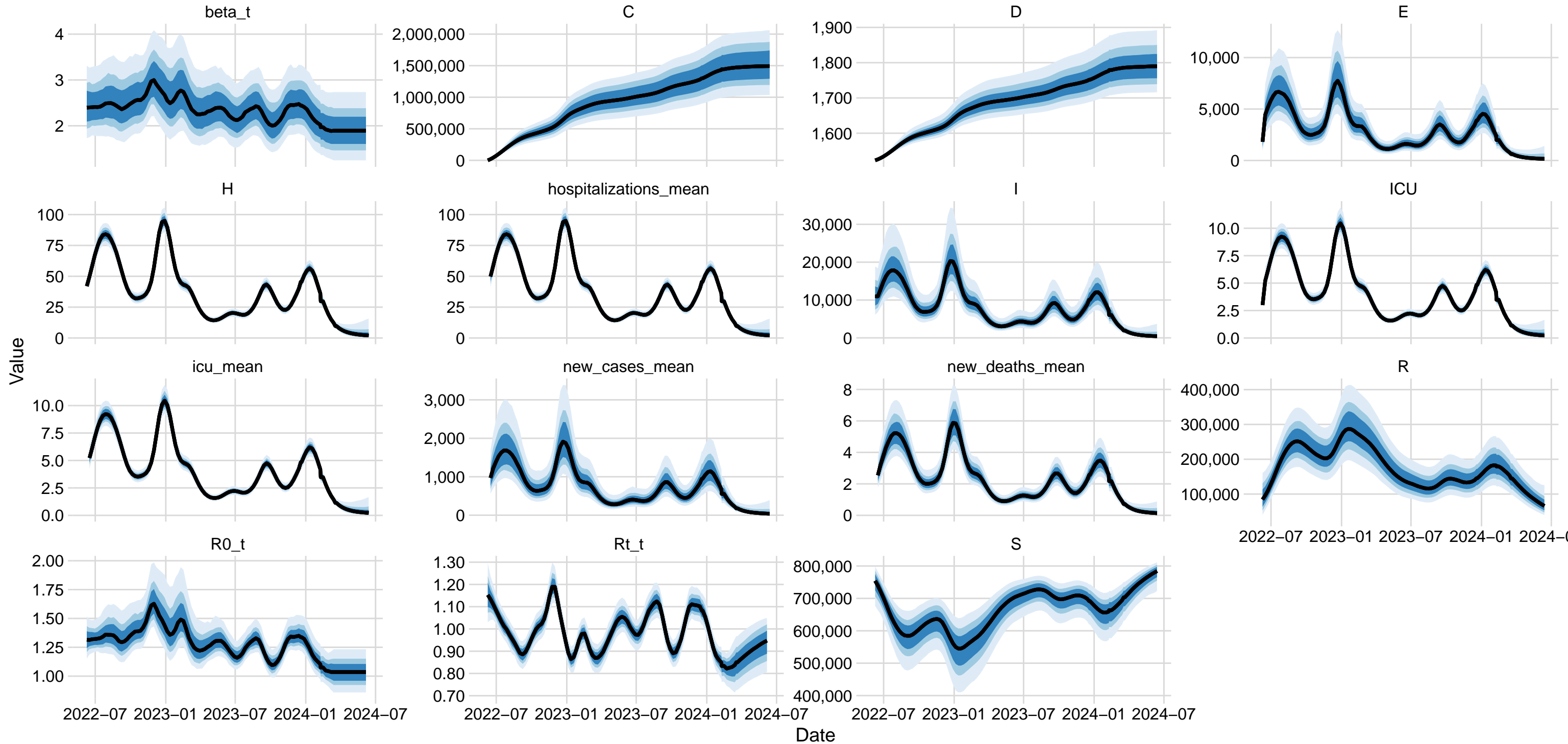
Data Through 2024-03-21



Credible Interval Width 50% 70% 90%

Ventura County

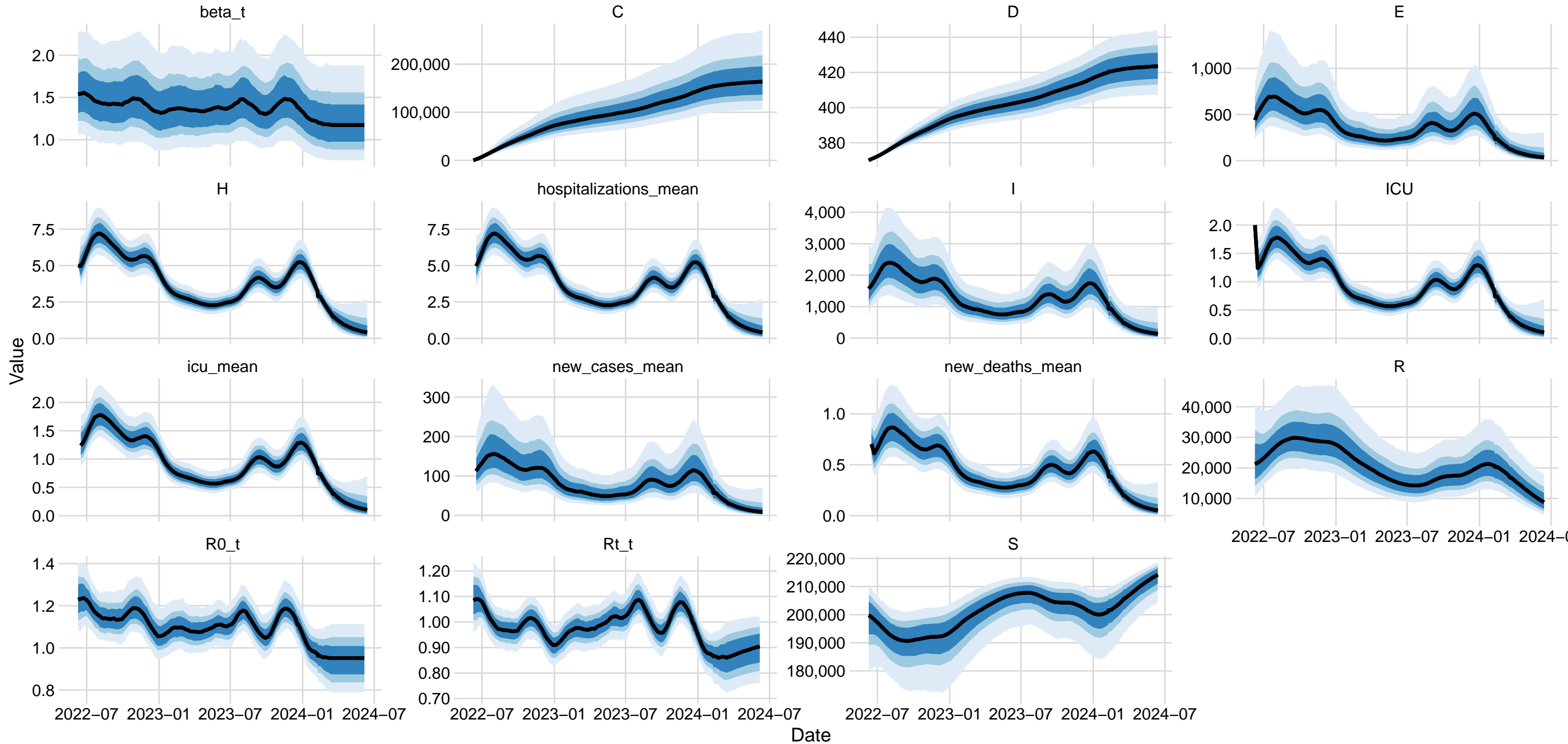
Data Through 2024-03-21



Credible Interval Width 50% 70% 90%

Yolo County

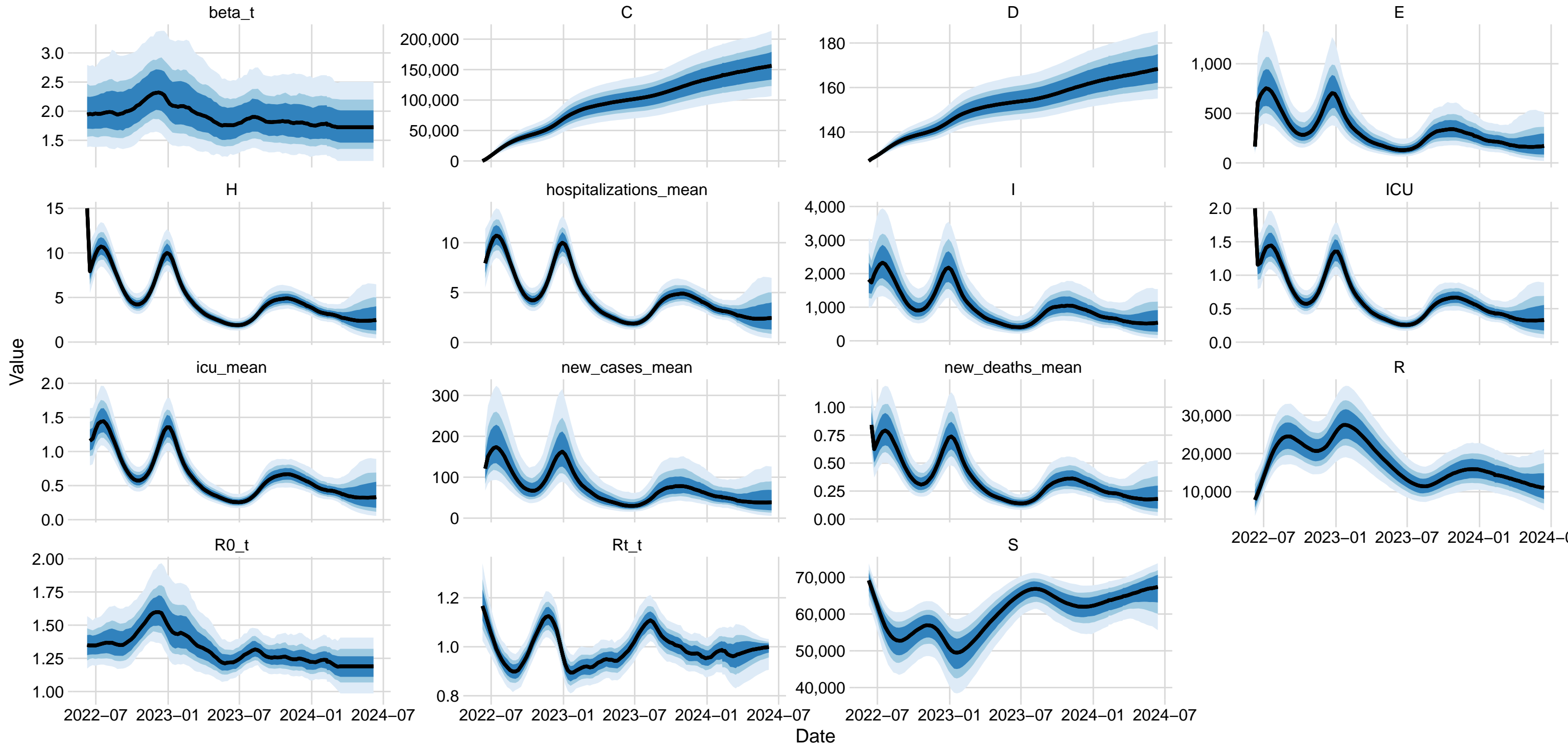
Data Through 2024-03-21



Credible Interval Width 50% 70% 90%

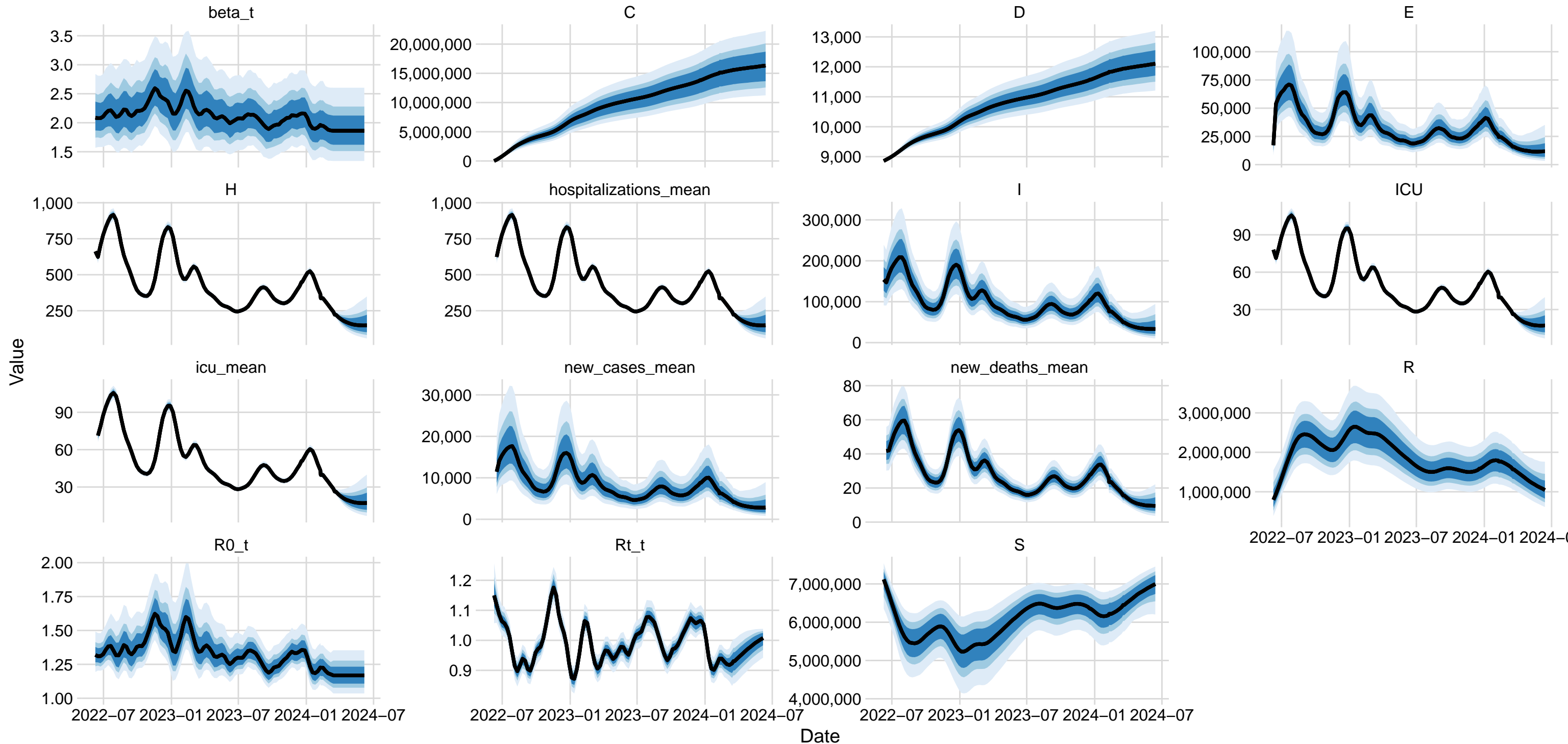
Yuba County

Data Through 2024-03-21



Bay Region

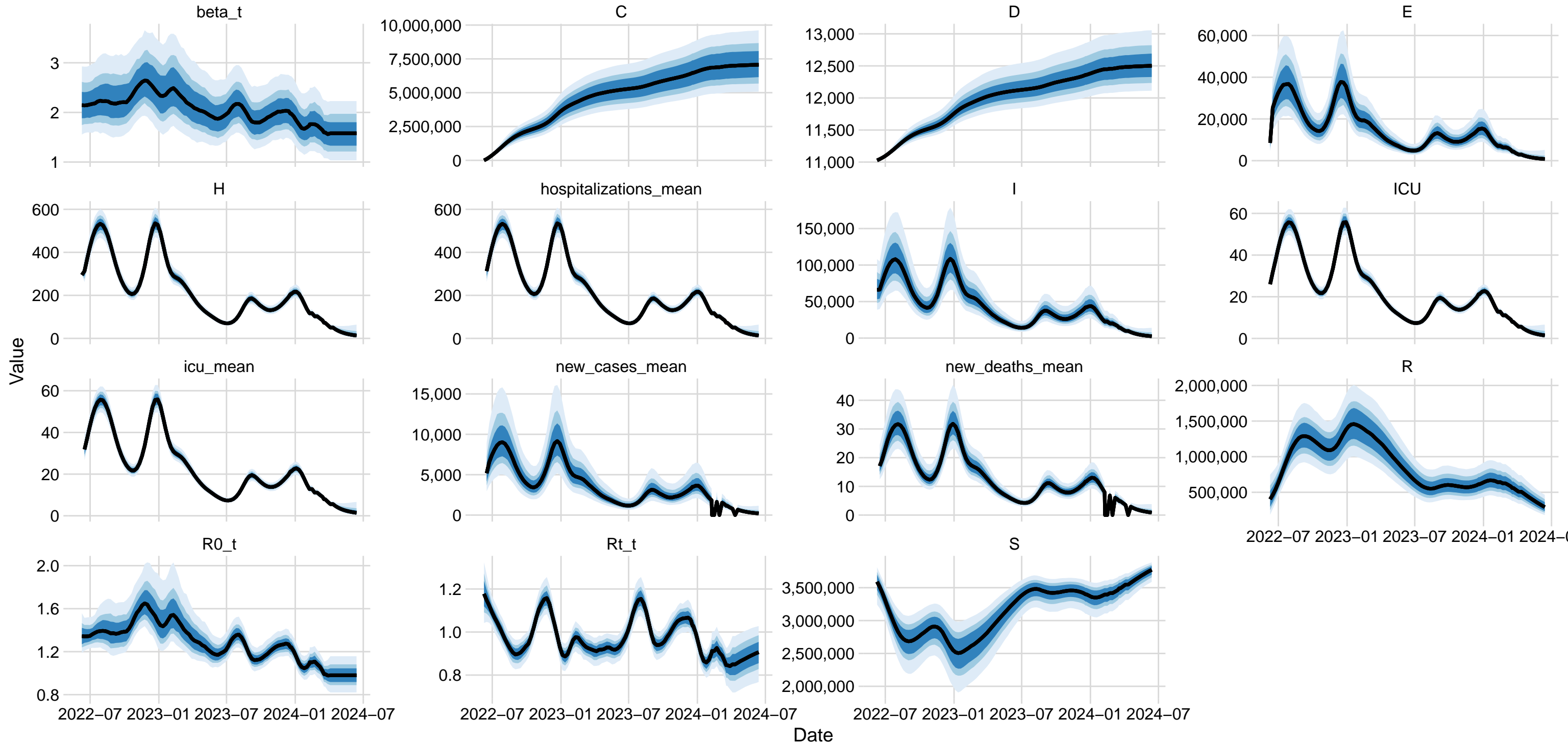
Data Through 2024-03-21



Credible Interval Width 50% 70% 90%

Central Region

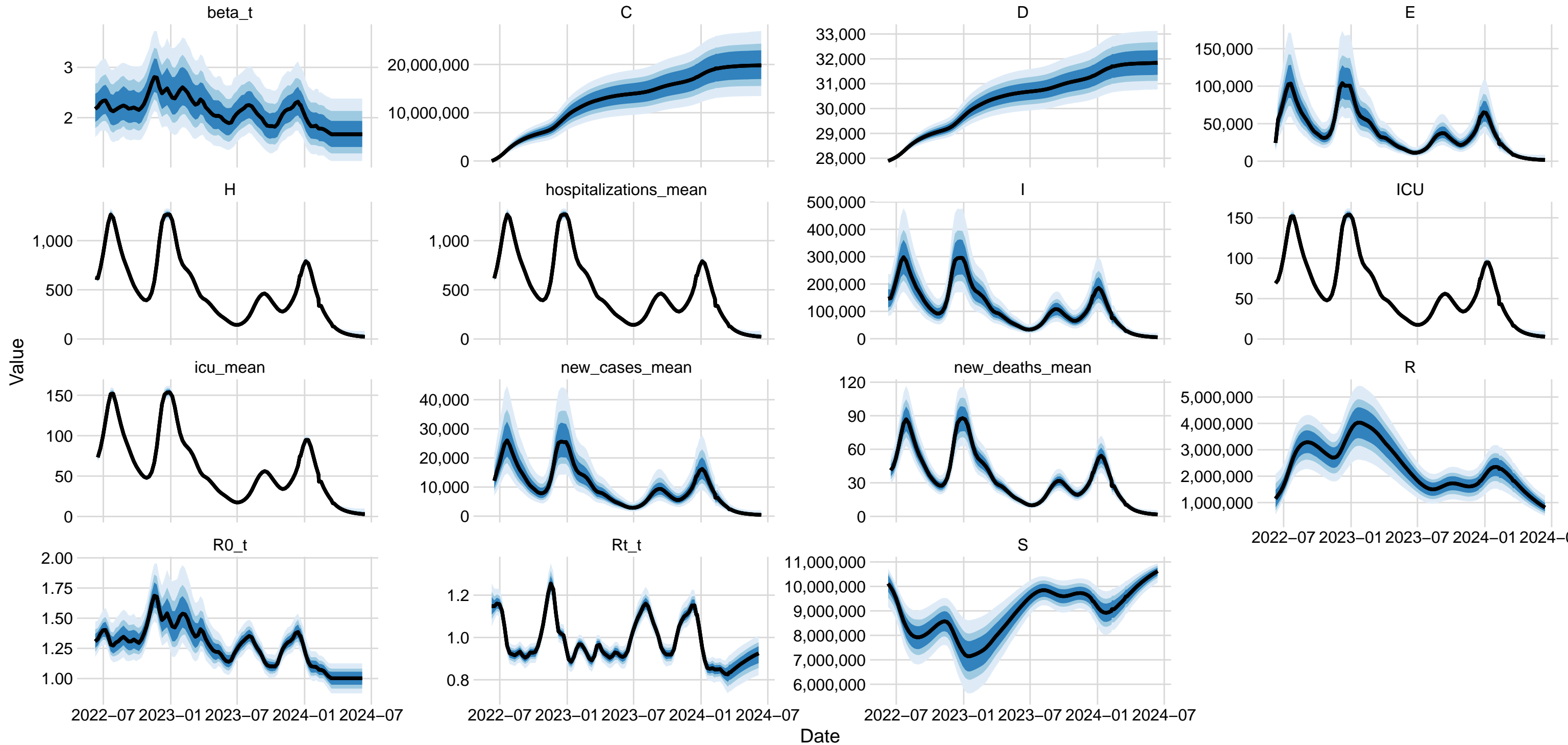
Data Through 2024-03-21



Credible Interval Width 50% 70% 90%

Lower Southern Region

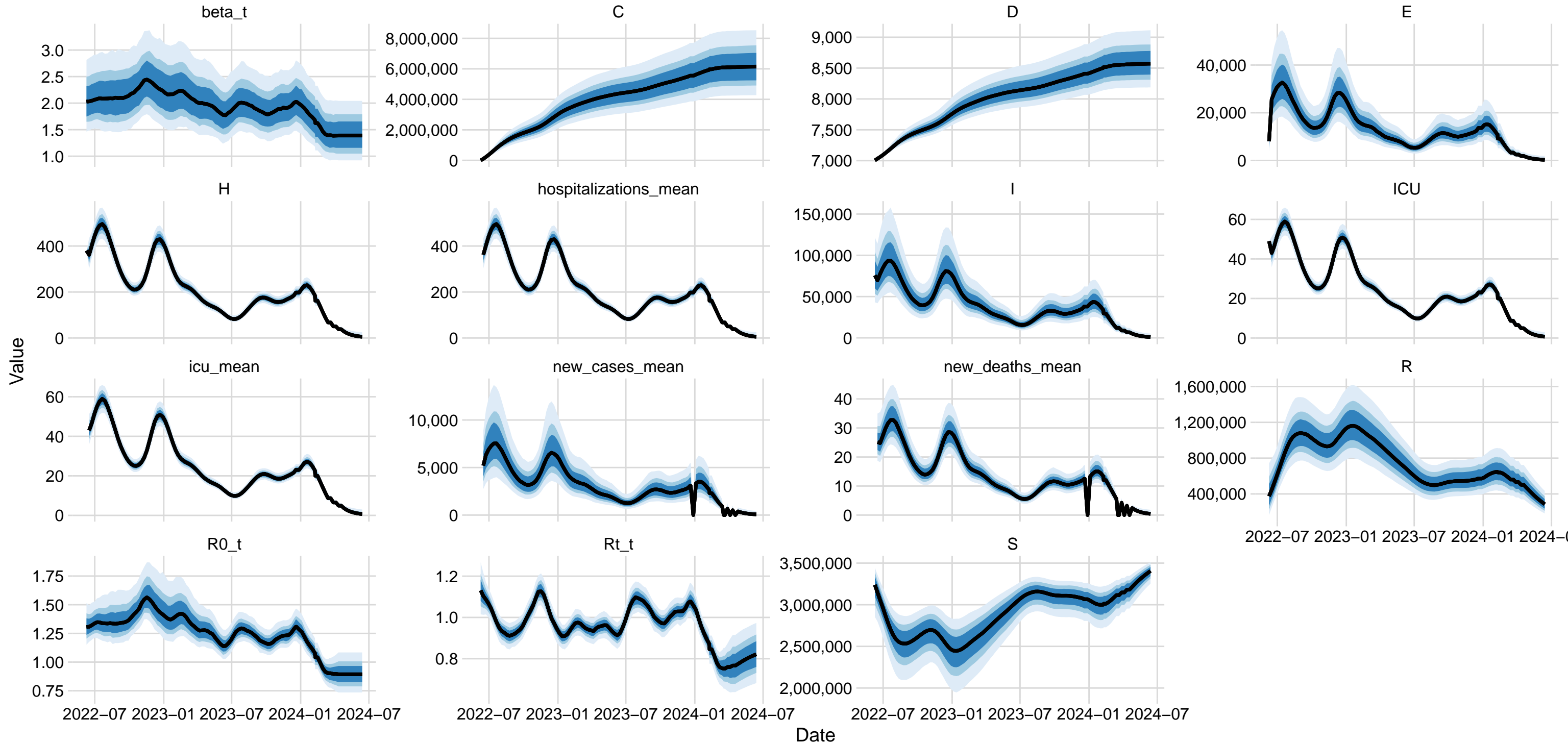
Data Through 2024-03-21



Credible Interval Width 50% 70% 90%

North Region

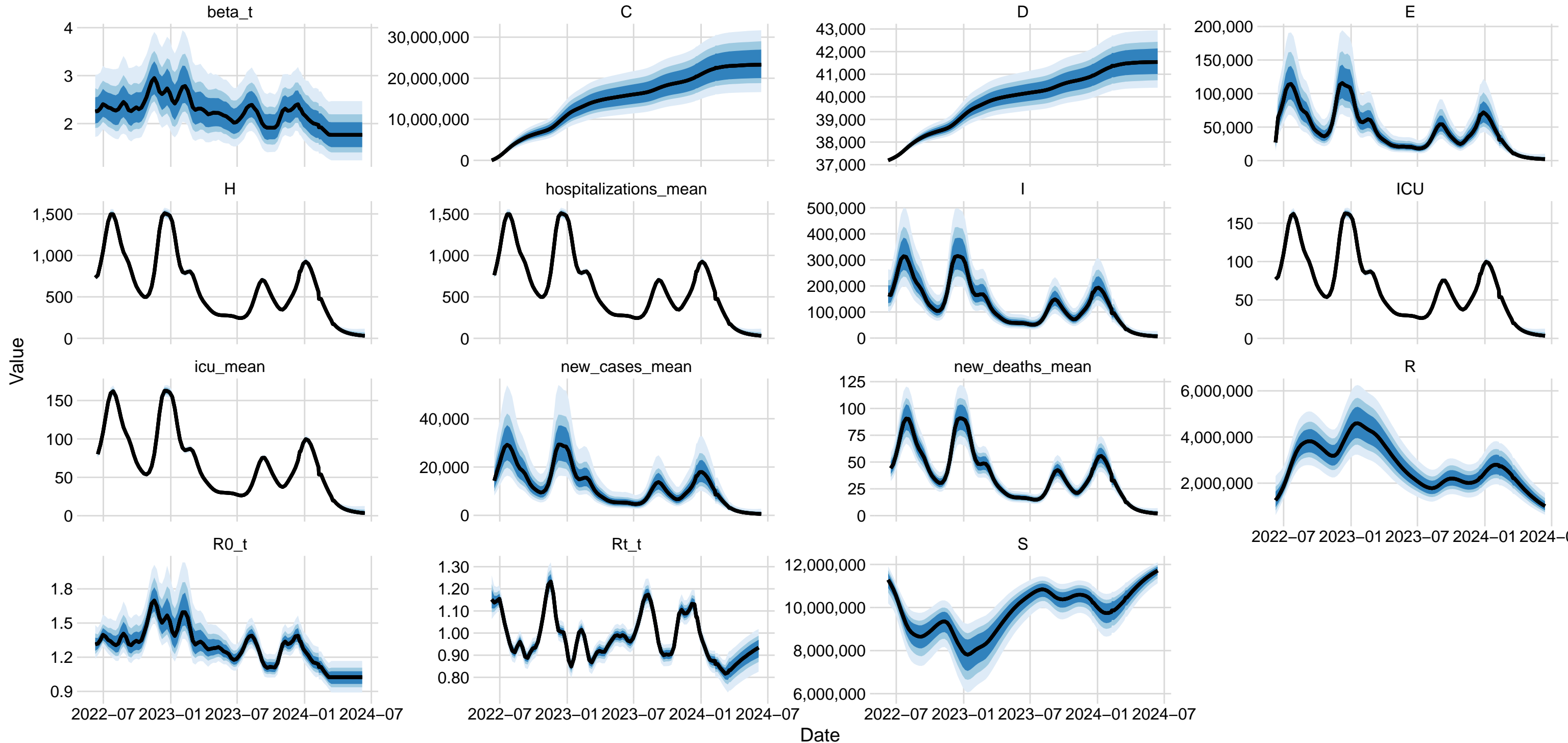
Data Through 2024-03-21



Credible Interval Width 50% 70% 90%

Upper Southern Region

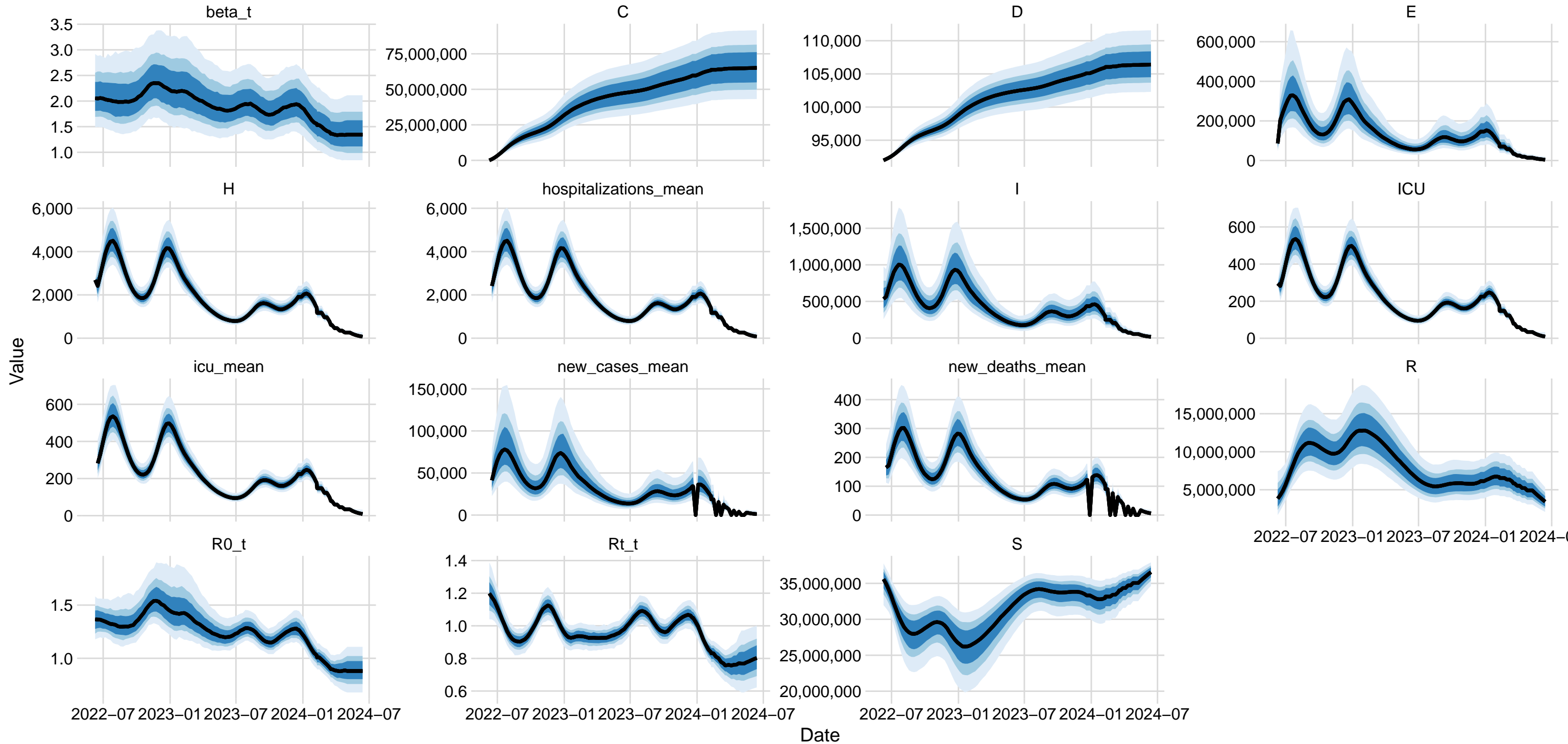
Data Through 2024-03-21



Credible Interval Width 50% 70% 90%

California State

Data Through 2024-03-21



Credible Interval Width 50% 70% 90%