

**Chesterfield Area Route Map**

Bus served roads

Hail & Ride section of route

Bus routes daytime frequency hourly or better - shown in black

Bus routes less than hourly - shown in red

Seasonal only service

Route terminus

Routes operate in direction of arrow

Bus stop

Rail line and station









Tourist Information Centre

Hospital

Long distance trail

PR0 = pronto CMT = the comet

© Copyright Derbyshire County Council GRMMAPPING.CO.UK 04/09/25

Bus served roads	
Hail & Ride section of route	
Bus routes daytime frequency hourly or better - shown in black	<b>25</b>
Bus routes less than hourly - shown in red	<b>78</b>
Seasonal only service	<b>H††</b>
Route terminus	<b>46</b>
Routes operate in direction of arrow	
Bus stop	
Rail line and station	
Tourist Information Centre	
Hospital	
Long distance rail	

© Copyright Derbyshire County Council GRMMAPPING.CO.UK 04/09/2011