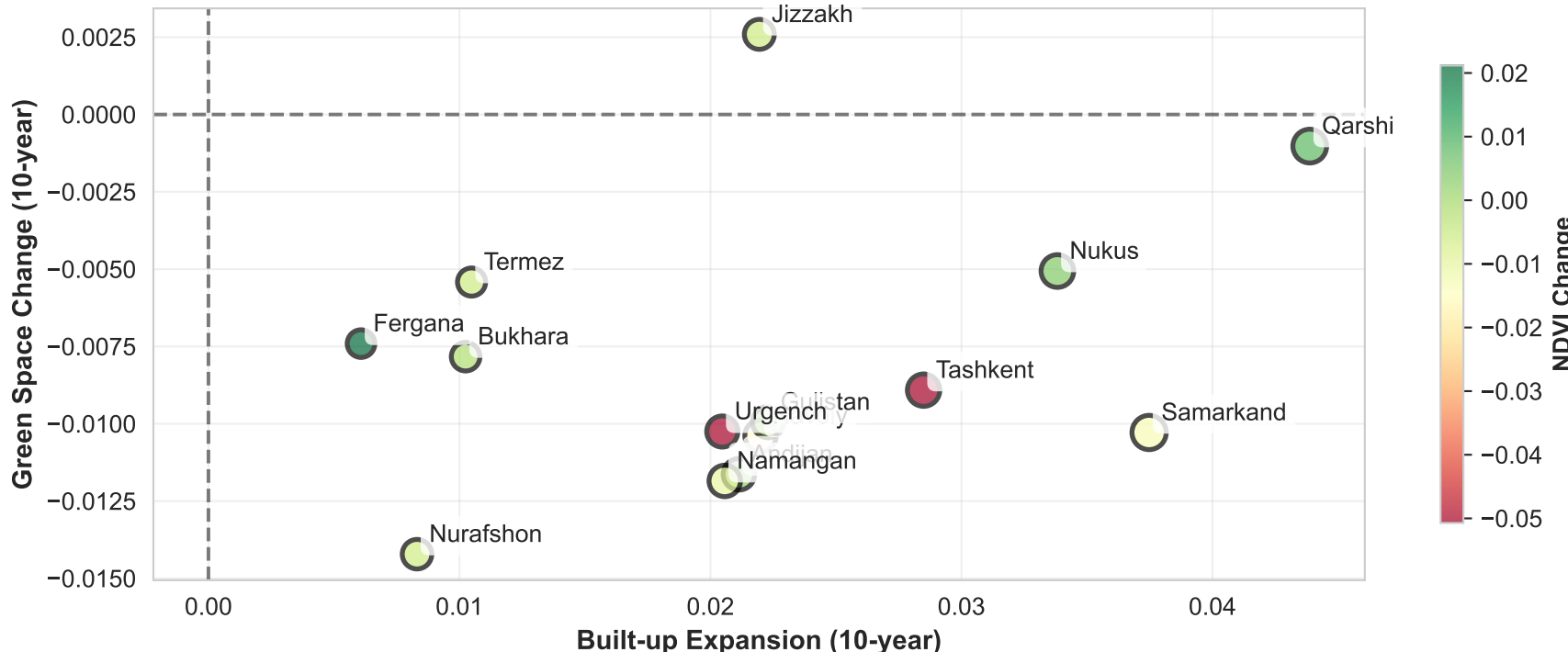
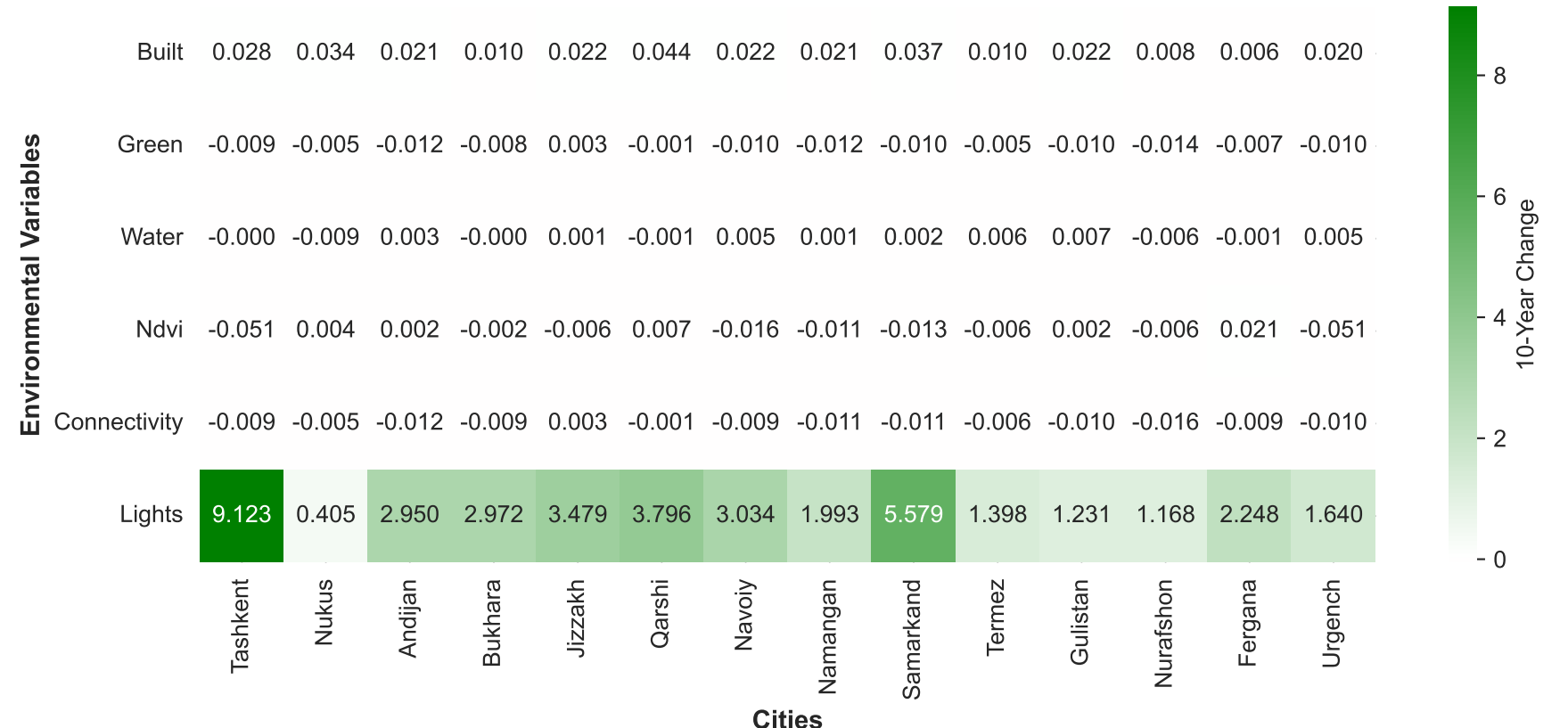
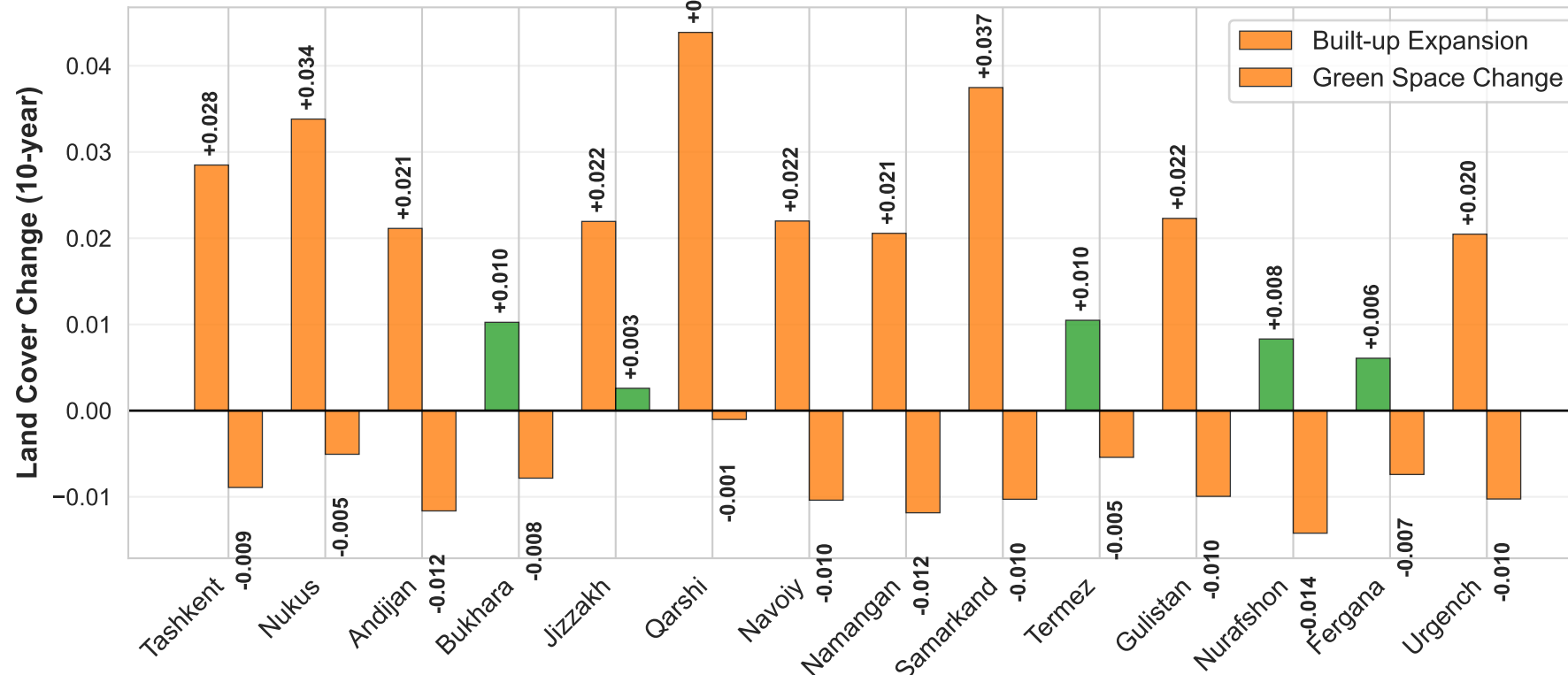


COMPREHENSIVE URBAN EXPANSION ANALYSIS: Enhanced Large Dataset Visualization



ENHANCED ANALYSIS SUMMARY

□ DATASET OVERVIEW

Total Cities: 14
Total Samples: 138,476
Analysis Periods: 10
Spatial Resolution: 100m
Temporal Range: 2016-2025 (10 years)

REGIONAL STATISTICS (10-year changes)

Built-up Expansion: $+0.0219 \pm 0.0119$
 Green Space Change: -0.0080 ± 0.0040
 Water Body Change: $+0.0011 \pm 0.0044$
 NDVI Change: -0.0089
 Connectivity Change: -0.0082

□ ANNUAL RATES

Built Expansion Rate: +0.00219/year
Green Loss Rate: -0.00080/year

□ HIGH IMPACT CITIES

□ LOW IMPACT CITIES

Bukhara, Termez, Nurafshon, Fergana

