



JAMHURI YA MUUNGANO WA TANZANIA

MAKADIRIO YA IDADI YA WAPIGA KURA KATIKA MAJIMBO YA UCHAGUZI, 2010 TANZANIA BARA



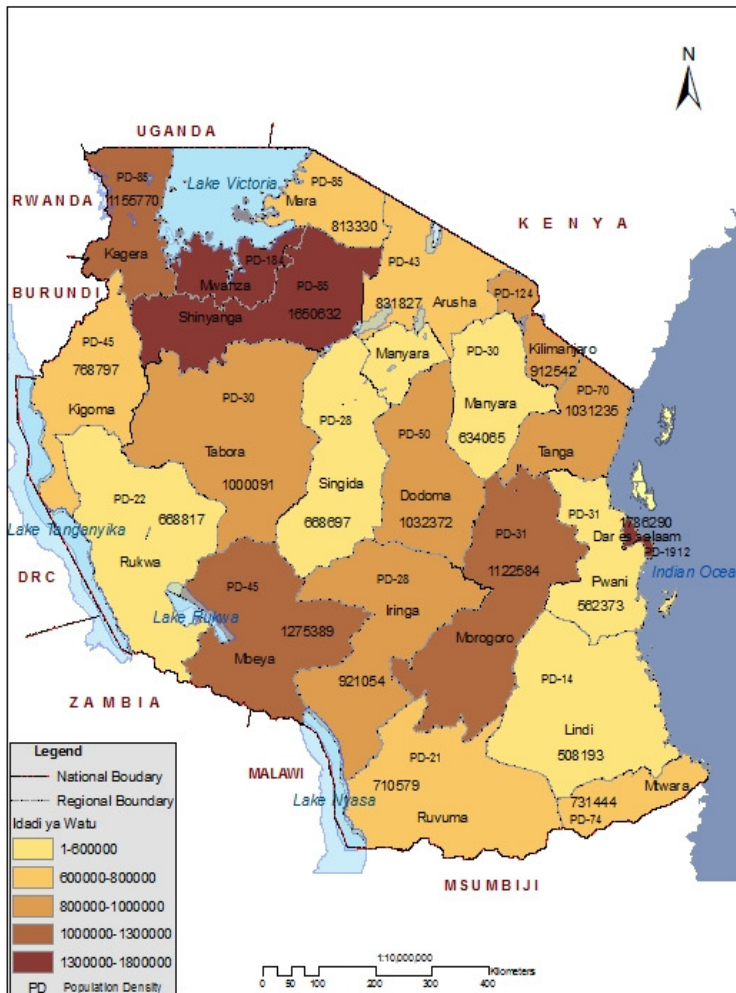
Ofisi ya Taifa ya Takwimu
Wizara ya Fedha na Uchumi

Dar Es Salaam



Aprili, 2010

RAMANI YA TANZANIA **MAKADIRIO YA IDADI YA WAPIGA KURA KWA MKOA, 2010**



Yaliyomo

Maelezo

Ukurasa.

Dibajiiii
Muhtasariiv
Jedwali Na 1: Idadi ya Watu kwa Eneo la Kilomita za Mraba na Makadirio ya Idadi ya Watu kwa Mkoa, 2010.....	1
Jedwali Na 2: Idadi ya Majimbo, Makadirio ya Idadi ya Wapiga Kura na Wapiga Kura Wapya kwa Mkoa, 2010.....	2
Jedwali Na 3: Asilimia na Idadi ya Makadirio ya Wapiga Kura na Wapiga Kura Wapya kwa Mkoa, 2010.....	4
Jedwali Na 4: Asilimia ya Makadirio ya Idadi ya Wapiga Kura na Wapiga Kura Wapya kwa Mkoa, 2010.....	5
Jedwali Na 5: Idadi ya Majimbo na Makadirio ya Idadi ya Wapiga Kura kwa Wilaya, 2010.....	8
Jedwali Na 6: Makadirio ya Idadi ya Wapiga Kura Wapya kwa Wilaya, 2010.....	12
Jedwali Na 7: Makadirio ya Idadi ya Wapiga Kura kwa Majimbo, 2010.....	16
Jedwali Na 8: Asilimia na Idadi ya Makadirio ya Wapiga Kura kwa Majimbo, 2010.....	22
Jedwali Na 9: Makadirio ya Idadi ya Wapiga Kura kwa Kata, 2010.....	34
Jedwali Na10: Makadirio ya Idadi ya Wapiga Kura Wapya kwa kata, 2010.....	108

Orodha ya Maumbo

Umbo Na 1:	Idadi ya Majimbo kwa Mkoa, 2010.....	3
Umbo Na 2:	Makadirio ya Idadi ya Wapiga Kura kwa Mkoa , 2010.....	6
Umbo Na 3:	Makadirio ya Idadi ya Wapiga Kura Wapya kwa Mkoa, 2010	7

Dibaji

Kitabu cha Makadirio ya Idadi ya Wapiga kura, katika Majimbo ya Uchaguzi Tanzania Bara kwa mwaka 2010 ni moja kati ya taarifa nyingi zinazotolewa kutokana na uchambuzi wa taarifa za Sensa ya Watu na Makazi ya mwaka 2002. Takwimu hizi zimetolewa katika ngazi ya Mkoa, Wilaya na Kata.

Makadirio haya yametokana na Sensa ya Watu na Makazi iliyofanyika nchini mwaka 2002. Taarifa hii itawafaa sana Waheshimiwa Wabunge, Ofisi ya Bunge, Maafisa Mipango na wanaohusika na utayarishaji wa mipango ya maendeleo na uchumi katika maeneo mbali mbali. Taarifa hii, vilevile itaweza kusaidia Tume ya Taifa ya Uchaguzi kujua idadi halisi ya watu katika majimbo ya uchaguzi.

Napenda kutumia nafasi hii kutoa shukrani kwa Shirika la Umoja wa Mataifa la Mfuko wa Idadi ya Watu (UNFPA) kwa kuwezesha matayarisho na uchapaji wa kitabu hiki.

Shukurani pia ziwaandee wataalamu wa Chuo cha Usimamizi wa Fedha (IFM) kwa msaada mkubwa wa kiufundi waliutoa wakati wa matayarisho ya kitabu hiki.

Napenda kutoa shukrani za pekee kwa wafuatao kwa kushiriki katika utayarishaji na uandishi wa kijitabu hiki:- Prof. I. Ngalinda, Prof. M.J. Mbonile, Bw. N. Mbalilaki, Bw. I. Ruyobya, Bi. A. Chuma, Bw J. Mwaisemba, Bw David Danda na Bw Adolf Kinyero.

Nakaribisha maoni yoyote kuhusu kitabu hiki pamoja na taarifa nyingine zinazotolewa na Ofisi ya Taifa ya Takwimu. Maoni hayo yapelekwe kwa Mkurugenzi Mkuu, Ofisi ya Taifa ya Takwimu, S.L.P 796 Dar es Salaam, Barua pepe dg@nbs.go.tz. au Tovuti www.nbs.go.tz



Albina A. Chuwa
Mkurugenzi Mkuu

Ofisi ya Taifa ya Takwimu
Dar es Salaam
Aprili, 2010

Muhtasari

Kijitabu hiki kinatoa Takwimu za idadi ya wapiga kura katika majimbo ya uchaguzi Tanzania Bara kwa mwaka 2010. Takwimu hizi zimetolewa kwa Mkoa, Wilaya, Jimbo la Uchaguzi na Kata. Makadirio ya Idadi ya wapiga kura imezingatia idadi ya watu wenye umri wa miaka 18 na zaidi. Aidha, wapiga kura wapya ni wale wenye umri wa miaka 18 – 22.

Inakadiriwa kuwa mwaka 2010 Tanzania Bara utakuwa na wapiga kura **20,445,725**. kati ya hao wapiga kura wapya ni **4,425,246**.

Tanzania bara una jumla ya majimbo 182, Mkoa za Mwanza una idadi kubwa ya majimbo 13 katika Wilaya ya Geita, ina majimbo matatu, huku wilaya za Magu, Kwimba na Sengerema zina majimbo mawili kila moja, wilaya za Ukerewe, Nyamagana, misungwi na Ilemela zikiwa na jimbo moja moja.

Asilimia ya watu wenye umri wa kupiga kura za wabunge katika mwaka 2010 inatofautiana kutoka jimbo moja la uchaguzi hadi jingine. Mkoa wa Dar Es Salaam una asilimia kubwa zaidi ya watu wenye umri wa kupiga kura (8.7 %) na mkoa wa Lindi una asilimia ndogo zaidi ya watu wenye umri wa kupiga kura (2.5%).

Asilimia ya watu wanaostahili kupiga kura za wabunge inatofautiana kutoka wilaya hadi wilaya. Wilaya ya Mafia mkoa wa Pwani ina asilimia ndogo ya watu wanaostahili kupiga kura za Wabunge (0.12%) na wilaya ya Kinondoni mkoa wa Dar es salaam ina asilimia kubwa zaidi ya wapiga kura za wabunge (3.9%) .

Jimbo la Ukonga katika wilaya ya Ilala Mkoa wa Dar Es Salaam linakadiriwa kuwa na idadi kubwa ya watu (366,495) na jimbo la uchaguzi la Mafia lililoko wilaya ya Mafia mkoa wa Pwani linakadiriwa kuwa na idadi ndogo ya watu (25,049).

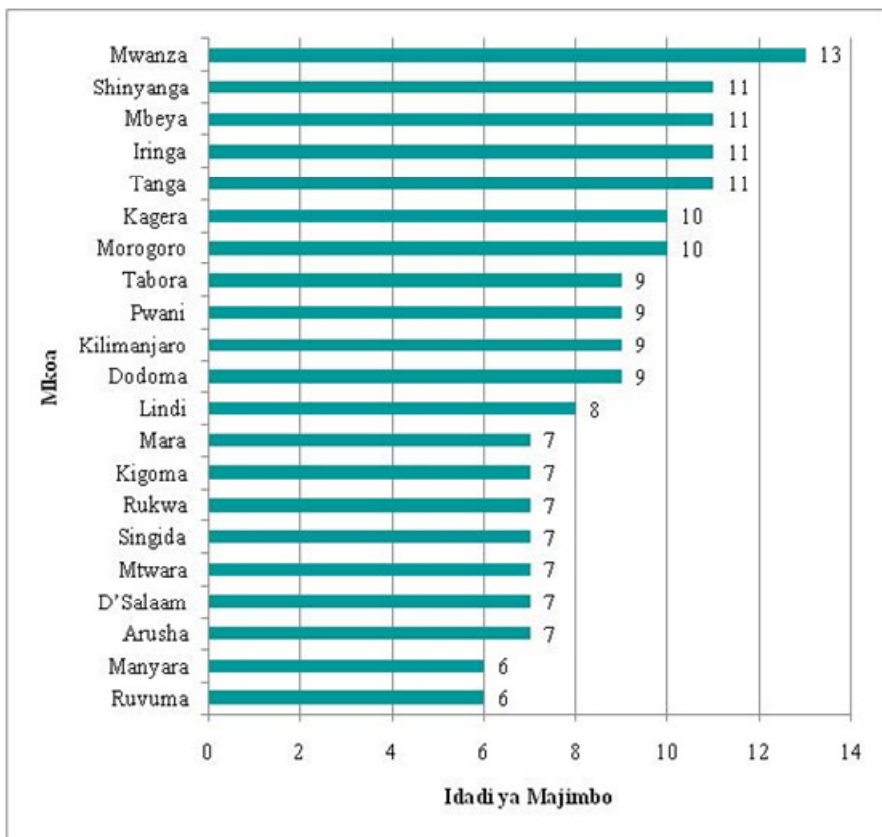
Jedwali Na 1: Idadi ya Watu kwa Eneo la Kilomita za Mraba na Makadirio ya Idadi ya Watu kwa Mkoa, 2010

Mkoa	Eneo la Kilomita za Mraba	Makadirio ya Idadi ya Watu Mwaka 2010	Idadi ya Watu Kwa Eneo la Kilomita Mraba
Dodoma	42,385	2,111,764	50
Arusha	38,743	1,664,780	43
Kilimanjaro	13,219	1,635,870	124
Tanga	28,131	1,966,909	70
Morogoro	68,758	2,115,275	31
Pwani	31,676	1,062,574	34
Dar Es Salaam	1,631	3,118,133	1912
Lindi	66,222	923,608	14
Mtwara	17,804	1,323,567	74
Ruvuma	64,228	1,375,017	21
Iringa	60,992	1,737,382	28
Mbeya	58,782	2,662,156	45
Singida	49,093	1,367,481	28
Tabora	77,569	2,349,374	30
Rukwa	68,207	1,503,184	22
Kigoma	40,204	1,814,158	45
Shinyanga	50,850	3,841,787	76
Kagera	29,990	2,563,870	85
Mwanza	19,404	3,566,263	184
Mara	21,540	1,822,866	85
Manyara	45,762	1,388,295	30
Jumla	895,189	41,914,313	47

Jedwali Na 2: Idadi ya Majimbo, Makadirio ya Idadi ya Wapiga Kura na Wapiga Kura Wapya kwa Mkoa, 2010

Mkoa	Idadi ya Majimbo	Idadi ya Wapiga kura			Wapiga kura Wapya		
		Jumla	Me	Ke	Jumla	Me	Ke
Dodoma	9	1,032,372	491,901	540,471	209,476	106,767	102,709
Arusha	7	831,827	404,205	427,622	157,083	79,313	77,770
Kilimanjaro	9	912,542	433,117	479,425	198,638	99,923	98,715
Tanga	11	1,031,239	487,479	543,760	215,371	109,607	105,764
Morogoro	10	1,122,583	556,325	566,258	212,276	107,438	104,838
Pwani	9	562,373	274,746	287,627	103,375	53,213	50,162
D'Salaam	7	1,786,290	903,772	882,518	252,143	121,503	130,640
Lindi	8	508,193	238,854	269,339	169,704	83,037	86,667
Mtwara	7	731,444	337,845	393,599	354,875	167,081	187,794
Ruvuma	6	710,579	341,971	368,608	137,906	68,675	69,231
Iringa	11	921,054	429,315	491,739	200,914	100,379	100,535
Mbeya	11	1,275,389	600,507	674,882	258,049	127,866	130,183
Singida	7	668,697	319,047	349,650	145,771	74,427	71,344
Tabora	9	1,000,091	485,084	515,007	208,192	106,015	102,177
Rukwa	7	668,817	321,264	347,553	145,433	72,299	73,134
Kigoma	7	768,797	352,858	415,939	170,977	84,878	86,099
Shinyanga	11	1,650,632	787,945	862,687	359,476	179,200	180,276
Kagera	10	1,155,770	564,660	591,110	249,312	126,160	123,152
Mwanza	13	1,659,641	815,313	844,328	365,918	182,892	183,026
Mara	7	813,330	376,482	436,848	182,393	91,626	90,767
Manyara	6	634,065	325,380	308,685	127,964	66,054	61,910
Jumla	182	20,445,725	9,848,070	10,597,655	4,425,246	2,208,353	2,216,893
Asilimia		100.0	48.2	51.8	100.0	49.9	50.1

Umbo Na 1: Idadi ya Majimbo kwa Mkoa, 2010



Mkoa wa Mwanza unaongoza kwa idadi kubwa ya majimbo ya uchaguzi wa wabunge ukifuatwa na Shinyanga, Mbeya, Iringa, na Tanga na mkoa wa mwisho ni Kusini Unguja.

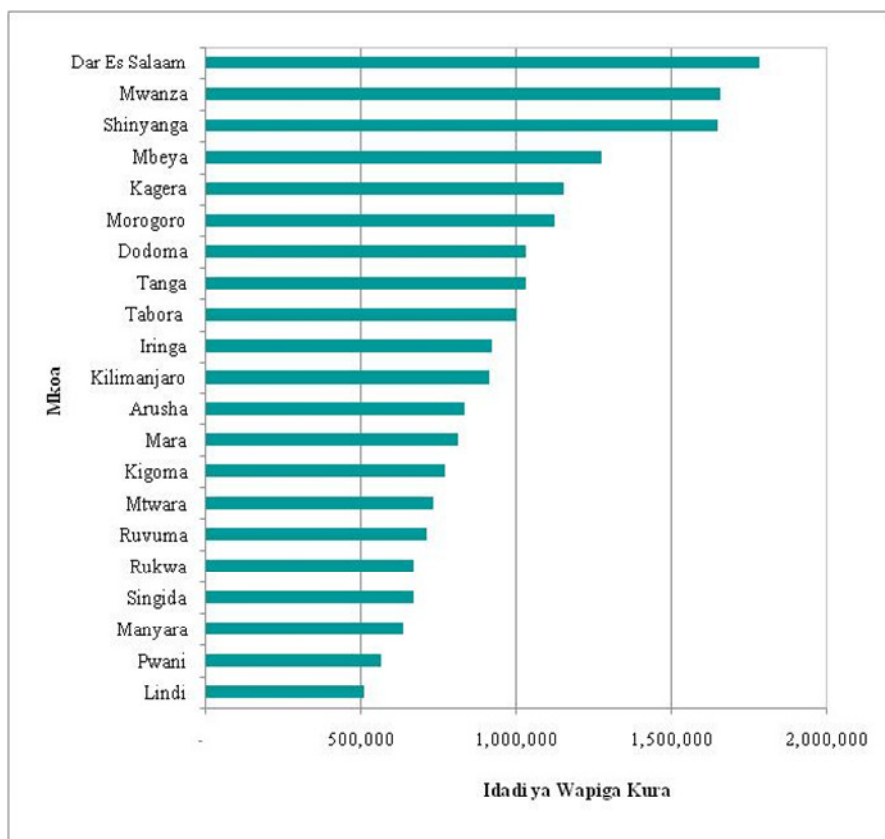
Jedwali Na 3: Asilimia na Idadi ya Makadirio ya Wapiga Kura na Wapiga Kura Wapya kwa Mkoa, 2010

Mkoa	Idadi ya Wapiga Kura	Asilimia		Wapiga Kura Wapya	Asilimia	
		Me	Ke		Me	Ke
Dodoma	1,032,372	47.6	52.4	209,476	51.0	49.0
Arusha	831,827	48.6	51.4	157,083	50.5	49.5
Kilimanjaro	912,542	47.5	52.5	198,638	50.3	49.7
Tanga	1,031,239	47.3	52.7	215,371	50.9	49.1
Morogoro	1,122,583	49.6	50.4	212,276	50.6	49.4
Pwani	562,373	48.9	51.1	103,375	51.5	48.5
D'Salaam	1,786,290	50.6	49.4	252,143	48.2	51.8
Lindi	508,193	47.0	53.0	169,704	48.9	51.1
Mtwara	731,444	46.2	53.8	354,875	47.1	52.9
Ruvuma	710,579	48.1	51.9	137,906	49.8	50.2
Iringa	921,054	46.6	53.4	200,914	50.0	50.0
Mbeya	1,275,389	47.1	52.9	258,049	49.6	50.4
Singida	668,697	47.7	52.3	145,771	51.1	48.9
Tabora	1,000,091	48.5	51.5	208,192	50.9	49.1
Rukwa	668,817	48.0	52.0	145,433	49.7	50.3
Kigoma	768,797	45.9	54.1	170,977	49.6	50.4
Shinyanga	1,650,632	47.7	52.3	359,476	49.9	50.1
Kagera	1,155,770	48.9	51.1	249,312	50.6	49.4
Mwanza	1,659,641	49.1	50.9	365,918	50.0	50.0
Mara	813,330	46.3	53.7	182,393	50.2	49.8
Manyara	634,065	51.3	48.7	127,964	51.6	48.4
Jumla	20,445,725	48.2	51.8	4,425,246	49.9	50.1

Jedwali Na 4: Asilimia ya Makadirio ya Idadi ya Wapiga Kura na Wapiga Kura Wapya kwa Mkoa, 2010

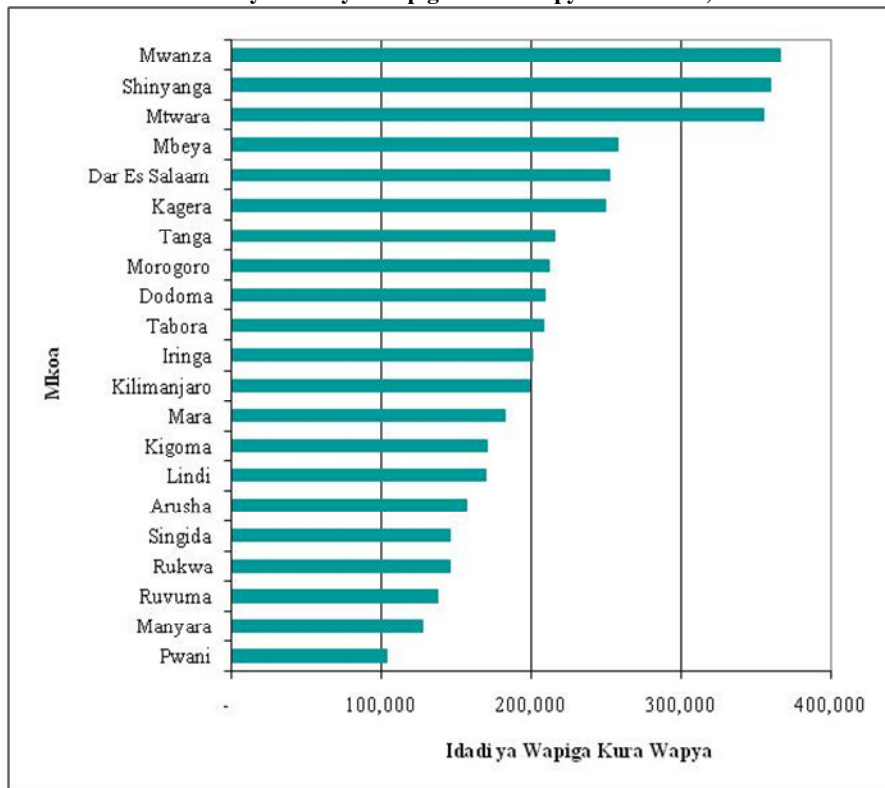
Mkoa	Asilimia	
	Wapiga Kura	Wapiga Kura Wapya
Dodoma	5.0	4.7
Arusha	4.1	3.5
Kilimanjaro	4.5	4.5
Tanga	5.0	4.9
Morogoro	5.5	4.8
Pwani	2.8	2.3
D'Salaam	8.7	5.7
Lindi	2.5	3.8
Mtwara	3.6	8.0
Ruvuma	3.5	3.1
Iringa	4.5	4.5
Mbeya	6.2	5.8
Singida	3.3	3.3
Tabora	4.9	4.7
Rukwa	3.3	3.3
Kigoma	3.8	3.9
Shinyanga	8.1	8.1
Kagera	5.7	5.6
Mwanza	8.1	8.3
Mara	4.0	4.1
Manyara	3.1	2.9
Jumla	100.0	100.0

Umbo Na 2: Makadirio ya Idadi ya Wapiga Kura kwa Mkoa, 2010



Mkoa wa Dar Es Salaam unaongoza kuwa na idadi ya Wapiga Kura wengi ukifuatiwa na Mwanza, Shinyanga na mkoa wa mwisho ni Lindi.

Umbo Na 3: Makadirio ya Idadi ya Wapiga Kura Wapya kwa Mkoa, 2010



Mkoa wa Mwanza unaongoza kuwa na idadi ya Wapiga Kura Wapya wengi ukifuatiwa na Shinyanga, Mtwara, Mbeya na mkoa wa mwisho ni Pwani.

Jedwali Na 5: Idadi ya Majimbo na Makadirio ya Idadi ya Wapiga Kura kwa Wilaya, 2010

Mkoa	Wilaya	Idadi ya Majimbo	Idadi ya Wapiga kura		
			Jumla	Me	Ke
Dodoma	Jumla	9	1,032,372	491,901	540,471
	Kondoa	2	222,567	107,891	114,676
	Mpwapwa	2	150,199	72,074	78,125
	Kongwa	1	144,450	69,063	75,387
	Dodoma Mjini	1	259,246	127,270	131,976
	Bahi	1	104,655	47,005	57,650
	Chamwino	2	151,255	68,598	82,657
Arusha	Jumla	7	831,827	404,205	427,622
	Monduli	1	62,108	28,660	33,448
	Longido	1	41,941	19,311	22,630
	Arumeru	2	332,832	159,297	173,535
	Arusha	1	207,972	104,856	103,116
	Karatu	1	117,460	61,026	56,434
	Ngorongoro	1	69,514	31,055	38,459
Kilimanjaro	Jumla	9	912,542	433,117	479,425
	Rombo	1	135,194	61,552	73,642
	Mwanga	1	74,622	34,512	40,110
	Same	2	134,436	62,579	71,857
	Moshi vijijini	2	263,019	123,988	139,031
	Hai	1	114,796	55,453	59,343
	Siha	1	62,332	30,787	31,545
	Moshi Mjini	1	128,143	64,246	63,897
Tanga	Jumla	11	1,031,239	487,479	543,760
	Lushoto	3	235,902	97,432	138,470
	Korogwe	2	173,504	83,437	90,067
	Muheza	2	183,889	90,871	93,018
	Tanga	1	173,349	87,360	85,989
	Pangani	1	31,257	15,675	15,582
	Handeni	1	146,390	70,924	75,466
	Kilindi	1	86,948	41,780	45,168
Morogoro	Jumla	10	1,122,583	556,325	566,258
	Kilosa	3	302,250	149,950	152,300
	Morogoro	2	154,674	72,259	82,415
	Kilombero	1	214,305	109,101	105,204
	Ulanga	2	115,465	55,343	60,122
	Morogoro Mjini	1	178,301	90,785	87,516
	Mvomero	1	157,588	78,887	78,701

Jedwali Na 5: Idadi ya Majimbo na Makadirio ya Idadi ya Wapiga Kura kwa Wilaya, 2010

Mkoa	Wilaya	Idadi ya Majimbo	Idadi ya Wapiga kura		
			Jumla	Me	Ke
Pwani	Jumla	9	562,373	274,746	287,627
	Bagamoyo	2	150,092	74,466	75,626
	Kibaha	2	96,389	49,176	47,213
	Kisarawe	1	65,109	32,532	32,577
	Mkuranga	1	111,314	52,500	58,814
	Rufiji	2	114,420	52,986	61,434
	Mafia	1	25,049	13,086	11,963
Dar Es Salaam	Jumla	7	1,786,290	903,772	882,518
	Kinondoni	3	797,049	404,112	392,937
	Ilala	2	456,111	230,325	225,786
	Temeke	2	533,130	269,335	263,795
Lindi	Jumla	8	508,193	238,854	269,339
	Kilwa	2	85,696	40,039	45,657
	Lindi vijijini	2	144,724	66,367	78,357
	Nachingwea	1	106,434	50,623	55,811
	Liwale	1	45,489	21,960	23,529
	Ruangwa	1	87,741	41,094	46,647
	Lindi Mjini	1	38,109	18,771	19,338
Mtwara	Jumla	7	731,444	337,845	393,599
	Mtwara vijijini	1	123,520	56,545	66,975
	Newala	1	128,525	56,544	71,981
	Masasi	3	275,715	131,278	144,437
	Tandahimba	1	134,311	58,958	75,353
	Mtwara Mjini	1	69,373	34,520	34,853
Ruvuma	Jumla	6	710,579	341,971	368,608
	Tunduru	1	156,409	74,473	81,936
	Songea Vijijini	1	101,723	48,800	52,923
	Mbinga	2	250,845	121,490	129,355
	Songea Mjini	1	95,435	46,088	49,347
	Namtumbo	1	106,167	51,120	55,047
Iringa	Jumla	11	921,054	429,315	491,739
	Iringa Vijijini	2	143,533	68,799	74,734
	Mufindi	2	166,122	77,618	88,504
	Makete	1	65,392	28,246	37,146
	Njombe	3	264,383	120,440	143,943
	Ludewa	1	76,403	34,502	41,901
	Iringa Mjini	1	88,002	42,882	45,120
	Kilolo	1	117,219	56,828	60,391

Jedwali Na 5: Idadi ya Majimbo na Makadirio ya Idadi ya Wapiga Kura kwa Wilaya, 2010

Mkoa	Wilaya	Idadi ya Majimbo	Idadi ya Wapiga kura		
			Jumla	Me	Ke
Mbeya	Jumla	11	1,275,389	600,507	674,882
	Chunya	2	125,835	64,005	61,830
	Mbeya vijijini	1	151,451	68,101	83,350
	Kyela	1	111,329	51,816	59,513
	Rungwe	2	193,131	88,903	104,228
	Ileje	1	65,382	29,308	36,074
	Mbozi	2	296,254	136,480	159,774
	Mbarali	1	148,843	72,887	75,956
	Mbeya Mjini	1	183,164	89,007	94,157
Singida	Jumla	7	668,697	319,047	349,650
	Iramba	2	216,664	101,747	114,917
	Singida Vijijini	2	230,591	109,670	120,921
	Manyoni	2	133,276	64,454	68,822
	Singida Mjini	1	88,166	43,176	44,990
Tabora	Jumla	9	1,000,091	485,084	515,007
	Nzega	2	245,547	116,645	128,902
	Igunga	1	185,632	89,043	96,589
	Uyui	2	143,910	69,437	74,473
	Urambo	2	173,130	84,204	88,926
	Sikonge	1	75,161	37,231	37,930
	Tabora Mjini	1	176,711	88,524	88,187
Rukwa	Jumla	7	668,817	321,264	347,553
	Nkasi	1	125,554	60,239	65,315
	Mpanda	3	239,454	116,224	123,230
	Sumbawanga Mjini	1	92,274	44,151	48,123
	Sumbawanga Vijijini	2	211,535	100,650	110,885
Kigoma	Jumla	7	768,797	352,858	415,939
	Kibondo	2	173,707	79,355	94,352
	Kasulu	2	261,825	117,103	144,722
	Kigoma Vijijini	2	203,408	94,004	109,404
	Kigoma Mjini	1	129,857	62,396	67,461
Shinyanga	Jumla	11	1,650,632	787,945	862,687
	Bariadi	2	326,827	145,635	181,192
	Maswa	1	181,811	84,430	97,381
	Shinyanga Vijijini	1	162,873	76,933	85,940
	Kahama	2	360,895	178,084	182,811
	Bukombe	1	225,329	113,108	112,221
	Meatu	2	142,446	65,601	76,845
	Shinyanga Mjini	1	100,468	49,122	51,346
	Kishapu	1	149,983	75,032	74,951

Jedwali Na 5: Idadi ya Majimbo na Makadirio ya Idadi ya Wapiga Kura kwa Wilaya, 2010

Mkoa	Wilaya	Idadi ya Majimbo	Idadi ya Wapiga kura		
			Jumla	Me	Ke
Kagera	Jumla	10	1,155,770	564,660	591,110
	Karagwe	2	228,201	109,973	118,228
	Bukoba Vijijini	1	136,310	61,966	74,344
	Misenyi	1	87,192	40,803	46,389
	Muleba	2	235,021	120,069	114,952
	Biharamulo	1	85,745	42,828	42,917
	Chato	1	133,548	66,367	67,181
	Ngara	1	172,199	82,451	89,748
	Bukoba Mjini	1	77,554	40,203	37,351
Mwanza	Jumla	13	1,659,641	815,313	844,328
	Ukerewe	1	155,805	75,315	80,490
	Magu	2	233,798	108,495	125,303
	Nyamagana	1	137,960	72,197	65,763
	Kwimba	2	167,513	77,320	90,193
	Sengerema	2	284,924	144,457	140,467
	Geita	3	378,826	189,629	189,197
	Misungwi	1	138,597	65,904	72,693
Mara	Jumla	7	813,330	376,482	436,848
	Tarime	2	286,556	131,288	155,268
	Serengeti	1	94,066	43,035	51,031
	Musoma Vijijini	1	187,608	86,629	100,979
	Bunda	2	154,769	71,529	83,240
	Musoma Mjini	1	90,331	44,001	46,330
Manyara	Jumla	6	634,065	325,380	308,685
	Babati	2	191,763	98,027	93,736
	Hanang	1	120,943	60,714	60,229
	Mbulu	1	139,645	69,303	70,342
	Simanjiro	1	95,715	54,720	40,995
	Kiteto	1	85,999	42,616	43,383
<hr/>					
Tanzania Bara	Jumla	182	20,445,725	9,848,070	10,597,655

Jedwali Na 6: Makadirio ya Idadi ya Wapiga Kura Wapya kwa Wilaya, 2010

Mkoa	Wilaya	Wapiga Kura Wapya		
		Jumla	Me	Ke
Dodoma	Jumla	209,476	106,767	102,709
	Kondoa	42,871	22,773	20,098
	Mpwapwa	32,132	16,626	15,506
	Kongwa	30,651	15,503	15,148
	Dodoma Mjini	56,176	28,583	27,593
	Bahi	19,477	9,538	9,939
	Chamwino	28,169	13,744	14,425
Arusha	Jumla	157,083	79,313	77,770
	Monduli	9,184	4,538	4,646
	Longido	10,526	5,083	5,443
	Arumeru	61,384	31,162	30,222
	Arusha	43,645	21,000	22,645
	Karatu	19,322	11,248	8,074
	Ngorongoro	13,022	6,282	6,740
Kilimanjaro	Jumla	198,638	99,923	98,715
	Rombo	24,648	11,705	12,943
	Mwanga	17,536	8,904	8,632
	Same	28,753	14,356	14,397
	Moshi vijijini	53,902	27,489	26,413
	Hai	24,945	12,751	12,194
	Siha	13,257	6,951	6,306
Tanga	Jumla	215,371	109,607	105,764
	Lushoto	43,961	19,893	24,068
	Korogwe	33,037	17,485	15,552
	Muheza	35,184	18,729	16,455
	Tanga	43,092	23,188	19,904
	Pangani	6,469	3,498	2,971
	Handeni	33,572	16,882	16,690
Morogoro	Jumla	212,276	107,438	104,838
	Kilosa	56,256	28,661	27,595
	Morogoro	26,634	13,042	13,592
	Kilombero	40,169	20,502	19,667
	Ulanga	21,517	10,938	10,579
	Morogoro Mjini	38,984	19,591	19,393
	Mvomero	28,716	14,704	14,012

Jedwali Na 6: Makadirio ya Idadi ya Wapiga Kura Wapya kwa Wilaya, 2010

Mkoa	Wilaya	Wapiga Kura Wapya		
		Jumla	Me	Ke
Pwani	Jumla	103,375	53,213	50,162
	Bagamoyo	27,438	14,136	13,302
	Kibaha	18,570	9,696	8,874
	Kisarawe	10,814	6,069	4,745
	Mkuranga	19,849	10,015	9,834
	Rufiji	21,565	10,610	10,955
	Mafia	5,139	2,687	2,452
Dar Es Salaam	Jumla	252,143	121,503	130,640
	Kinondoni	114,512	54,713	59,799
	Ilala	63,668	30,652	33,016
	Temeke	73,963	36,138	37,825
Lindi	Jumla	169,704	83,037	86,667
	Kilwa	75,391	35,411	39,980
	Lindi vijijini	22,506	11,449	11,057
	Nachingwea	17,299	9,000	8,299
	Liwale	33,460	16,335	17,125
	Ruangwa	13,615	6,973	6,642
	Lindi Mjini	7,433	3,869	3,564
Mtwara	Jumla	354,875	167,081	187,794
	Mtwara vijijini	20,095	9,788	10,307
	Newala	19,487	9,703	9,784
	Masasi	189,899	91,120	98,779
	Tandahimba	111,085	49,122	61,963
	Mtwara Mjini	14,309	7,348	6,961
Ruvuma	Jumla	137,906	68,675	69,231
	Tunduru	29,752	14,365	15,387
	Songea Vijijini	16,844	8,370	8,474
	Mbinga	48,970	24,852	24,118
	Songea Mjini	20,845	10,171	10,674
	Namtumbo	21,495	10,917	10,578
Iringa	Jumla	200,914	100,379	100,535
	Iringa Vijijini	29,452	16,146	13,306
	Mufindi	35,714	17,988	17,726
	Makete	12,093	5,502	6,591
	Njombe	59,826	28,928	30,898
	Ludewa	15,356	7,339	8,017
	Iringa Mjini	24,139	11,471	12,668
	Kilolo	24,334	13,005	11,329

Jedwali Na 6: Makadirio ya Idadi ya Wapiga Kura Wapya kwa Wilaya, 2010

Mkoa	Wilaya	Wapiga Kura Wapya		
		Jumla	Me	Ke
Mbeya	Jumla	258,049	127,866	130,183
	Chunya	24,201	12,288	11,913
	Mbeya vijijini	30,222	14,607	15,615
	Kyela	22,099	10,997	11,102
	Rungwe	35,112	17,837	17,275
	Ileje	12,347	6,062	6,285
	Mbozi	63,242	30,643	32,599
	Mbarali	28,086	14,302	13,784
	Mbeya Mjini	42,740	21,130	21,610
Singida	Jumla	145,771	74,427	71,344
	Iramba	46,018	23,178	22,840
	Singida Vijijini	48,565	25,335	23,230
	Manyoni	29,685	14,926	14,759
	Singida Mjini	21,503	10,988	10,515
Tabora	Jumla	208,192	106,015	102,177
	Nzega	49,383	24,951	24,432
	Igunga	37,756	19,286	18,470
	Uyui	30,410	15,163	15,247
	Urambo	35,383	17,579	17,804
	Sikonge	15,757	8,038	7,719
	Tabora Mjini	39,503	20,998	18,505
Rukwa	Jumla	145,433	72,299	73,134
	Nkasi	25,893	12,856	13,037
	Mpanda	50,579	24,899	25,680
	Sumbawanga Mjini	21,121	10,695	10,426
	Sumbawanga Vijijini	47,840	23,849	23,991
Kigoma	Jumla	170,977	84,878	86,099
	Kibondo	35,383	17,331	18,052
	Kasulu	56,936	27,468	29,468
	Kigoma Vijijini	45,859	22,848	23,011
	Kigoma Mjini	32,799	17,231	15,568
Shinyanga	Jumla	359,476	179,200	180,276
	Bariadi	72,355	34,262	38,093
	Maswa	37,564	18,232	19,332
	Shinyanga Vijijini	33,627	17,108	16,519
	Kahama	81,152	40,939	40,213
	Bukombe	50,233	25,166	25,067
	Meatu	30,868	14,948	15,920
	Shinyanga Mjini	22,511	11,569	10,942
	Kishapu	31,166	16,976	14,190

Jedwali Na 6: Makadirio ya Idadi ya Wapiga Kura Wapya kwa Wilaya, 2010

Mkoa	Wilaya	Wapiga Kura Wapya		
		Jumla	Me	Ke
Kagera	Jumla	249,312	126,160	123,152
	Karagwe	49,765	25,074	24,691
	Bukoba Vijijini	26,661	12,932	13,729
	Misenyi	16,293	8,281	8,012
	Muleba	49,990	27,318	22,672
	Biharamulo	18,010	9,064	8,946
	Chato	28,780	14,106	14,674
	Ngara	39,223	18,712	20,511
	Bukoba Mjini	20,590	10,673	9,917
Mwanza	Jumla	365,918	182,892	183,026
	Ukerewe	34,709	17,852	16,857
	Magu	50,602	24,937	25,665
	Nyamagana	30,185	15,420	14,765
	Kwimba	36,429	17,460	18,969
	Sengerema	64,939	33,917	31,022
	Geita	84,004	41,303	42,701
	Misungwi	29,731	14,765	14,966
	Ilemela	35,319	17,238	18,081
Mara	Jumla	182,393	91,626	90,767
	Tarime	66,860	32,669	34,191
	Serengeti	21,868	10,652	11,216
	Musoma Vijijini	38,942	20,099	18,843
	Bunda	32,473	16,215	16,258
	Musoma Mjini	22,250	11,991	10,259
Manyara	Jumla	127,964	66,054	61,910
	Babati	35,262	18,673	16,589
	Hanang	23,190	12,070	11,120
	Mbulu	27,283	13,893	13,390
	Simanjiro	23,568	12,720	10,848
	Kiteto	18,661	8,698	9,963
Tanzania Bara	Jumla	4,425,246	2,208,353	2,216,893

Jedwali Na 7: Makadirio ya Idadi ya Wapiga Kura kwa Majimbo, 2010

Mkoa	Wilaya	Jimbo	Idadi ya Wapiga kura		
			Jumla	Me	Ke
Dodoma	Kondoa	Kondoa Kaskazini	121,052	58,711	62,341
		Kondoa Kusini	101,515	49,180	52,335
	Mpwapwa	Kibakwe	72,891	35,330	37,561
		Mpwapwa	77,308	36,744	40,564
	Kongwa	Kongwa	144,450	69,063	75,387
	Dodoma Mjini	Dodoma Mjini	259,246	127,270	131,976
	Bahi	Bahi	104,655	47,005	57,650
	Chamwino	Chilonwa	65,998	30,814	35,184
		Mtera	85,257	37,784	47,473
		Jumla	1,032,372	491,901	540,471
Arusha	Monduli	Monduli	62,108	28,660	33,448
	Longido	Longido	41,941	19,311	22,630
	Arumeru	Arumeru Magh.	185,046	87,138	97,908
		Arumeru Mash..	147,786	72,159	75,627
	Arusha	Arusha Mjini	207,972	104,856	103,116
	Karatu	Karatu	117,460	61,026	56,434
	Ngorongoro	Ngorongoro	69,514	31,055	38,459
		Jumla	831,827	404,205	427,622
Kilimanjaro	Rombo	Rombo	135,194	61,552	73,642
	Mwanga	Mwanga	74,622	34,512	40,110
	Same	Same Magharibi	73,696	34,561	39,135
		Same Mashariki	60,740	28,018	32,722
	Moshi vijijini	Moshi vijijini	132,025	62,091	69,934
		Vunjo	130,994	61,897	69,097
	Hai	Hai	114,796	55,453	59,343
	Siha	Siha	62,332	30,787	31,545
	Moshi Mjini	Moshi Mjini	128,143	64,246	63,897
		Jumla	912,542	433,117	479,425
Tanga	Lushoto	Bumbuli	80,801	34,883	45,918
		Lushoto	64,338	26,751	37,587
		Mlalo	90,763	35,798	54,965
	Korogwe	Korogwe Mjini	40,733	19,897	20,836
		Korogwe Vijijini	132,771	63,540	69,231
	Muheza	Mkinga	66,741	32,210	34,531
		Muheza	117,148	58,661	58,487
	Tanga	Tanga Mjini	173,349	87,360	85,989
	Pangani	Pangani	31,257	15,675	15,582
	Handeni	Handeni	146,390	70,924	75,466
	Kilindi	Kilindi	86,948	41,780	45,168
		Jumla	1,031,239	487,479	543,760

Jedwali Na 7: Makadirio ya Idadi ya Wapiga Kura kwa Majimbo, 2010

Mkoa	Wilaya	Jimbo	Idadi ya Wapiga kura		
			Jumla	Me	Ke
Morogoro	Kilosa	Gairo	79,441	38,081	41,360
		Kilosa	121,201	59,761	61,440
		Mikumi	101,608	52,108	49,500
	Morogoro	Morogoro Kusini	80,699	36,481	44,218
		Morogoro Kusini			
		Mashariki	73,975	35,778	38,197
	Kilombero	Kilombero	214,305	109,101	105,204
	Ulanga	Ulanga Magharibi	67,860	32,552	35,308
		Ulanga Mashariki	47,605	22,791	24,814
	MorogoroMjini	MorogoroMjini	178,301	90,785	87,516
	Mvomero	Mvomero	157,588	78,887	78,701
		Jumla	1,122,583	556,325	566,258
Pwani	Bagamoyo	Bagamoyo	51,710	26,349	25,361
		Chalinze	98,382	48,117	50,265
	Kibaha	Kibaha Mjini	57,718	29,342	28,376
		Kibaha Vijijini	38,671	19,834	18,837
	Kisarawe	Kisarawe	65,109	32,532	32,577
	Mkuranga	Mkuranga	111,314	52,500	58,814
	Rufiji	Kibiti	66,315	30,490	35,825
		Rufiji	48,105	22,496	25,609
	Mafia	Mafia	25,049	13,086	11,963
		Jumla	562,373	274,746	287,627
D'Salaam	Kinondoni	Kawe	190,544	97,961	92,583
		Kinondoni	275,869	138,839	137,030
		Ubungo	330,636	167,312	163,324
	Temeke	Kigamboni	217,631	109,346	108,285
		Temeke	315,499	159,989	155,510
	Ilala	Ilala	89,616	44,608	45,008
		Ukonga	366,495	185,717	180,778
		Jumla	1,786,290	903,772	882,518
Lindi	Kilwa	Kilwa Kaskazini	43,135	19,752	23,383
		Kilwa Kusini	42,561	20,287	22,274
	Lindi vijijini	Mchinga	52,088	24,151	27,937
		Mtama	92,636	42,216	50,420
	Nachingwea	Nachingwea	106,434	50,623	55,811
	Liwale	Liwale	45,489	21,960	23,529
	Ruangwa	Ruangwa	87,741	41,094	46,647
	Lindi Mjini	Lindi Mjini	38,109	18,771	19,338
		Jumla	508,193	238,854	269,339

Jedwali Na 7: Makadirio ya Idadi ya Wapiga Kura kwa Majimbo, 2010

Mkoa	Wilaya	Jimbo	Idadi ya Wapiga kura		
			Jumla	Me	Ke
Mtwara	Mtwara vijijini	Mtwara vijijini	123,520	56,545	66,975
	Newala	Newala	128,525	56,544	71,981
	Masasi	Nanyumbu	82,415	39,298	43,117
		Lulindi	71,991	33,583	38,408
		Masasi	121,309	58,397	62,912
	Tandahimba	Tandahimba	134,311	58,958	75,353
	Mtwara Mjini	Mtwara Mjini	69,373	34,520	34,853
		Jumla	731,444	337,845	393,599
Ruvuma	Tunduru	Tunduru	156,409	74,473	81,936
	Songea Vijijini	Peramiho	101,723	48,800	52,923
	Mbinga	Mbinga Magharibi	73,566	34,648	38,918
	Mbinga	Mbinga Mashariki	177,279	86,842	90,437
	Songea Mjini	Songea Mjini	95,435	46,088	49,347
	Namtumbo	Namtumbo	106,167	51,120	55,047
		Jumla	710,579	341,971	368,608
Iringa	Iringa Vijijini	Ismani	58,482	29,264	29,218
		Kalenga	85,051	39,535	45,516
	Mufindi	Mufindi Kaskazini	81,719	38,515	43,204
		Mufindi Kusini	84,403	39,103	45,300
	Makete	Makete	65,392	28,246	37,146
	Njombe	Njombe Kaskazini	98,497	45,035	53,462
		Njombe Kusini	75,383	35,477	39,906
		Njombe Magharibi	90,503	39,928	50,575
	Ludewa	Ludewa	76,403	34,502	41,901
	Iringa Mjini	Iringa Mjini	88,002	42,882	45,120
	Kilolo	Kilolo	117,219	56,828	60,391
		Jumla	921,054	429,315	491,739
Mbeya	Chunya	Lupa	66,286	34,332	31,954
		Songwe	59,549	29,673	29,876
	Mbeya vijijini	Mbeya vijijini	151,451	68,101	83,350
	Kyela	Kyela	111,329	51,816	59,513
	Rungwe	Rungwe Magharibi	137,778	63,697	74,081
		Rungwe Mashariki	55,353	25,206	30,147
	Ileje	Ileje	65,382	29,308	36,074
	Mbozi	Mbozi Magharibi	151,169	68,875	82,294
		Mbozi Mashariki	145,085	67,605	77,480
	Mbarali	Mbarali	148,843	72,887	75,956
	Mbeya Mjini	Mbeya Mjini	183,164	89,007	94,157
		Jumla	1,275,389	600,507	674,882

Jedwali Na 7: Makadirio ya Idadi ya Wapiga Kura kwa Majimbo, 2010

Mkoa	Wilaya	Jimbo	Idadi ya Wapiga kura		
			Jumla	Me	Ke
Singida	Iramba	Iramba Magharibi	122,892	58,035	64,857
		Iramba Mashariki	93,772	43,712	50,060
	Singida vijijini	Singida Kaskazini	106,208	50,030	56,178
		Singida Kusini	124,383	59,640	64,743
	Manyoni	Manyoni Magharibi	44,579	22,262	22,317
		Manyoni Mashariki	88,697	42,192	46,505
	Singida Mjini	Singida Mjini	88,166	43,176	44,990
		Jumla	668,697	319,047	349,650
Tabora	Nzega	Bukene	97,619	46,145	51,474
		Nzega	147,928	70,500	77,428
	Igunga	Igunga	185,632	89,043	96,589
		Uyui	55,303	26,540	28,763
	Urambo	Tabora Kaskazini	88,607	42,897	45,710
		Urambo Magharibi	99,391	48,866	50,525
		Urambo Mashariki	73,739	35,338	38,401
	Sikonge	Sikonge	75,161	37,231	37,930
	Tabora Mjini	Tabora Mjini	176,711	88,524	88,187
		Jumla	1,000,091	485,084	515,007
Rukwa	Nkasi	Nkasi	125,554	60,239	65,315
		Mpanda	31,649	14,984	16,665
	Sumbawanga	Mpanda Magharibi	122,970	58,761	64,209
		Mpanda Mashariki	84,835	42,479	42,356
		Sumbawanga Mjini	92,274	44,151	48,123
	Vijijini	Kwela	121,713	58,541	63,172
		Kalambo	89,822	42,109	47,713
	Vijijini	Jumla	668,817	321,264	347,553
Kigoma	Kibondo	Buyungu	82,492	37,786	44,706
		Muhambwe	91,215	41,569	49,646
	Kasulu	Kasulu Magharibi	89,286	37,941	51,345
		Kasulu Mashariki	172,539	79,162	93,377
	Kigoma Vijijini	Kigoma Kaskazini	68,107	29,998	38,109
		Kigoma Kusini	135,301	64,006	71,295
	Kigoma Mjini	Kigoma Mjini	129,857	62,396	67,461
		Jumla	768,797	352,858	415,939

Jedwali Na 7: Makadirio ya Idadi ya Wapiga Kura kwa Majimbo, 2010

Mkoa	Wilaya	Jimbo	Idadi ya Wapiga kura		
			Jumla	Me	Ke
Shinyanga	Bariadi	Bariadi Magharibi	188,271	84,882	103,389
		Bariadi Mashariki	138,556	60,753	77,803
	Maswa	Maswa	181,811	84,430	97,381
	Shinyanga				
	Vijijini	Solwa	162,873	76,933	85,940
	Kahama	Kahama	204,225	100,990	103,235
		Msalala	156,670	77,094	79,576
	Bukombe	Bukombe	225,329	113,108	112,221
	Meatu	Kisesa	72,182	32,266	39,916
		Meatu	70,264	33,335	36,929
	Shinyanga Mjini	Shinyanga Mjini	100,468	49,122	51,346
	Kishapu	Kishapu	149,983	75,032	74,951
		Jumla	1,650,632	787,945	862,687
Kagera	Karagwe	Karagwe	116,997	56,765	60,232
		Kyerwa	111,204	53,208	57,996
	Bukoba Vijijini	Bukoba Vijijini	136,310	61,966	74,344
	Misenyi	Nkenge	87,192	40,803	46,389
	Muleba	Muleba Kaskazini	83,567	42,876	40,691
		Muleba Kusini	151,454	77,193	74,261
	Biharamulo	Biharamulo Magharibi	85,745	42,828	42,917
	Chato	Biharamulo Mashariki	133,548	66,367	67,181
	Ngara	Ngara	172,199	82,451	89,748
	Bukoba Mjini	Bukoba Mjini	77,554	40,203	37,351
		Jumla	1,155,770	564,660	591,110
Mwanza	Ukerewe	Ukerewe	155,805	75,315	80,490
		Magu	94,872	43,110	51,762
	Nyamagana	Magu Mjini	138,926	65,385	73,541
		Nyamagana	137,960	72,197	65,763
		Kwimba	89,529	41,397	48,132
	Sengerema	Sumve	77,984	35,923	42,061
		Buchosa	146,947	76,950	69,997
		Sengerema	137,977	67,507	70,470
	Geita	Busanda	152,519	76,335	76,184
		Geita	166,806	84,174	82,632
		Nyang'hwale	59,501	29,120	30,381
	Misungwi	Misungwi	138,597	65,904	72,693
	Ilemela	Ilemela	162,218	81,996	80,222
		Jumla	1,659,641	815,313	844,328

Jedwali Na 7: Makadirio ya Idadi ya Wapiga Kura kwa Majimbo, 2010

Mkoa	Wilaya	Jimbo	Idadi ya Wapiga kura		
			Jumla	Me	Ke
Mara	Tarime	Rorya	126,867	57,481	69,386
		Tarime	159,689	73,807	85,882
	Serengeti	Serengeti	94,066	43,035	51,031
	Musoma	Musoma Vijijini	187,608	86,629	100,979
	Bunda	Bunda	97,901	44,391	53,510
		Mwibara	56,868	27,138	29,730
	Musoma Mjini	Musoma Mjini	90,331	44,001	46,330
		Jumla	813,330	376,482	436,848
Manyara	Babati	Babati Vijijini	151,766	78,086	73,680
	Babati	Babati Mjini	39,997	19,941	20,056
	Hanang	Hanang	120,943	60,714	60,229
	Mbulu	Mbulu	139,645	69,303	70,342
	Simanjiro	Simanjiro	95,715	54,720	40,995
	Kiteto	Kiteto	85,999	42,616	43,383
		Jumla	634,065	325,380	308,685
Tanzania Bara		Jumla	20,445,725	9,848,070	10,597,655

Jedwali Na 8: Asilimia na Idadi ya Makadirio ya Wapiga Kura kwa Majimbo, 2010

Mkoa	Wilaya	Jimbo	Asilimia ya Wapiga Kura		
			Jumla	Me	Ke
Dodoma	Kondoa	Kondoa Kaskazini	121,052	48.5	51.5
		Kondoa Kusini	101,515	48.4	51.6
	Mpwapwa	Kibakwe	72,891	48.5	51.5
		Mpwapwa	77,308	47.5	52.5
	Kongwa	Kongwa	144,450	47.8	52.2
	Dodoma Mjini	Dodoma Mjini	259,246	49.1	50.9
	Bahi	Bahi	104,655	44.9	55.1
	Chamwino	Chilonwa	65,998	46.7	53.3
		Mtera	85,257	44.3	55.7
Arusha	Monduli	Monduli	62,108	46.1	53.9
	Longido	Longido	41,941	46.0	54.0
	Arumeru	Arumeru Magharibi	185,046	47.1	52.9
		Arumeru Mashariki	147,786	48.8	51.2
	Arusha	Arusha Mjini	207,972	50.4	49.6
	Karatu	Karatu	117,460	52.0	48.0
	Ngorongoro	Ngorongoro	69,514	44.7	55.3
Kilimanjaro	Rombo	Rombo	135,194	45.5	54.5
	Mwanga	Mwanga	74,622	46.2	53.8
	Same	Same Magharibi	73,696	46.9	53.1
		Same Mashariki	60,740	46.1	53.9
	Moshi vijijini	Moshi vijijini	132,025	47.0	53.0
		Vunjo	130,994	47.3	52.7
	Hai	Hai	114,796	48.3	51.7
	Siha	Siha	62,332	49.4	50.6
	Moshi Mjini	Moshi Mjini	128,143	50.1	49.9
Tanga	Lushoto	Bumbuli	80,801	43.2	56.8
		Lushoto	64,338	41.6	58.4
		Mlalo	90,763	39.4	60.6
	Korogwe	Korogwe Mjini	40,733	48.8	51.2
		Korogwe Vijijini	132,771	47.9	52.1
	Muheza	Mkinga	66,741	48.3	51.7
		Muheza	117,148	50.1	49.9
	Tanga	Tanga Mjini	173,349	50.4	49.6
	Pangani	Pangani	31,257	50.1	49.9
	Handeni	Handeni	146,390	48.4	51.6
	Kilindi	Kilindi	86,948	48.1	51.9

Jedwali Na 8: Asilimia na Idadi ya Makadirio ya Wapiga Kura kwa Majimbo, 2010

Mkoa	Wilaya	Jimbo	Asilimia ya Wapiga Kura		
			Jumla	Me	Ke
Morogoro	Kilosa	Gairo	79,441	47.9	52.1
		Kilosa	121,201	49.3	50.7
		Mikumi	101,608	51.3	48.7
	Morogoro	Morogoro Kusini	80,699	45.2	54.8
		Morogoro Kusini Mashariki	73,975	48.4	51.6
	Kilombero	Kilombero	214,305	50.9	49.1
	Ulanga	Ulanga Magharibi	67,860	48.0	52.0
		Ulanga Mashariki	47,605	47.9	52.1
	MorogoroMjini	MorogoroMjini	178,301	50.9	49.1
	Mvomero	Mvomero	157,588	50.1	49.9
Pwani	Bagamoyo	Bagamoyo	51,710	51.0	49.0
		Chalinze	98,382	48.9	51.1
	Kibaha	Kibaha Mjini	57,718	50.8	49.2
		Kibaha Vijijini	38,671	51.3	48.7
	Kisarawe	Kisarawe	65,109	50.0	50.0
	Mkuranga	Mkuranga	111,314	47.2	52.8
	Rufiji	Kibiti	66,315	46.0	54.0
		Rufiji	48,105	46.8	53.2
	Mafia	Mafia	25,049	52.2	47.8
Dar Es Salaam	Kinondoni	Kawe	190,544	51.4	48.6
		Kinondoni	275,869	50.3	49.7
		Ubungo	330,636	50.6	49.4
	Temeke	Kigamboni	217,631	50.2	49.8
		Temeke	315,499	50.7	49.3
	Ilala	Ilala	89,616	49.8	50.2
		Ukonga	366,495	50.7	49.3
Lindi	Kilwa	Kilwa Kaskazini	43,135	45.8	54.2
		Kilwa Kusini	42,561	47.7	52.3
	Lindi vijijini	Mchinga	52,088	46.4	53.6
		Mtama	92,636	45.6	54.4
	Nachingwea	Nachingwea	106,434	47.6	52.4
	Liwale	Liwale	45,489	48.3	51.7
	Ruangwa	Ruangwa	87,741	46.8	53.2
	Lindi Mjini	Lindi Mjini	38,109	49.3	50.7

Jedwali Na 8: Asilimia na Idadi ya Makadirio ya Wapiga Kura kwa Majimbo, 2010

			Asilimia ya Wapiga Kura		
Mkoa	Wilaya	Jimbo	Jumla	Me	Ke
Mtwara	Mtwara vijijini	Mtwara vijijini	123,520	45.8	54.2
	Newala	Newala	128,525	44.0	56.0
	Masasi	Nanyumbu	82,415	47.7	52.3
		Lulindi	71,991	46.6	53.4
		Masasi	121,309	48.1	51.9
	Tandahimba	Tandahimba	134,311	43.9	56.1
	Mtwara Mjini	Mtwara Mjini	69,373	49.8	50.2
Ruvuma	Tunduru	Tunduru	156,409	47.6	52.4
	Songea Vijijini	Peramiho	101,723	48.0	52.0
	Mbinga	Mbinga Magharibi	73,566	47.1	52.9
	Mbinga	Mbinga Mashariki	177,279	49.0	51.0
	Songea Mjini	Songea Mjini	95,435	48.3	51.7
	Namtumbo	Namtumbo	106,167	48.2	51.8
	Iringa	Iringa Vijijini	Ismani	58,482	50.0
Kalenga			85,051	46.5	53.5
Mufindi		Mufindi Kaskazini	81,719	47.1	52.9
		Mufindi Kusini	84,403	46.3	53.7
Makete		Makete	65,392	43.2	56.8
Njombe		Njombe Kaskazini	98,497	45.7	54.3
		Njombe Kusini	75,383	47.1	52.9
		Njombe Magharibi	90,503	44.1	55.9
Ludewa		Ludewa	76,403	45.2	54.8
Iringa Mjini		Iringa Mjini	88,002	48.7	51.3
Kilolo	Kilolo	117,219	48.5	51.5	
Mbeya	Chunya	Lupa	66,286	51.8	48.2
		Songwe	59,549	49.8	50.2
	Mbeya vijijini	Mbeya vijijini	151,451	45.0	55.0
	Kyela	Kyela	111,329	46.5	53.5
	Rungwe	Rungwe Magharibi	137,778	46.2	53.8
		Rungwe Mashariki	55,353	45.5	54.5
	Ileje	Ileje	65,382	44.8	55.2
	Mbozi	Mbozi Magharibi	151,169	45.6	54.4
		Mbozi Mashariki	145,085	46.6	53.4
	Mbarali	Mbarali	148,843	49.0	51.0
Mbeya Mjini	Mbeya Mjini	183,164	48.6	51.4	

Jedwali Na 8: Asilimia na Idadi ya Makadirio ya Wapiga Kura kwa Majimbo, 2010

Mkoa	Wilaya	Jimbo	Asilimia ya Wapiga Kura		
			Jumla	Me	Ke
Singida	Iramba	Iramba Magharibi	122,892	47.2	52.8
		Iramba Mashariki	93,772	46.6	53.4
	Singida vijijini	Singida Kaskazini	106,208	47.1	52.9
		Singida Kusini	124,383	47.9	52.1
	Manyoni	Manyoni Magharibi	44,579	49.9	50.1
		Manyoni Mashariki	88,697	47.6	52.4
	Singida Mjini	Singida Mjini	88,166	49.0	51.0
Tabora	Nzega	Bukene	97,619	47.3	52.7
		Nzega	147,928	47.7	52.3
	Igunga	Igunga	185,632	48.0	52.0
	Uyui	Igalula	55,303	48.0	52.0
		Tabora Kaskazini	88,607	48.4	51.6
	Urambo	Urambo Magharibi	99,391	49.2	50.8
		Urambo Mashariki	73,739	47.9	52.1
	Sikonge	Sikonge	75,161	49.5	50.5
	Tabora Mjini	Tabora Mjini	176,711	50.1	49.9
		Jumla	1,000,091	48.5	51.5
Rukwa	Nkasi	Nkasi	125,554	48.0	52.0
	Mpanda	Mpanda Kati	31,649	47.3	52.7
		Mpanda Magharibi	122,970	47.8	52.2
		Mpanda Mashariki	84,835	50.1	49.9
	Sumbawanga Mjini	Sumbawanga Mjini	92,274	47.8	52.2
	Sumbawanga Vijijini	Kwela	121,713	48.1	51.9
	Sumbawanga Vijijini	Kalambo	89,822	46.9	53.1
Kigoma	Kibondo	Buyungu	82,492	45.8	54.2
		Muhambwe	91,215	45.6	54.4
	Kasulu	Kasulu Magharibi	89,286	42.5	57.5
		Kasulu Mashariki	172,539	45.9	54.1
	Kigoma Vijijini	Kigoma Kaskazini	68,107	44.0	56.0
		Kigoma Kusini	135,301	47.3	52.7
	Kigoma Mjini	Kigoma Mjini	129,857	48.0	52.0

Jedwali Na 8: Asilimia na Idadi ya Makadirio ya Wapiga Kura kwa Majimbo, 2010

Mkoa	Wilaya	Jimbo	Asilimia ya Wapiga Kura		
			Jumla	Me	Ke
Shinyanga	Bariadi	Bariadi Magharibi	188,271	45.1	54.9
		Bariadi Mashariki	138,556	43.8	56.2
	Maswa	Maswa	181,811	46.4	53.6
	Shinyanga Vijijini	Solwa	162,873	47.2	52.8
		Kahama	204,225	49.5	50.5
		Msalala	156,670	49.2	50.8
		Bukombe	225,329	50.2	49.8
	Meatu	Kisesa	72,182	44.7	55.3
		Meatu	70,264	47.4	52.6
	Shinyanga Mjini	Shinyanga Mjini	100,468	48.9	51.1
Kagera	Karagwe	Kishapu	149,983	50.0	50.0
		Karagwe	116,997	48.5	51.5
		Kyerwa	111,204	47.8	52.2
		Bukoba Vijijini	136,310	45.5	54.5
	Misenyi	Nkenge	87,192	46.8	53.2
	Muleba	Muleba Kaskazini	83,567	51.3	48.7
		Muleba Kusini	151,454	51.0	49.0
	Biharamulo	Biharamulo Magharibi	85,745	49.9	50.1
	Chato	Biharamulo Mashariki	133,548	49.7	50.3
	Ngara	Ngara	172,199	47.9	52.1
Mwanza	Bukoba Mjini	Bukoba Mjini	77,554	51.8	48.2
	Ukerewe	Ukerewe	155,805	48.3	51.7
		Busega	94,872	45.4	54.6
	Magu	Magu Mjini	138,926	47.1	52.9
		Nyamagana	137,960	52.3	47.7
	Kwimba	Kwimba	89,529	46.2	53.8
		Sumve	77,984	46.1	53.9
	Sengerema	Buchosa	146,947	52.4	47.6
		Sengerema	137,977	48.9	51.1
	Geita	Busanda	152,519	50.0	50.0
		Geita	166,806	50.5	49.5
		Nyang'hwale	59,501	48.9	51.1
		Misungwi	138,597	47.6	52.4
	Ilemela	Ilemela	162,218	50.5	49.5

Jedwali Na 8: Asilimia na Idadi ya Makadirio ya Wapiga Kura kwa Majimbo, 2010

Mkoa	Wilaya	Jimbo	Asilimia ya Wapiga Kura		
			Jumla	Me	Ke
Mara	Tarime	Rorya	126,867	45.3	54.7
		Tarime	159,689	46.2	53.8
	Serengeti	Serengeti	94,066	45.7	54.3
	Musoma	Musoma Vijijini	187,608	46.2	53.8
	Bunda	Bunda	97,901	45.3	54.7
		Mwibara	56,868	47.7	52.3
	Musoma Mjini	Musoma Mjini	90,331	48.7	51.3
Manyara	Babati	Babati Vijijini	151,766	51.5	48.5
	Babati	Babati Mjini	39,997	49.9	50.1
	Hanang	Hanang	120,943	50.2	49.8
	Mbulu	Mbulu	139,645	49.6	50.4
	Simanjiro	Simanjiro	95,715	57.2	42.8
	Kiteto	Kiteto	85,999	49.6	50.4
Tanzania Bara		Jumla	20,445,725	48.2	51.8

Jedwali Na 8: Asilimia na Idadi ya Makadirio ya Wapiga Kura kwa Majimbo, 2010

Mkoa	Wilaya	Jimbo	Idadi ya Wapiga Kura	Asilimia	
				Me	Ke
Dodoma	Kondoa	Kondoa Kaskazini	121,051	48.5	51.5
		Kondoa Kusini	101,513	48.4	51.6
	Mpwapwa	Kibakwe	72,889	48.5	51.5
		Mpwapwa	77,308	47.5	52.5
	Kongwa	Kongwa	144,453	47.8	52.2
	Dodoma Mjini	Dodoma Mjini	259,247	49.1	50.9
	Bahi	Bahi	104,655	44.9	55.1
	Chamwino	Chilonwa	65,998	46.7	53.3
		Mtera	85,258	44.3	55.7
Arusha	Monduli	Monduli	62,108	46.1	53.9
	Longido	Longido	41,941	46.0	54.0
	Arumeru	Arumeru Magh.	185,046	47.1	52.9
		Arumeru Mash..	147,786	48.8	51.2
	Arusha	Arusha Mjini	207,972	50.4	49.6
	Karatu	Karatu	117,460	52.0	48.0
	Ngorongoro	Ngorongoro	69,514	44.7	55.3
Kilimanjaro	Rombo	Rombo	135,194	45.5	54.5
	Mwanga	Mwanga	74,622	46.2	53.8
		Same Magharibi	73,696	46.9	53.1
	Moshi vijijini	Same Mashariki	60,740	46.1	53.9
		Moshi vijijini	132,025	47.0	53.0
		Vunjo	130,994	47.3	52.7
	Hai	Hai	114,796	48.3	51.7
	Siha	Siha	62,332	49.4	50.6
	Moshi Mjini	Moshi Mjini	128,143	50.1	49.9
Tanga	Lushoto	Bumbuli	80,802	43.2	56.8
		Lushoto	64,338	41.6	58.4
		Mlalo	90,763	39.4	60.6
	Korogwe	Korogwe Mjini	40,733	48.8	51.2
		Korogwe Vijijini	132,771	47.9	52.1
	Muheza	Mkinga	66,742	48.3	51.7
		Muheza	117,146	50.1	49.9
	Tanga	Tanga Mjini	173,347	50.4	49.6
	Pangani	Pangani	31,256	50.1	49.9
	Handeni	Handeni	146,390	48.4	51.6
	Kilindi	Kilindi	86,947	48.1	51.9

Jedwali Na 8: Asilimia na Idadi ya Makadirio ya Wapiga Kura kwa Majimbo, 2010

Mkoa	Wilaya	Jimbo	Idadi ya Wapiga Kura	Asilimia		
				Me	Ke	
Morogoro	Kilosa	Gairo	79,441	47.9	52.1	
		Kilosa	121,201	49.3	50.7	
		Mikumi	101,608	51.3	48.7	
	Morogoro	Morogoro Kusini	80,701	45.2	54.8	
		Morogoro Kusini				
		Mashariki	73,975	48.4	51.6	
	Kilombero	Kilombero	214,305	50.9	49.1	
	Ulanga	Ulanga Magharibi	67,860	48.0	52.0	
		Ulanga Mashariki	47,605	47.9	52.1	
	Morogoro Mjini	Morogoro Mjini	178,301	50.9	49.1	
Mvomero	Mvomero	157,587	50.1	49.9		
Pwani	Bagamoyo	Bagamoyo	51,710	51.0	49.0	
		Chalinze	98,382	48.9	51.1	
	Kibaha	Kibaha Mjini	57,718	50.8	49.2	
		Kibaha Vijijini	38,671	51.3	48.7	
	Kisarawe	Kisarawe	65,109	50.0	50.0	
	Mkuranga	Mkuranga	111,314	47.2	52.8	
	Rufiji	Kibiti	66,315	46.0	54.0	
		Rufiji	48,105	46.8	53.2	
	Mafia	Mafia	25,049	52.2	47.8	
	D'Salaam	Kinondoni	Kawe	190,544	51.4	48.6
Kinondoni			275,869	50.3	49.7	
Ubungo			330,636	50.6	49.4	
Temeke		Kigamboni	217,631	50.2	49.8	
		Temeke	315,499	50.7	49.3	
Ilala		Ilala	89,616	49.8	50.2	
		Ukonga	366,495	50.7	49.3	
Lindi	Kilwa	Kilwa Kaskazini	43,135	45.8	54.2	
		Kilwa Kusini	42,561	47.7	52.3	
	Lindi vijijini	Mchinga	52,088	46.4	53.6	
		Mtama	92,636	45.6	54.4	
	Nachingwea	Nachingwea	106,434	47.6	52.4	
	Liwale	Liwale	45,489	48.3	51.7	
	Ruangwa	Ruangwa	87,741	46.8	53.2	
	Lindi Mjini	Lindi Mjini	38,109	49.3	50.7	

Jedwali Na 8: Asilimia na Idadi ya Makadirio ya Wapiga Kura kwa Majimbo, 2010

Mkoa	Wilaya	Jimbo	Idadi ya Wapiga Kura	Asilimia	
				Me	Ke
Mtwara	Mtwara Vijijini	Mtwara Vijijini	123,520	45.8	54.2
	Newala	Newala	128,525	44.0	56.0
	Masasi	Nanyumbu	82,415	47.7	52.3
		Lulindi	71,991	46.6	53.4
		Masasi	121,309	48.1	51.9
	Tandahimba	Tandahimba	134,311	43.9	56.1
	Mtwara Mjini	Mtwara Mjini	69,373	49.8	50.2
Ruvuma	Tunduru	Tunduru	156,409	47.6	52.4
	Songea Vijijini	Peramiho	101,723	48.0	52.0
	Mbinga	Mbinga Magharibi	73,566	47.1	52.9
	Mbinga	Mbinga Mashariki	177,279	49.0	51.0
	Songea Mjini	Songea Mjini	95,435	48.3	51.7
	Namtumbo	Namtumbo	106,167	48.2	51.8
Iringa	Iringa Vijijini	Ismani	58,482	50.0	50.0
		Kalenga	85,051	46.5	53.5
	Mufindi	Mufindi Kaskazini	81,719	47.1	52.9
		Mufindi Kusini	84,403	46.3	53.7
	Makete	Makete	65,392	43.2	56.8
	Njombe	Njombe Kaskazini	98,497	45.7	54.3
		Njombe Kusini	75,383	47.1	52.9
		Njombe Magharibi	90,503	44.1	55.9
	Ludewa	Ludewa	76,403	45.2	54.8
	Iringa Mjini	Iringa Mjini	88,002	48.7	51.3
	Kilolo	Kilolo	117,219	48.5	51.5
Mbeya	Chunya	Lupa	66,286	51.8	48.2
		Songwe	59,549	49.8	50.2
	Mbeya vijijini	Mbeya vijijini	151,451	45.0	55.0
	Kyela	Kyela	111,329	46.5	53.5
	Rungwe	Rungwe Magharibi	137,778	46.2	53.8
		Rungwe Mashariki	55,353	45.5	54.5
	Ileje	Ileje	65,382	44.8	55.2
	Mbozi	Mbozi Magharibi	151,169	45.6	54.4
		Mbozi Mashariki	145,085	46.6	53.4
	Mbarali	Mbarali	148,843	49.0	51.0
	Mbeya Mjini	Mbeya Mjini	183,164	48.6	51.4

Jedwali Na 8: Asilimia na Idadi ya Makadirio ya Wapiga Kura kwa Majimbo, 2010

Mkoa	Wilaya	Jimbo	Idadi ya Wapiga Kura	Asilimia	
				Me	Ke
Singida	Iramba	Iramba Magharibi	122,892	47.2	52.8
		Iramba Mashariki	93,772	46.6	53.4
	Singida vijijini	Singida Kaskazini	106,208	47.1	52.9
		Singida Kusini	124,383	47.9	52.1
		Manyoni			
	Manyoni	Magharibi	44,579	49.9	50.1
		Manyoni Mashariki	88,697	47.6	52.4
Tabora	Singida Mjini	Singida Mjini	88,166	49.0	51.0
	Nzega	Bukene	97,619	47.3	52.7
		Nzega	147,928	47.7	52.3
	Igunga	Igunga	185,632	48.0	52.0
		Igalula	55,303	48.0	52.0
	Uyui	Tabora Kaskazini	88,607	48.4	51.6
		Urambo	99,391	49.2	50.8
		Urambo Mashariki	73,739	47.9	52.1
	Sikonge	Sikonge	75,161	49.5	50.5
		Tabora Mjini	176,711	50.1	49.9
Rukwa	Nkasi	Nkasi	125,554	48.0	52.0
		Mpanda			
	Mpanda	Mpanda Kati	31,649	47.3	52.7
		Mpanda Magharibi	122,970	47.8	52.2
		Mpanda Mashariki	84,835	50.1	49.9
	Sumbawanga Mjini	Sumbawanga Mjini	92,274	47.8	52.2
	Sumbawanga Vijijini	Kwela	121,713	48.1	51.9
Kigoma	Sumbawanga Vijijini	Kalambo	89,822	46.9	53.1
	Kibondo	Buyungu	82,492	45.8	54.2
		Muhambwe	91,215	45.6	54.4
	Kasulu	Kasulu Magharibi	89,286	42.5	57.5
		Kasulu Mashariki	172,539	45.9	54.1
	Kigoma Vijijini	Kigoma Kaskazini	68,107	44.0	56.0
		Kigoma Kusini	135,301	47.3	52.7
	Kigoma Mjini	Kigoma Mjini	129,857	48.0	52.0

Jedwali Na 8: Asilimia na Idadi ya Makadirio ya Wapiga Kura kwa Majimbo, 2010

Mkoa	Wilaya	Jimbo	Idadi ya Wapiga Kura	Asilimia	
				Me	Ke
Shinyanga	Bariadi	Bariadi Magharibi	188,271	45.1	54.9
		Bariadi Mashariki	138,556	43.8	56.2
	Maswa	Maswa	181,811	46.4	53.6
	Shinyanga Vijijini	Solwa	162,873	47.2	52.8
	Kahama	Kahama	204,225	49.5	50.5
		Msalala	156,670	49.2	50.8
	Bukombe	Bukombe	225,329	50.2	49.8
	Meatu	Kisesa	72,182	44.7	55.3
		Meatu	70,264	47.4	52.6
	Shinyanga Mjini	Shinyanga Mjini	100,468	48.9	51.1
Kagera	Karagwe	Karagwe	116,997	48.5	51.5
		Kyerwa	111,204	47.8	52.2
	Bukoba Vijijini	Bukoba Vijijini	136,310	45.5	54.5
	Misenyi	Nkenge	87,192	46.8	53.2
	Muleba	Muleba Kaskazini	83,567	51.3	48.7
		Muleba Kusini	151,454	51.0	49.0
	Biharamulo	Biharamulo	85,745	49.9	50.1
		Magharibi			
	Chato	Biharamulo	133,548	49.7	50.3
		Mashariki			
	Ngara	Ngara	172,199	47.9	52.1
	Bukoba Mjini	Bukoba Mjini	77,554	51.8	48.2
Mwanza	Ukerewe	Ukerewe	155,805	48.3	51.7
	Magu	Busoga	94,871	45.4	54.6
		Magu Mjini	138,928	47.1	52.9
	Nyamagana	Nyamagana	137,960	52.3	47.7
	Kwimba	Kwimba	89,529	46.2	53.8
		Sumve	77,984	46.1	53.9
	Sengerema	Buchosa	146,946	52.4	47.6
		Sengerema	137,978	48.9	51.1
	Geita	Busanda	152,519	50.1	49.9
		Geita	166,806	50.5	49.5
		Nyang'hwale	59,502	48.9	51.1
		Misungwi	138,599	47.6	52.4
	Ilemela	Ilemela	162,218	50.5	49.5

Jedwali Na 8: Asilimia na Idadi ya Makadirio ya Wapiga Kura kwa Majimbo, 2010

Mkoa	Wilaya	Jimbo	Idadi ya Wapiga Kura	Asilimia	
				Me	Ke
Mara	Tarime	Rorya	126,867	45.3	54.7
		Tarime	159,689	46.2	53.8
	Serengeti	Serengeti	94,066	45.7	54.3
	Musoma	Musoma Vijijini	187,608	46.2	53.8
	Bunda	Bunda	97,901	45.3	54.7
		Mwibara	56,868	47.7	52.3
	Musoma Mjini	MusomaMjini	90,331	48.7	51.3
Manyara	Babati	Babati Vijijini	151,766	51.5	48.5
		Babati Mjini	39,997	49.9	50.1
	Hanang	Hanang	120,943	50.2	49.8
	Mbulu	Mbulu	139,645	49.6	50.4
	Simanjiro	Simanjiro	95,715	57.2	42.8
	Kiteto	Kiteto	85,999	49.6	50.4
Tanzania Bara		Jumla	20,445,726	48.2	51.8

Jedwali Na 9: Makadirio ya Idadi ya Wapiga Kura kwa Kata, 2010

Mkoa	Wilaya	Jimbo	Kata	Idadi ya Wapiga Kura		
				Jumla	Me	Ke
Dodoma	Kondoa	Kaskazini	Kisese	5,104	2,480	2,624
			Thawi	5,075	2,495	2,580
			Bereko	7,364	3,661	3,703
			Bumbuta	7,062	3,564	3,498
			Busi	7,676	3,614	4,062
			Changaa	7,278	3,688	3,590
			Haubi	6,304	3,006	3,298
			Kalamba	5,689	2,673	3,016
			Kikilo	4,514	2,175	2,339
			Kikore	5,517	2,786	2,731
			Kingale	5,012	2,364	2,648
			Kolo	4,133	1,953	2,180
			Kondoa Mjini	14,879	7,167	7,712
			Kwadelo	4,138	1,910	2,228
			Masange	6,382	3,157	3,225
			Mnenia	5,578	2,670	2,908
			Pahi	9,848	4,684	5,164
			Soera	3,451	1,663	1,788
			Suruke	6,048	3,001	3,047
			Jumla	121,052	58,711	62,341
	Kondoa	Kusini	Makorongo	6,959	3,299	3,660
			Chandama	12,471	6,117	6,354
			Chemba	6,414	3,114	3,300
			Dalai	6,789	3,193	3,596
			Farkwa	5,252	2,661	2,591
			Goima	9,814	4,744	5,070
			Gwandi	3,525	1,700	1,825
			Jangalo	10,461	4,981	5,480
			Kwamtoro	4,946	2,412	2,534
			Lalta	4,108	2,016	2,092
			Mondo	4,728	2,304	2,424
			Mpendo	2,935	1,390	1,545
			Mrijo	6,688	3,321	3,367
			Ovada	5,305	2,636	2,669
			Paranga	6,334	2,935	3,399
			Sanzawa	4,786	2,357	2,429
			Jumla	101,515	49,180	52,335

Jedwali Na 9: Makadirio ya Idadi ya Wapiga Kura kwa Kata, 2010

Mkoa	Wilaya	Jimbo	Kata	Idadi ya Wapiga Kura		
				Jumla	Me	Ke
Dodoma	Mpwapwa	Kibakwe	Ipera	7,620	3,647	3,973
			Rudi	11,689	5,956	5,733
			Mlunduzi	10,020	4,983	5,037
			Mbuga	4,480	2,155	2,325
			Hii	8,086	4,011	4,075
			Massa	5,638	2,717	2,921
			Kibakwe	11,320	5,419	5,901
			Luhundwa	8,351	3,836	4,515
			Wotta	5,687	2,606	3,081
			Jumla	72,891	35,330	37,561
	Mpwapwa	Mpwapwa	Berege	8,613	4,044	4,569
			Chunyu	10,752	5,000	5,752
			Godegode	4,331	2,076	2,255
			MpwapwaMjini	12,473	6,255	6,218
			Kimagai	7,892	3,747	4,145
			Matomondo	8,411	4,103	4,308
			Mazae	7,922	3,716	4,206
			Mima	9,822	4,524	5,298
			Vinghawe	7,092	3,279	3,813
			Jumla	77,308	36,744	40,564
	Kongwa	Kongwa	Pandambili	17,409	8,165	9,244
			Mkoka	16,060	7,846	8,214
			Kibaigwa	10,527	5,350	5,177
			Sagara	9,514	4,351	5,163
			Sejeli	6,997	3,361	3,636
			Njoge	9,652	4,848	4,804
			Mtanana	6,995	3,327	3,668
			Zoissa	5,777	2,900	2,877
			Hogoro	17,028	8,132	8,896
			Mlali	15,139	6,872	8,267
Morogoro	Morogoro	Morogoro	Iduo	4,719	2,137	2,582
			Chamkoroma	8,786	4,284	4,502
			Ugogoni	8,720	4,032	4,688
			Kongwa	7,127	3,458	3,669
			Jumla	144,450	69,063	75,387

Jedwali Na 9: Makadirio ya Idadi ya Wapiga Kura kwa Kata, 2010

Mkoa	Wilaya	Jimbo	Kata	Idadi ya Wapiga Kura		
				Jumla	Me	Ke
Dodoma	Dodoma Mjini	Dodoma Mjini	Kikuyu Kusini	3,600	1,705	1,895
			Hombolo	13,896	6,740	7,156
			Mpunguzi	11,084	4,920	6,164
			Nzuguni	7,735	3,636	4,099
			Uhuru	4,254	2,303	1,951
			Msalato	4,999	2,385	2,614
			Kiwanja cha			
			Ndege	9,805	4,726	5,079
			Makole	17,446	8,484	8,962
			Chamwino	35,833	17,979	17,854
			Madukani	2,511	1,297	1,214
			Mkonze	5,401	2,514	2,887
			Mtumba	9,621	4,501	5,120
			Makutupora	10,778	5,606	5,172
			Zuzu	3,762	1,686	2,076
			Viwandani	5,956	3,075	2,881
			Miyuji	14,156	7,067	7,089
			Kizota	13,892	6,890	7,002
			Majengo	6,774	3,312	3,462
			Hazina	11,021	6,230	4,791
			Kikuyu			
			Kaskazini	6,261	3,645	2,616
			Kilimani	4,280	2,158	2,122
			Tambuka Reli	7,804	3,810	3,994
			Dodoma Makulu	4,333	2,131	2,202
			Ng'ong'onah	6,132	2,900	3,232
			Kikombo	5,256	2,438	2,818
			Ipala	6,239	2,853	3,386
			Chihanga	6,868	3,195	3,673
			Mbalawala	5,505	2,599	2,906
			Nala	6,897	3,256	3,641
			Mbabala	7,147	3,229	3,918
			Jumla	259,246	127,270	131,976

Jedwali Na 9: Makadirio ya Idadi ya Wapiga Kura kwa Kata, 2010

Mkoa	Wilaya	Jimbo	Kata	Idadi ya Wapiga Kura		
				Jumla	Me	Ke
Dodoma	Bahi	Bahi	Mpalanga	4,727	2,002	2,725
			Ibihwa	5,602	2,501	3,101
			Mwitikira	3,171	1,357	1,814
			Lamaiti	5,505	2,460	3,045
			Ilindi	4,409	1,959	2,450
			Chibelela	4,962	2,117	2,845
			Ibugule	4,039	1,729	2,310
			Bahi	8,741	4,277	4,464
			Kigwe	8,384	3,751	4,633
			Makanda	3,278	1,510	1,768
			Mtitaa	3,874	1,722	2,152
			Chali	6,293	2,959	3,334
			Nondwa	6,811	3,023	3,788
			Mphamantwa	5,040	2,304	2,736
			Chikola	7,493	3,291	4,202
			Msisi	5,031	2,255	2,776
			Chipanga	4,480	1,884	2,596
			Zanka	4,971	2,317	2,654
			Babayu	4,391	1,994	2,397
			Mundemu	3,453	1,593	1,860
			Jumla	104,655	47,005	57,650
	Chamwino	Chilonwa	Manchali	5,500	2,514	2,986
			Ikowa	2,705	1,193	1,512
			Buigiri	7,644	3,432	4,212
			Membe	4,001	1,915	2,086
			Majeleko	3,635	1,709	1,926
			Chilonwa	3,847	1,807	2,040
			Haneti	5,935	2,822	3,113
			Segala	9,622	4,739	4,883
			Dabalo	7,817	3,739	4,078
			Msanga	4,850	2,212	2,638
			Msamalo	5,560	2,321	3,239
			Itiso	4,882	2,411	2,471
			Jumla	65,998	30,814	35,184

Jedwali Na 9: Makadirio ya Idadi ya Wapiga Kura kwa Kata, 2010

Mkoa	Wilaya	Jimbo	Kata	Idadi ya Wapiga Kura		
				Jumla	Me	Ke
Dodoma	Chamwino	Mtera	Igandu	6,205	2,694	3,511
			Mvumi Mission	8,912	3,811	5,101
			Mvumi Makulu	3,663	1,413	2,250
			Makang'wa	8,854	3,707	5,147
			Muungano	5,044	2,164	2,880
			Mlowa Bwawani	6,800	2,981	3,819
			Manzase	4,810	2,100	2,710
			Fufu	6,894	3,525	3,369
			Idifu	3,508	1,491	2,017
			Handali	4,748	2,019	2,729
			Mpwayumgu	5,533	2,381	3,152
			Nghambaku	3,579	1,837	1,742
			IringaMvumi	5,349	2,280	3,069
			Manda	5,253	2,508	2,745
			Huzi	3,548	1,661	1,887
			Chinugulu	2,557	1,212	1,345
			Jumla	85,257	37,784	47,473
Arusha	Monduli	Monduli	Engaruka	3,681	1,603	2,078
			Engutoto	3,307	1,652	1,655
			Esilalei	3,932	1,807	2,125
			Lolkisale	5,843	2,782	3,061
			Makuyuni	6,782	3,232	3,550
			Moita	3,825	1,555	2,270
			Monduli Juu	5,824	2,498	3,326
			Monduli Mjini	3,975	1,910	2,065
			Mto wa Mbu	10,936	5,633	5,303
			Selela	2,834	1,259	1,575
			Sepeko	11,169	4,729	6,440
			Jumla	62,108	28,660	33,448
Arusha	Longido	Longido	Engarenaibor	6,051	2,801	3,250
			Gelai Lumbwa	2,450	1,139	1,311
			Gelai Meirugoi	3,015	1,366	1,649
			Kitumbeine	7,573	3,367	4,206
			Longido	4,403	2,044	2,359
			Matale	1,785	873	912
			Namanga	7,621	3,442	4,179
			Ol -molog	6,301	3,039	3,262
			Tingatinga	2,742	1,240	1,502
			Jumla	41,941	19,311	22,630

Jedwali Na 9: Makadirio ya Idadi ya Wapiga Kura kwa Kata, 2010

Mkoa	Wilaya	Jimbo	Kata	Idadi ya Wapiga Kura		
				Jumla	Me	Ke
Arusha	Arumeru	Magharibi	Mateves	5,424	2,621	2,803
			Oldonyosambu	9,139	4,130	5,009
			Bangata	4,843	2,324	2,519
			Bwawani	5,322	2,582	2,740
			Ilkiding'a	9,069	3,933	5,136
			Kimnyaki	12,066	5,501	6,565
			Kiranyi	28,428	13,793	14,635
			Kisongo	3,986	1,778	2,208
			Mlangarini	7,052	3,400	3,652
			Moivo	16,396	8,329	8,067
			Moshono	8,143	3,922	4,221
			Murieti	12,824	7,037	5,787
			Musa	5,932	2,542	3,390
			Mwandeti	7,808	3,087	4,721
			Nduruma	6,278	2,972	3,306
			Oljoro	2,921	1,280	1,641
			Olkokola	9,834	3,725	6,109
			Oltroto	8,123	3,961	4,162
			Oltrumet	4,303	2,023	2,280
			Sokoni II	17,155	8,198	8,957
			Jumla	185,046	87,138	97,908
	Arumeru	Arumeru Mashariki	Kikatiti	8,367	4,049	4,318
			Nkoaranga	8,949	4,389	4,560
			Akheri	9,299	4,581	4,718
			Kikwe	6,340	3,179	3,161
			King'ori	13,215	6,422	6,793
			Leguruki	9,427	4,387	5,040
			Makiba	6,956	3,384	3,572
			Maji ya chai	12,489	6,027	6,462
			Maroroni	7,358	3,695	3,663
			Mbuguni	9,673	5,064	4,609
			Nkoarisambu	4,194	2,028	2,166
			Ngarenanyuki	10,270	5,039	5,231
			Poli	6,083	2,951	3,132
			Nkoanrua	9,829	4,787	5,042
			Singisi	5,974	2,860	3,114
			Songoro	6,181	2,872	3,309
			USA river	13,182	6,445	6,737
			Jumla	147,786	72,159	75,627

Jedwali Na 9: Makadirio ya Idadi ya Wapiga Kura kwa Kata, 2010

Mkoa	Wilaya	Jimbo	Kata	Idadi ya Wapiga Kura		
				Jumla	Me	Ke
Arusha	Arusha	Mjini	Daraja Mbili	16,661	8,497	8,164
			Sekei	7,247	3,564	3,683
			Elerai	28,522	14,327	14,195
			Engutoto	3,665	2,051	1,614
			Ngarenaro	11,784	5,896	5,888
			Baraa	3,950	1,994	1,956
			Kati	3,143	1,567	1,576
			Kaloleni	9,199	4,532	4,667
			Kimandolu	16,935	8,386	8,549
			Levolosi	9,788	4,936	4,852
			Oloirien	10,028	5,156	4,872
			Sokon I	28,627	14,604	14,023
			Themi	6,644	3,353	3,291
			Terrat	3,984	1,712	2,272
			Unga Ltd	14,448	7,306	7,142
			Sombetini	24,801	12,506	12,295
			Lemara	8,546	4,469	4,077
			Jumla	207,972	104,856	103,116
	Karatu	Karatu	Qurus	9,095	4,470	4,625
			Endamarariiek	12,797	6,335	6,462
			Endabash	6,558	3,291	3,267
			Buger	4,853	2,488	2,365
			Rhotia	12,452	6,384	6,068
			Mbulumbulu	11,113	5,670	5,443
			Daa	5,329	2,856	2,473
			Baray	11,972	6,703	5,269
			Kansay	7,085	3,562	3,523
			Mang'ola	12,790	7,568	5,222
			Oldeani	4,549	2,303	2,246
			Karatu	12,830	6,393	6,437
			Ganako	6,037	3,003	3,034
			Jumla	117,460	61,026	56,434
	Ngorongoro	Ngorongoro	Orgosorok	9,852	4,610	5,242
			Digodigo	6,395	2,880	3,515
			Oldonyo -			
			Sambu	1,872	829	1,043
			Pinyinyi	1,358	604	754
			Sale	1,358	604	754
			Malambo	5,033	2,188	2,845
			Nayobi	6,408	2,790	3,618
			Nainokanoka	7,650	3,243	4,407
			Olbalbal	3,927	1,677	2,250
			Ngorongoro	5,908	2,755	3,153

Jedwali Na 9: Makadirio ya Idadi ya Wapiga Kura kwa Kata, 2010

Mkoa	Wilaya	Jimbo	Kata	Idadi ya Wapiga Kura		
				Jumla	Me	Ke
Arusha	Ngorongoro	Ngorongoro	Enduleni	6,335	2,730	3,605
			Kakesio	2,335	927	1,408
			Arash r	4,218	1,901	2,317
			Ololosokwan	6,865	3,317	3,548
			Jumla	69,514	31,055	38,459
Kilimanjaro	Rombo	Rombo	Katangara/			
			Mrere	5,809	2,469	3,340
			Kelamfua			
			/Mokala	6,998	2,879	4,119
			Keni Aleni	5,033	2,248	2,785
			Keni Mengeni	4,493	2,075	2,418
			Kirongo/Samang			
			a	7,830	3,502	4,328
			Kirwa/Keni	3,933	1,687	2,246
			Kisale/			
			Msaranga	5,180	2,165	3,015
			Kitirima/			
			Kingachi	9,437	4,238	5,199
			Mahida/Holili	8,634	4,212	4,422
	Rombo	Rombo	Makiidi	4,809	2,115	2,694
			Mamsera	5,386	2,484	2,902
			Mengwe/			
			Manda	7,125	3,177	3,948
			Motamburu/			
			Kitendeni	7,025	3,830	3,195
			Mrao/Keryo	4,233	1,753	2,480
			Nanjara/Reha	12,711	5,966	6,745
			Olele	7,914	3,369	4,545
			Shimbi	7,773	3,576	4,197
			Tarakeha/			
			Motamburu	7,025	3,830	3,195
			Ubetu/Kahe	9,422	4,161	5,261
			Ushiri/ Ikuini	4,424	1,816	2,608
			Jumla	135,194	61,552	73,642
Kilimanjaro	Mwanga	Mwanga	Chomvu	4,414	1,924	2,490
			Jipe	2,158	1,067	1,091
			Kifula	4,649	2,003	2,646
			Kighare	3,625	1,570	2,055
			Kileo	7,305	3,646	3,659
			Kilomeni	2,789	1,323	1,466
			Kirongwe	2,742	1,218	1,524
			Kirya	2,960	1,500	1,460
			Kwako	4,818	2,306	2,512
			Lang` Ata	5,749	2,911	2,838

Jedwali Na 9: Makadirio ya Idadi ya Wapiga Kura kwa Kata, 2010

Mkoa	Wilaya	Jimbo	Kata	Idadi ya Wapiga Kura		
				Jumla	Me	Ke
Kilimanjaro	Mwanga	Mwanga	Lembeni	9,568	4,552	5,016
			Msangeni	3,912	1,637	2,275
			Mwanga	9,534	4,376	5,158
			Mwaniko	4,403	1,906	2,497
			Ngujini	1,665	720	945
			Shighatini	4,331	1,853	2,478
			Jumla	74,622	34,512	40,110
Kilimanjaro	Same	Same Magharibi	Chome	3,089	1,451	1,638
			Hedaru	13,621	6,232	7,389
			Kisiwani	4,751	2,194	2,557
			Makanya	5,887	2,783	3,104
			Mhezi	2,798	1,342	1,456
			Mshewa	3,602	1,708	1,894
			Msindo	3,717	1,714	2,003
			Mwembe	5,161	2,464	2,697
			Njoro	4,558	2,174	2,384
			Ruvu	5,689	2,859	2,830
			Same	13,255	6,114	7,141
			Suji	4,228	1,926	2,302
			Vudee	3,340	1,600	1,740
			Jumla	73,696	34,561	39,135
	Same	Same Mashariki	Bendera	2,482	1,141	1,341
			Bombo	3,115	1,451	1,664
			Bwambo	4,537	1,963	2,574
			Kihurio	5,622	2,624	2,998
			Kirangare	2,618	1,153	1,465
			Maore	7,912	3,758	4,154
			Mpinji	3,554	1,594	1,960
			Mtii	5,992	2,728	3,264
			Myamba	5,443	2,562	2,881
			Ndungu	9,949	4,764	5,185
			Vuje	5,350	2,452	2,898
			Vunta	4,166	1,828	2,338
			Jumla	60,740	28,018	32,722

Jedwali Na 9: Makadirio ya Idadi ya Wapiga Kura kwa Kata, 2010

Mkoa	Wilaya	Jimbo	Kata	Idadi ya Wapiga Kura		
				Jumla	Me	Ke
Kilimanjaro	Moshi Vijijini	Moshi Vijijini	Arusha Chini	11,155	6,411	4,744
			Kibosho Kati	5,653	2,190	3,463
			Kibosho			
			Magharibi	12,089	5,545	6,544
			Kibosho			
			Mashariki	7,103	3,109	3,994
			Kimochi	8,993	4,510	4,483
			Kindi	10,892	5,068	5,824
			Kirima	5,843	2,554	3,289
			Mabogini	14,520	7,340	7,180
			Mbokomu	8,466	3,857	4,609
			Okaoni	5,723	2,154	3,569
			Old Moshi			
			Magharibi	6,080	2,889	3,191
			Old Moshi			
			Mashariki	5,100	2,499	2,601
			Uru Kaskazini	6,349	2,733	3,616
			Uru Kusini	11,969	5,682	6,287
			Uru Mashariki	8,871	4,126	4,745
			Uru Shimbwe	3,219	1,424	1,795
			Jumla	132,025	62,091	69,934
	Moshi Vijijini	Vunjo	Kahe	10,022	5,103	4,919
			Kahe Mashariki	5,497	2,776	2,721
			Kilema			
			Kaskazini	5,452	2,585	2,867
			Kilema Kati	3,482	1,505	1,977
			Kilema Kusini	10,952	5,273	5,679
			Kirua Vunjo			
			Kusini	10,558	5,092	5,466
			Kirua Vunjo			
			Magharibi	7,083	3,179	3,904
			Kirua Vunjo			
			Mashariki	4,962	2,319	2,643
			Makuyuni	11,831	5,672	6,159
			Mamba			
			Kaskazini	5,511	2,511	3,000
			Mamba Kusini	6,216	2,937	3,279
			Marangu			
			Magharibi	10,482	4,622	5,860
			Marangu			
			Mashariki	14,731	6,773	7,958
			Mwika			
			Kaskazini	12,211	5,823	6,388
			Mwika Kusini	12,004	5,727	6,277
			Jumla	130,994	61,897	69,097

Jedwali Na 9: Makadirio ya Idadi ya Wapiga Kura kwa Kata, 2010

Mkoa	Wilaya	Jimbo	Kata	Idadi ya Wapiga Kura		
				Jumla	Me	Ke
Kilimanjaro	Hai	Hai	Hai Mjini	14,176	6,788	7,388
			Machame			
			Kaskazini	14,823	7,197	7,626
			Machame Kusini	15,242	7,822	7,420
			Machame			
			Magharibi	3,693	1,706	1,987
			Machame			
			Mashariki	14,079	6,471	7,608
			Machame Uroki	6,508	3,123	3,385
			Masama Kusini	5,551	2,678	2,873
			Masama			
			Magharibi	13,033	6,172	6,861
			Masama			
			Mashariki	16,142	7,637	8,505
			Masama			
			Rundugai	11,549	5,859	5,690
			Jumla	114,796	55,453	59,343
	Siha	Siha	Siha Kaskazini	7,768	3,800	3,968
			Siha Kati	31,183	14,901	16,282
			Siha Magharibi	13,758	7,421	6,337
			Siha Mashariki	9,623	4,665	4,958
			Jumla	62,332	30,787	31,545
	Moshi Mjini	Moshi Mjini	Bondeni	4,365	2,224	2,141
			Kaloleni	4,882	2,586	2,296
			Karanga	7,361	4,292	3,069
			Kiborloni	6,244	3,016	3,228
			Kilimanjaro	5,583	2,801	2,782
			Kiusa	5,364	2,791	2,573
			Korongoni	15,053	7,218	7,835
			Longuo "B"	5,359	2,566	2,793
			Majengo	17,448	8,567	8,881
			Mawenzi	1,934	948	986
			Mji Mpya	9,962	4,915	5,047
			Msaranga	7,495	3,657	3,838
			Njoro	9,431	4,924	4,507
			Pasua	17,612	8,864	8,748
			Rau	10,050	4,877	5,173
			Jumla	128,143	64,246	63,897

Jedwali Na 9: Makadirio ya Idadi ya Wapiga Kura kwa Kata, 2010

Mkoa	Wilaya	Jimbo	Kata	Idadi ya Wapiga Kura		
				Jumla	Me	Ke
Tanga	Lushoto	Bumbuli	Tamota	9,030	3,892	5,138
			Mgwashi	9,935	4,338	5,597
			Bumbuli	9,702	4,093	5,609
			Mamba	5,851	2,505	3,346
			Baga	3,773	1,669	2,104
			Funta	5,678	2,269	3,409
			Mayo	6,603	2,933	3,670
			Mbuzii	3,395	1,411	1,984
			Vuga	8,853	3,697	5,156
			Mponde	5,621	2,546	3,075
			Soni	7,148	3,215	3,933
			Milingano	5,212	2,315	2,897
			Jumla	80,801	34,883	45,918
	Lushoto	Lushoto	Lushoto	15,068	6,774	8,294
			Kwai	6,541	2,900	3,641
			Malibwi	12,812	4,947	7,865
			Ubiri	9,168	3,875	5,293
			Mlola	6,818	2,579	4,239
			Makanya	5,225	2,065	3,160
			Gare	6,858	3,001	3,857
			Ngwelo	1,848	610	1,238
			Jumla	64,338	26,751	37,587
	Lushoto	Mlalo	Mbaramo	4,793	2,003	2,790
			Shume	15,648	6,499	9,149
			Hemtaye	4,141	1,556	2,585
			Mnazi	4,943	2,060	2,883
			Lunguza	3,887	1,619	2,268
			Malindi	14,611	6,104	8,507
			Mtae	6,390	2,181	4,209
			Rangwi	6,882	2,685	4,197
			Mlalo	8,595	3,297	5,298
			Sunga	9,612	3,311	6,301
			Mng'aro	2,923	1,258	1,665
			Mwangoi	8,338	3,225	5,113
			Jumla	90,763	35,798	54,965

Jedwali Na 9: Makadirio ya Idadi ya Wapiga Kura kwa Kata, 2010

Mkoa	Wilaya	Jimbo	Kata	Idadi ya Wapiga Kura		
				Jumla	Me	Ke
Tanga	Muheza	Mkinga	Daluni	3,486	1,719	1,767
			Moa	4,292	1,979	2,313
			Mtimbwani	2,657	1,251	1,406
			Kigongoi	3,859	1,831	2,028
			Mhinduro	8,500	4,323	4,177
			Duga	7,019	3,302	3,717
			Gombero	6,989	3,429	3,560
			Kwale	2,356	1,160	1,196
			Manza	3,456	1,552	1,904
			Maramba	16,865	8,188	8,677
			Mkinga	4,449	2,019	2,430
			Mwakijembe	2,813	1,457	1,356
			Jumla	66,741	32,210	34,531
	Muheza	Muheza	Lusanga	6,428	3,037	3,391
			Bwembwera	2,943	1,419	1,524
			Kisiwani	8,965	4,717	4,248
			Songa	5,540	2,815	2,725
			Kicheba	3,340	1,609	1,731
			Kigombe	3,649	1,850	1,799
			Kilulu	4,469	2,173	2,296
			Kwafungo	5,958	3,034	2,924
			Magoroto	3,049	1,512	1,537
			Misalai	8,429	4,271	4,158
			Mtindiro	6,154	3,321	2,833
			Potwe	3,392	1,699	1,693
			Magila	3,622	1,720	1,902
			Majengo	7,591	3,712	3,879
			Masuguru	6,414	3,150	3,264
			Mbaramo	4,332	2,133	2,199
			Misozwe	3,171	1,643	1,528
			Mkuzi	4,882	2,360	2,522
			Ngomeni	4,833	2,397	2,436
			Nkumba	6,920	3,344	3,576
			Pande	5,132	2,607	2,525
			Tingeni	3,222	1,553	1,669
			Zirai	4,713	2,585	2,128
			Jumla	117,148	58,661	58,487

Jedwali Na 9: Makadirio ya Idadi ya Wapiga Kura kwa Kata, 2010

Mkoa	Wilaya	Jimbo	Kata	Idadi ya Wapiga Kura		
				Jumla	Me	Ke
Tanga	Tanga	Tanga Mjini	Mzizima	6,378	3,333	3,045
			Msambweni	8,366	4,027	4,339
			Ngamiani			
			Kaskazini	3,412	1,662	1,750
			Ngamiani Kati	4,562	2,356	2,206
			Nguvumali	12,895	6,645	6,250
			Makorora	13,035	6,458	6,577
			Marungu	1,409	673	736
			Tangasisi	6,955	3,421	3,534
			Kiomoni	3,512	1,777	1,735
			Pongwe	7,093	3,607	3,486
			Chumbageni	11,822	5,964	5,858
			Majengo	6,906	3,351	3,555
			Mabokweni	2,447	1,224	1,223
			Chongoleani	2,280	1,091	1,189
			Duga	9,393	4,697	4,696
			Mwanzange	5,805	2,833	2,972
			Usagara	9,225	4,512	4,713
			Mzingani	16,131	8,232	7,899
			Mabawa	19,197	9,646	9,551
Tanga	Tanga	Tanga Mjini	Tongoni	2,394	1,227	1,167
			Maweni	5,886	3,144	2,742
			Kirare	2,719	1,417	1,302
			Central	4,926	2,740	2,186
			Ngamiani			
			Kusini	6,601	3,323	3,278
			Jumla	173,349	87,360	85,989
	Pangani	Pangani	Bweni	899	467	432
			Bushiri	3,203	1,664	1,539
			Ubangaa	1,644	843	801
			Kipumbwi	2,939	1,573	1,366
			Madanga	2,276	1,110	1,166
			Kimang'a	1,949	1,016	933
			Pangani			
			Mashariki	2,705	1,389	1,316
			Pangani			
			Magharibi	4,036	1,923	2,113
			Mwera	2,774	1,369	1,405
			Tungamaa	1,394	661	733
			Mikinguni	2,305	1,118	1,187
			Mkwaja	2,508	1,294	1,214
			Mkalamo	2,625	1,248	1,377
			Jumla	31,257	15,675	15,582

Jedwali Na 9: Makadirio ya Idadi ya Wapiga Kura kwa Kata, 2010

Mkoa	Wilaya	Jimbo	Kata	Idadi ya Wapiga Kura		
				Jumla	Me	Ke
Tanga	Handeni	Handeni	Chanika	19,718	9,299	10,419
			Kabuku	5,910	2,865	3,045
			Kang'ata	5,224	2,644	2,580
			Kiva	4,052	1,892	2,160
			Komkonga	6,054	2,745	3,309
			Kwaluguru	5,967	2,822	3,145
			Kwamatuku	4,249	2,221	2,028
			Kwamsisi	5,119	2,541	2,578
			Kwankonje	8,500	4,108	4,392
			Kwasunga	3,010	1,402	1,608
			Kwedizinga	7,261	3,850	3,411
			Mazingira	6,316	2,976	3,340
			Mgambo	9,011	4,888	4,123
			Misima	7,017	3,178	3,839
			Mkata	11,981	5,651	6,330
			Ndolwa	8,996	4,256	4,740
			Segera	9,211	4,520	4,691
			Sindeni	7,089	3,363	3,726
			Vibaoni	11,705	5,703	6,002
			Jumla	146,390	70,924	75,466
	Kilindi	Kilindi	Pagwi	5,325	2,685	2,640
			Kwediboma	7,688	3,685	4,003
			Kimbe	4,003	2,046	1,957
			Negero	3,963	1,932	2,031
			Kikunde	7,500	3,624	3,876
			Lwande	5,698	2,897	2,801
			Masagalu	5,007	2,427	2,580
			Kisangasa	3,645	1,735	1,910
			Saunyi	1,610	692	918
			Jaila	6,511	3,023	3,488
			Mkindi	3,966	1,781	2,185
			Songe	6,358	2,964	3,394
			Mvungwe	14,160	6,618	7,542
			Msanja	6,941	3,268	3,673
			Kilindi	4,573	2,403	2,170
			Jumla	86,948	41,780	45,168

Jedwali Na 9: Makadirio ya Idadi ya Wapiga Kura kwa Kata, 2010

Mkoa	Wilaya	Jimbo	Kata	Idadi ya Wapiga Kura		
				Jumla	Me	Ke
Morogoro	Kilosa	Gairo	Chagongwe	3,909	1,865	2,044
			Chakwale	15,570	7430	8140
			Chanjale	7,251	3,548	3,703
			Gairo	22,376	10,684	11,692
			Iyogwe	9,579	4,608	4,971
			Kibedya	8,033	3,713	4,320
			Mandege	4,144	2,268	1,876
			Rubeho	8,579	3,965	4,614
			Jumla	79,441	38,081	41,360
	Kilosa	Kilosa	Berega	8,386	4,133	4,253
			Chanzuru	8,517	4,178	4,339
			Dumila	12,211	6,055	6,156
			Kasiki	4,282	2,235	2,047
			Kidete	6,477	3,347	3,130
			Kimamba 'A'	3,634	1,673	1,961
			Kimamba 'B'	3,766	1,866	1,900
			Lumbiji	3,360	1,707	1,653
			Lumuna	6,816	3,414	3,402
			Magole	10,949	5,511	5,438
			Magomeni	5,749	2,747	3,002
			Magubike	8,802	4,378	4,424
			Mamboya	11,598	5,683	5,915
			Mbumi	3,002	1,422	1,580
			Mkwatani	5,119	2,314	2,805
			Msowero	10,296	5,144	5,152
			Rudewa	8,237	3,954	4,283
			Jumla	121,201	59,761	61,440
	Kilosa	Mikumi	Kidodi	27,387	14,552	12,835
			Kilangali	4,299	2,072	2,227
			Kisanga	6,644	3,538	3,106
			Mabwerebwere	10,718	5,135	5,583
			Malolo	6,127	3,364	2,763
			Masanze	4,259	2,218	2,041
			Mikumi	10,821	5,539	5,282
			Ruhembe	9,508	4,921	4,587
			Ulaya	8,174	3,988	4,186
			Uleling'ombe	1,997	974	1,023
			Vidunda	5,765	2,898	2,867
			Zombo	5,909	2,909	3,000
			Jumla	101,608	52,108	49,500

Jedwali Na 9: Makadirio ya Idadi ya Wapiga Kura kwa Kata, 2010

Mkoa	Wilaya	Jimbo	Kata	Idadi ya Wapiga Kura		
				Jumla	Me	Ke
Morogoro	Morogoro	Morogoro Kusini	Bwakira juu	2,991	1,250	1,741
			Kisaki	7,477	3,548	3,929
			Singisa	5,810	2,507	3,303
			Bwakira chini	6,810	3,154	3,656
			Mnganzi	4,971	2,331	2,640
			Kasanga	5,403	2,285	3,118
			Kolero	5,336	2,340	2,996
			Mvuha	5,913	2,763	3,150
			Lundi	5,775	2,609	3,166
			Mtombozi	4,899	2,150	2,749
			Kisemu	8,298	3,864	4,434
			KibungoJuu	3,576	1,593	1,983
			Kibogwa	4,296	1,855	2,441
			Selembala	3,331	1,576	1,755
			Tawa	5,813	2,656	3,157
			Jumla	80,699	36,481	44,218
	Morogoro	Morogoro Kusini Mashariki	Mkambalani			
			/Kingolwira	6,105	3,132	2,973
			Mikese	10,949	5,602	5,347
			Mkuyuni	10,718	4,802	5,916
			Kiroka	12,279	5,689	6,590
			Tegetero	3,589	1,630	1,959
			Ngerengere	10,917	5,341	5,576
			Kidugalo	6,216	3,048	3,168
			Tununguo	3,398	1,912	1,486
			Mkulazi	3,009	1,439	1,570
			Kinole	6,795	3,183	3,612
			Jumla	73,975	35,778	38,197
	Kilombero	Kilombero	Mlimba	22,360	11,287	11,073
			Utengule	3,824	1,999	1,825
			Uchindile	1,280	630	650
			Mchombe	17,157	9,149	8,008
			Mbingu	8,527	4,674	3,853
			Mofu	2,744	1,394	1,350
			Ifakara	33,644	16,466	17,178
			Lumemo	10,707	5,060	5,647
			Idete	9,146	4,770	4,376
			Kisawasawa	5,814	3,030	2,784
			Mkula	5,688	2,835	2,853
			Sanje	6,422	3,352	3,070
			Chisano	2,133	1,168	965

Jedwali Na 9: Makadirio ya Idadi ya Wapiga Kura kwa Kata, 2010

Mkoa	Wilaya	Jimbo	Kata	Idadi ya Wapiga Kura		
				Jumla	Me	Ke
Morogoro	Kilombero	Kilombero	Kibaoni	13,281	6,386	6,895
			Kiberege	11,266	5,723	5,543
			Kidatu	26,587	13,933	12,654
			Masagati	3,520	1,750	1,770
			Mang'ula	19,655	9,937	9,718
			Chita	10,550	5,558	4,992
			Jumla	214,305	109,101	105,204
	Ulanga	Ulanga Magharibi	Kichangani	3,115	1,483	1,632
			Lupiro	6,646	3,196	3,450
			Mtimbira	6,569	3,087	3,482
			Itete	8,703	4,122	4,581
			Sofi	3,847	1,868	1,979
			Biro	2,447	1,189	1,258
			Malinyi	15,402	7,143	8,259
			Ngoheranga	2,405	1,135	1,270
			Minepa	7,609	3,981	3,628
			Usangule	5,637	2,672	2,965
			K/Mpepo	1,682	784	898
			Iragua	3,798	1,891	1,907
			Jumla	67,860	32,551	35,309
	Ulanga	Ulanga Mashariki	Vigoi	7,625	3,577	4,048
			Msogezi	3,009	1,534	1,475
			Isongo	3,813	1,870	1,943
			Sali	2,207	1,080	1,127
			Euga	2,128	1,025	1,103
			Lukande	1,175	588	587
			Mbuga	3,706	1,808	1,898
			Mahenge	5,634	2,720	2,914
			C/Mbola	2,901	1,362	1,539
			Mwaya	4,661	2,150	2,511
			Ilonga	5,922	2,781	3,141
			Ruaha	4,824	2,296	2,528
			Jumla	47,605	22,791	24,814

Jedwali Na 9: Makadirio ya Idadi ya Wapiga Kura kwa Kata, 2010

Mkoa	Wilaya	Jimbo	Kata	Idadi ya Wapiga Kura		
				Jumla	Me	Ke
Morogoro	Morogoro Mjini	Morogoro Mjini	Bigwa	4,544	2,351	2,193
			Boma	6,910	3,635	3,275
			Kichangani	10,421	5,223	5,198
			Kihonda	9,191	4,960	4,231
			Kilakala	11,248	5,611	5,637
			Kingo	3,419	1,833	1,586
			Kingolwira	7,431	3,872	3,559
			Mafiga	11,720	5,911	5,809
			Mazimbu	41,562	21,221	20,341
			Mbuyuni	6,541	3,266	3,275
			MjiMkuu	5,070	2,613	2,457
			MjiMpya	8,087	4,003	4,084
			Mlimani	4,934	2,502	2,432
			Mwembesongo	21,839	11,099	10,740
			Mzinga	5,289	2,654	2,635
			SabaSaba	2,436	1,238	1,198
			SultaniArea	2,537	1,300	1,237
			Uwanja wa			
			Ndege	9,170	4,568	4,602
			Uwanja wa Taifa	5,952	2,925	3,027
			Jumla	178,301	90,785	87,516
	Mvomero	Mvomero	Kikeo	7,226	3,202	4,024
			Bunduki	3,875	1,746	2,129
			Tchenzema	5,206	2,229	2,977
			Mvomero	16,746	8,330	8,416
			Kanga	8,996	4,840	4,156
			Mtibwa	19,973	11,229	8,744
			Sungaji	8,514	4,177	4,337
			Diongoya	10,219	5,175	5,044
			Hembeti	11,336	5,656	5,680
			Kibati	9,955	4,878	5,077
			Doma	6,358	3,189	3,169
			Mzumbe	10,040	4,972	5,068
			Mlali	11,807	5,865	5,942
			Langali	5,188	2,424	2,764
			Mhonda	10,101	5,086	5,015
			Maskati	5,889	2,928	2,961
			Melela	6,159	2,961	3,198
			Jumla	157,588	78,887	78,701

Jedwali Na 9: Makadirio ya Idadi ya Wapiga Kura kwa Kata, 2010

Mkoa	Wilaya	Jimbo	Kata	Idadi ya Wapiga Kura		
				Jumla	Me	Ke
Pwani	Bagamoyo	Bagamoyo	Dunda	10,739	5,341	5,398
			Magomeni	13,653	6,957	6,696
			Yombo	4,417	2,178	2,239
			Kiromo	3,478	1,793	1,685
			Zinga	10,491	5,627	4,864
			Vigwaza	8,932	4,453	4,479
			Jumla	51,710	26,349	25,361
	Bagamoyo	Chalinze	Miono	11,721	5,622	6,099
			Mkange	6,180	3,171	3,009
			Chalinze	22,439	10,770	11,669
			Lugoba	10,379	5,022	5,357
			Mbwewe	11,257	5,451	5,806
			Kibindu	5,010	2,565	2,445
			Msata	5,829	2,907	2,922
			Ubenazomozi	10,289	4,974	5,315
			Kiwangwa	9,731	4,943	4,788
			Talawanda	5,547	2,692	2,855
			Jumla	98,382	48,117	50,265
	Kibaha	Kibaha Mjini	Kibaha	15,740	7,872	7,868
			Mailimoja	10,178	5,256	4,922
			Tumbi	24,226	12,438	11,788
			Visiga	7,574	3,776	3,798
			Jumla	57,718	29,342	28,376
	Kibaha	Vijijini	Kwala	2,584	1,325	1,259
			Magindu	5,358	2,620	2,738
			Mlandizi	21,690	11,164	10,526
			Ruvu	4,414	2,214	2,200
			Soga	4,625	2,511	2,114
			Jumla	38,671	19,834	18,837

Jedwali Na 9: Makadirio ya Idadi ya Wapiga Kura kwa Kata, 2010

Mkoa	Wilaya	Jimbo	Kata	Idadi ya Wapiga Kura		
				Jumla	Me	Ke
Pwani	Kisarawe	Kisarawe	Kisarawe	8,353	4,384	3,969
			Msimbu	6,173	2,980	3,193
			Masaki	4,081	2,046	2,035
			Kibuta	6,334	3,337	2,997
			Marumbo	4,062	1,917	2,145
			Maneromango	5,899	2,815	3,084
			Msanga	3,226	1,531	1,695
			Marui	2,612	1,306	1,306
			Cholesamvula	4,915	2,413	2,502
			Vikumbulu	2,390	1,199	1,191
	Kisarawe	Kisarawe	Mafinzi	3,780	1,984	1,796
			Kuruhi	1,824	900	924
			Mzenga	3,502	1,678	1,824
			Vihingo	2,560	1,284	1,276
			Kiluvya	5,398	2,758	2,640
			Jumla	65,109	32,532	32,577
	Mkuranga	Mkuranga	Mkuranga	15,350	7,088	8,262
			Tambani	8,543	4,035	4,508
			Vikindu	14,424	7,184	7,240
			Mbezi	5,022	2,337	2,685
			Shungubweni	1,645	789	856
			Kisiju	8,659	4,349	4,310
			Magawa	5,082	2,492	2,590
			Kitomondo	6,602	2,966	3,636
			Lukanga	6,759	3,097	3,662
			Nyamato	7,014	3,274	3,740
			Kimanzichana	10,531	4,767	5,764
			Mkamba	8,155	3,739	4,416
			Panzuo	3,490	1,808	1,682
			Bupu	3,248	1,621	1,627
			Mwalusembe	6,790	2,954	3,836
			Jumla	111,314	52,500	58,814
	Rufiji	Kibiti	Kibiti	17,452	8,193	9,259
			Mbuchi	3,420	1,514	1,906
			Bungu	14,421	6,353	8,068
			Mahege	5,591	2,597	2,994
			Maparoni	3,263	1,576	1,687
			Mtunda	4,010	1,821	2,189
			Ruaruke	4,370	1,906	2,464
			Kiongoroni	2,804	1,381	1,423
			Mchukwi	6,227	2,675	3,552
			Salale	4,757	2,474	2,283
			Jumla	66,315	30,490	35,825

Jedwali Na 9: Makadirio ya Idadi ya Wapiga Kura kwa Kata, 2010

Mkoa	Wilaya	Jimbo	Kata	Idadi ya Wapiga Kura		
				Jumla	Me	Ke
Pwani	Rufiji	Rufiji	Mbwara	4,002	1,848	2,154
			Chumbi	7,439	3,383	4,056
			Ikwiriri	6,476	3,072	3,404
			Mkongo	2,873	1,319	1,554
			Mwaseni	3,872	1,878	1,994
			Ngorongo	7,243	3,360	3,883
			Utete	7,568	3,694	3,874
			Mgomba	3,541	1,609	1,932
			Umwe	5,091	2,333	2,758
			Jumla	48,105	22,496	25,609
	Mafia	Mafia	Kirongwe	3,038	1,539	1,499
			Kanga	1,939	986	953
			Baleni	5,345	2,837	2,508
			Miburani	2,564	1,305	1,259
			Kiegeani	2,159	1,136	1,023
			Kilindoni	8,060	4,246	3,814
			Jibondo	1,944	1,037	907
			Jumla	25,049	13,086	11,963
D'Salaam	Kinondoni	Kawe	Bunju	13,176	6,808	6,368
			Kawe	70,876	36,245	34,631
			Kunduchi	52,288	27,583	24,705
			Mbweni	1,960	1,069	891
			Mikocheni	20,206	10,147	10,059
			Msasani	32,038	16,109	15,929
			Jumla	190,544	97,961	92,583
	Kinondoni	Kinondoni	Hananasif	24,183	12,203	11,980
			Kigogo	27,185	13,734	13,451
			Kijitonyama	35,409	17,531	17,878
			Kinondoni	16,304	8,046	8,258
			Magomeni	16,528	8,418	8,110
			Makumbusho	42,643	21,545	21,098
			Mwananyamala	32,633	16,114	16,519
			Mzimuni	18,262	9,258	9,004
			Ndugumbi	27,238	13,627	13,611
			Tandale	35,484	18,363	17,121
			Jumla	275,869	138,839	137,030

Jedwali Na 9: Makadirio ya Idadi ya Wapiga Kura kwa Kata, 2010

Mkoa	Wilaya	Jimbo	Kata	Idadi ya Wapiga Kura		
				Jumla	Me	Ke
D'Salaam	Kinondoni	Ubungo	Goba	4,886	2,623	2,263
			Kibamba	10,951	5,658	5,293
			Kimara	45,623	23,130	22,493
			Mabibo	54,566	27,644	26,922
			Makuburi	27,351	13,704	13,647
			Makurumla	40,732	20,821	19,911
			Manzese	48,191	24,882	23,309
			Mbezi	20,912	10,817	10,095
			Mburahati	16,238	8,143	8,095
			Sinza	28,363	13,603	14,760
			Ubungo	32,823	16,287	16,536
			Jumla	330,636	167,312	163,324
	Temeke	Kigamboni	Chamazi	4,884	2,392	2,492
			Charambe	57,364	28,281	29,083
			Kibada	1,784	857	927
			Kigamboni	26,079	13,448	12,631
			Kimbiji	2,027	1,099	928
			Kisarawe Ii	2,389	1,270	1,119
			Mbagala	48,266	24,246	24,020
			Mbagala Kuu	49,192	24,688	24,504
			Mjimwema	5,405	2,866	2,539
			Pemba Mnazi	2,751	1,397	1,354
			Somangila	6,154	3,207	2,947
			Toangoma	8,435	4,117	4,318
			Vijibweni	2,901	1,478	1,423
			Jumla	217,631	109,346	108,285
Temeke	Temeke	Temeke	Azimio	41,031	20,478	20,553
			Chang'ombe	14,403	7,250	7,153
			Keko	24,343	12,920	11,423
			Kurasini	25,000	12,573	12,427
			Makangarawe	28,137	14,185	13,952
			Miburani	29,892	15,159	14,733
			Mtoni	33,739	17,320	16,419
			Sandali	27,638	14,037	13,601
			Tandika	29,428	14,783	14,645
			Temeke	19,628	9,851	9,777
			Yombo Vituka	42,260	21,433	20,827
			Jumla	315,499	159,989	155,510

Jedwali Na 9: Makadirio ya Idadi ya Wapiga Kura kwa Kata, 2010

Mkoa	Wilaya	Jimbo	Kata	Idadi ya Wapiga Kura		
				Jumla	Me	Ke
D'Salaam	Ilala	Ilala	Gerezani	4,196	2,090	2,106
			Ilala	24,818	12,232	12,586
			Jangwani	11,795	6,226	5,569
			Kariakoo	6,512	3,426	3,086
			Kisutu	5,087	2,430	2,657
			Kivukoni	3,750	1,887	1,863
			Mchafukoge	5,449	2,693	2,756
			Mchikichini	14,393	7,294	7,099
			Upanga			
			Magharibi	7,641	3,573	4,068
			Upanga			
			Mashariki	5,975	2,757	3,218
			Jumla	89,616	44,608	45,008
	Ilala	Ukonga	Buguruni	49,080	24,457	24,623
			Chanika	12,992	6,448	6,544
			Kinyerezi	3,373	1,785	1,588
			Kipawa	34,678	17,376	17,302
			Kitunda	13,841	7,303	6,538
			Kiwalani	46,746	23,856	22,890
			Msongola	3,880	1,909	1,971
			Pugu	9,471	4,938	4,533
			Segerea	55,233	28,089	27,144
			Tabata	35,036	17,469	17,567
			Ukonga	53,035	27,208	25,827
			Vingunguti	49,130	24,879	24,251
			Jumla	366,495	185,717	180,778
Lindi	Kilwa	Kilwa Kaskazini	Chumo	7,543	3,279	4,264
			Kandawale	2,210	1,069	1,141
			Kinjumbi	6,484	3,036	3,448
			Kipatimu	10,707	4,965	5,742
			Miguruwe	1,343	641	702
			Mingumbi	5,065	2,230	2,835
			Miteja	2,488	1,126	1,362
			Mitole	1,643	780	863
			Njinjo	2,705	1,172	1,533
			Tingi	2,947	1,454	1,493
			Jumla	43,135	19,752	23,383

Jedwali Na 9: Makadirio ya Idadi ya Wapiga Kura kwa Kata, 2010

Mkoa	Wilaya	Jimbo	Kata	Idadi ya Wapiga Kura		
				Jumla	Me	Ke
Lindi	Kilwa	Kusini	Kikole	2,034	966	1,068
			Kiranjeranje	3,886	1,769	2,117
			Kivinje/Singino	7,719	3,742	3,977
			Lihimalyao	4,007	1,760	2,247
			Likawage	1,802	884	918
			Mandawa	5,380	2,436	2,944
			Masoko	7,428	3,615	3,813
			Najirinji	3,008	1,462	1,546
			Pande Mikoma	5,509	2,535	2,974
			Songosongo	1,788	1,118	670
			Jumla	42,561	20,287	22,274
	Lindi Vijijini	Mchinga	Chikonji	3,594	1,620	1,974
			Kilolambwani	4,046	1,887	2,159
			Kitomanga	2,497	1,209	1,288
			Kiwawa	1,950	898	1,052
			Matimba	3,000	1,389	1,611
			Mbanja	2,065	963	1,102
			Mchinga	6,930	3,111	3,819
			Milola	6,464	3,020	3,444
			Mipingo	3,792	1,785	2,007
			Nangaru	3,375	1,565	1,810
Lindi	Vijijini	Mtama	Ng'apa	5,275	2,437	2,838
			Rutamba	6,892	3,205	3,687
			Tandangongoro	2,208	1,062	1,146
			Jumla	52,088	24,151	27,937
	Vijijini	Mtama	Chiponda	3,413	1,559	1,854
			Kiwalala	9,180	4,289	4,891
			Mandwanga	5,852	2,619	3,233
			Mingoyo	7,118	3,278	3,840
			Mnara	5,871	2,680	3,191
			Mnolela	7,340	3,280	4,060
			Mtama	8,664	3,890	4,774
			Mtua	4,554	2,020	2,534
			Nachunyu	7,016	3,188	3,828
			Nahukahuka	2,869	1,315	1,554
Lindi	Vijijini	Mtama	Namupa	3,972	1,913	2,059
			Nyangamara	4,416	1,999	2,417
			Nyangao	10,682	4,981	5,701
			Nyengedi	4,898	2,268	2,630
			Sudi	6,791	2,937	3,854
			Jumla	92,636	42,216	50,420

Jedwali Na 9: Makadirio ya Idadi ya Wapiga Kura kwa Kata, 2010

Mkoa	Wilaya	Jimbo	Kata	Idadi ya Wapiga Kura		
				Jumla	Me	Ke
Lindi	Nachingwea	Nachingwea	Chiola	3,037	1,392	1,645
			Kiegei	1,941	1,041	900
			Kilimanihewa	2,571	1,287	1,284
			Kilimarondo	4,501	2,341	2,160
			Kipara	2,777	1,253	1,524
			Lionja	5,333	2,466	2,867
			Marambo	5,692	2,692	3,000
			Matekwe	1,933	974	959
			Mbondo	3,593	1,722	1,871
			Mkoka	3,587	1,640	1,947
			Mkotokuyana	1,958	961	997
			Mnerongongo	3,265	1,457	1,808
			Mnero			
			Miembeni	4,936	2,244	2,692
			Mpiruka	3,665	1,765	1,900
			Mtua	3,903	1,892	2,011
			Naipanga	6,863	3,227	3,636
			Namapwia	2,720	1,255	1,465
			Namatula	2,565	1,217	1,348
			Nambambo	11,434	5,639	5,795
			Namikango	2,227	988	1,239
			Nangowe	5,977	2,877	3,100
			Nditi	2,545	1,116	1,429
			Ndomoni	3,417	1,607	1,810
			Ruponda	3,814	1,780	2,034
			Stesheni	6,090	2,895	3,195
			Naipingo	6,090	2,895	3,195
			Jumla	106,434	50,623	55,811
	Liwale	Liwale	Barikiwa	2,724	1,328	1,396
			Kiangara	1,985	916	1,070
			Kimambi	383	213	170
			Kibutuka	1,694	822	872
			Liwale 'B'	3,554	1,708	1,846
			Liwale Mjini	13,152	6,437	6,714
			Makata	2,874	1,307	1,567
			Mangirikiti	2,866	1,349	1,517
			Mbaya	4,289	2,013	2,276
			Mihumo	2,104	969	1,135
			Mirui	2,131	1,064	1,067
			Mkutano	908	455	453
			Mlembwe	1,157	537	620
			Mpigamiti	978	459	519
			Nangano	1,114	520	594
			Ngongowe	3,576	1,863	1,713
			Jumla	45,489	21,960	23,529

Jedwali Na 9: Makadirio ya Idadi ya Wapiga Kura kwa Kata, 2010

Mkoa	Wilaya	Jimbo	Kata	Idadi ya Wapiga Kura		
				Jumla	Me	Ke
Lindi	Ruangwa	Ruangwa	Chienjele	5,449	2,519	2,930
			Chunyu	4,034	1,917	2,117
			Likunja	5,418	2,549	2,869
			Luchelegwa	8,200	3,820	4,380
			Makanjiro	2,219	1,049	1,170
			Malolo	9,271	4,357	4,914
			Mandarawe	2,402	1,133	1,269
			Mandawa	5,959	2,650	3,309
			Mbekenyera	7,958	3,736	4,222
			Mnacho	9,426	4,385	5,041
			Nambilanje	3,767	1,807	1,960
			Namichiga	6,098	2,887	3,211
			Narung'ombe	4,628	2,156	2,472
			Nkowe	3,923	1,905	2,018
			Ruangwa	8,989	4,224	4,765
			Jumla	87,741	41,094	46,647
Lindi	Lindi Mjini	Lindi Mjini	Jamhuri	5,640	3,191	2,449
			Makonde	1,273	655	618
			Matopeni	3,456	1,666	1,790
			Mikumbi	2,095	1,023	1,072
			Mitandi	2,032	953	1,079
			Msinjahili	3,872	1,868	2,004
			Mtanda	4,994	2,475	2,519
			Mwenge	2,390	1,116	1,274
			Nachingwea	2,412	1,138	1,274
			Ndoro	1,830	855	975
			Rahaleo	2,032	953	1,079
			Rasbura	3,462	1,632	1,830
			Wailis	2,621	1,246	1,375
			Jumla	38,109	18,771	19,338

Jedwali Na 9: Makadirio ya Idadi ya Wapiga Kura kwa Kata, 2010

Mkoa	Wilaya	Jimbo	Kata	Idadi ya Wapiga Kura		
				Jumla	Me	Ke
Mtwara	Mtwara Vijijini	Mtwara Vijijini	Chawi	3,746	1,756	1,990
			Dihimba	5,045	2,274	2,771
			Kiromba	5,257	2,366	2,891
			Kitaya	5,324	2,424	2,900
			Kitere	9,103	4,270	4,833
			Madimba	7,443	3,436	4,007
			Mahurunga	8,385	3,913	4,472
			Mayanga	4,730	2,251	2,479
			Mnima	6,262	2,853	3,409
			Mtiniko	8,001	3,641	4,360
			Namtumbuka	8,335	3,818	4,517
			Nanguruwe	6,982	3,144	3,838
			Nanyamba	12,405	5,644	6,761
			Naumbu	4,999	2,204	2,795
			Ndumbwe	6,066	2,695	3,371
			Nitekela	5,881	2,672	3,209
			Njengwa	5,425	2,437	2,988
			Ziwani	10,131	4,747	5,384
			Jumla	123,520	56,545	66,975
Mtwara	Newala	Newala	Chilangala	5,710	2,546	3,164
			Chitekete	4,682	2,005	2,677
			Chiwonga/Nand wahi	7,306	3,218	4,088
			Kitangari	7,196	3,220	3,976
			Luchingu	18,117	8,448	9,669
			Makote	4,848	2,025	2,823
			Makukwe	7,177	3,036	4,141
			Malatu	3,753	1,693	2,060
			Maputi	4,281	1,971	2,310
			Mchemo	7,602	3,300	4,302
			Mdimba			
			Mpelepele	7,602	3,300	4,302
			Mcholi (I)	6,174	2,612	3,562
			Mcholi (II)	3,536	1,515	2,021
			Mkoma(II)	5,114	2,282	2,832
			Mkunya	3,466	1,540	1,926
			Mkwedu	3,798	1,611	2,187
			Mnekachi	7,672	3,217	4,455
			Mnyambe	8,563	3,830	4,733
			Mtopwa	4,672	1,997	2,675
			Namiyonga	3,626	1,561	2,065
			Nanguruwe	3,630	1,617	2,013
			Jumla	128,525	56,544	71,981

Jedwali Na 9: Makadirio ya Idadi ya Wapiga Kura kwa Kata, 2010

Mkoa	Wilaya	Jimbo	Kata	Idadi ya Wapiga Kura		
				Jumla	Me	Ke
Mtwara	Masasi	Nanyumbu	Chipuputa	5,846	2,725	3,121
			Likokona	10,013	4,763	5,250
			Lumesule	4,074	1,948	2,126
			Maratani	8,414	4,003	4,411
			Masuguru	2,225	1,070	1,155
			Mikangaula	8,798	4,093	4,705
			Mkonona	3,463	1,723	1,740
			Nandete	7,055	3,441	3,614
			Nangomba	14,897	7,116	7,781
			Nanyumbu	5,793	2,745	3,048
			Napacho	5,029	2,440	2,589
			Sengenya	6,808	3,231	3,577
			Jumla	82,415	39,298	43,117
	Masasi	Lulindi	Chiungutwa	7,253	3334	3919
			Chiwata	2,413	1136	1277
			Lipumburu	3,928	2002	1926
			Lulindi	4,918	2213	2705
			Marika	6,314	2971	3343
			Mbuyuni	4,429	1985	2444
			Mchauru	5,705	2749	2956
			Mkululu	3,982	1824	2158
			Mkundi	2,796	1307	1489
			Mnavira	9,160	4244	4916
			Mpindimbi	6,565	3064	3501
			Namalenga	6,997	3230	3767
			Nanjota	4,500	2054	2446
			Sindano	3,031	1470	1561
			Jumla	71,991	33,583	38,408
	Masasi	Masasi	Chigugu	9,678	4477	5201
			Lisekese	18,456	8634	9822
			Lukuledi	17,269	8381	8888
			Masasi	27,332	13,588	13,744
			Mwena	18,051	8660	9391
			Namajani	13,764	6611	7153
			Namatutwe	6,073	2952	3121
			Nanganga	10,686	5094	5592
			Jumla	121,309	58,397	62,912

Jedwali Na 9: Makadirio ya Idadi ya Wapiga Kura kwa Kata, 2010

Mkoa	Wilaya	Jimbo	Kata	Idadi ya Wapiga Kura		
				Jumla	Me	Ke
Mtwara	Tandahimba	Tandahimba	Chaume	5,481	2,428	3,053
			Chingungwe	4,843	2,054	2,789
			Kitama	10,611	4,657	5,954
			Luagala	7,306	3,229	4,077
			Lukokoda	3,151	1,307	1,844
			Lyenje	5,779	2,595	3,184
			Mahuta	9,280	4,078	5,202
			Maundo	5,742	2,578	3,164
			Mdimba/Mnyoma	8,878	3,837	5,041
			Michenjele	3,505	1,527	1,978
			Mihambwe	5,861	2,527	3,334
			Milongodi	2,557	1,151	1,406
			Mkonjowano	2,784	1,240	1,544
			Mkoreha	5,242	2,309	2,933
			Mkundi	5,206	2,273	2,933
			Mkwiti	2,861	1,284	1,577
			Mnyawa	8,215	3,480	4,735
			Namikupa	7,731	3,430	4,301
	Tandahimba	Tandahimba	Nahnyanga	9,181	4,021	5,160
			Naputa	3,963	1,742	2,221
			Ngunja	5,197	2,184	3,013
			Tandahimba	10,937	5,027	5,910
			Jumla	134,311	58,958	75,353
	Mtwara Mjini	Mtwara Mjini	Chikongola	11,898	5,806	6,092
			Chuno	5,503	2,747	2,756
			Jangwani	3,079	1,451	1,628
			Kisungule	944	437	507
			Likombe	10,467	5,410	5,057
			Magengeni	1,331	644	687
			Majengo	2,412	1,211	1,201
			Mitengo	842	417	425
			Mtonya	1,409	684	725
			Reli	2,336	1,133	1,203
			Shangani	11,694	6,018	5,676
			Ufukoni	13,809	6,806	7,003
			Vigaeni	3,649	1,756	1,893
			Jumla	69,373	34,520	34,853

Jedwali Na 9: Makadirio ya Idadi ya Wapiga Kura kwa Kata, 2010

Mkoa	Wilaya	Jimbo	Kata	Idadi ya Wapiga Kura		
				Jumla	Me	Ke
Ruvuma	Tunduru	Tunduru	Kidodoma	4,379	2,103	2,276
			Ligoma	5,790	2,893	2,897
			Lukumbule	4,649	2,246	2,403
			Mlingoti			
			Magharibi	16,267	7,779	8,488
			Mlingoti			
			Mashariki	13,515	6,548	6,967
			Matemanga	5,226	2,365	2,861
			Mchesi	4,338	2,069	2,269
			Mbesa	8,804	4,125	4,679
			Mindu	6,364	3,120	3,244
			Muhuwesi	9,308	4,485	4,823
			Namasakata	6,198	2,906	3,292
			Nandembo	4,197	1,994	2,203
			Marumba	8,885	4,118	4,767
			Ligunga	4,731	2,209	2,522
			Misechela	4,275	2,105	2,170
			Mchoteka	6,481	2,993	3,488
			Mtina	8,743	4,120	4,623
			Kalulu	3,188	1,504	1,684
			Namwinyu	5,501	2,521	2,980
			Nampungu	2,575	1,247	1,328
			Nalasi	7,540	3,391	4,149
			Ngapa	3,157	1,538	1,619
			Nakapanya	7,434	3,800	3,634
			Tuwemacho	4,867	2,296	2,571
			Jumla	156,409	74,473	81,936
Songea	Vijijini	Peramiho	Gumbiro	8,891	4,433	4,458
			Ifinga	1,517	880	637
			Kilagano	5,853	2,797	3,056
			Lilambo	6,895	3,145	3,750
			Litisha	7,349	3,395	3,954
			Magagura	11,496	5,534	5,962
			Mahanje	9,572	4,733	4,839
			Maposeni	11,612	5,239	6,373
			Matimira	5,997	2,992	3,005
			Mpitimbi	8,109	3,847	4,262
			Muhukuru	7,202	3,487	3,715
			Ndongosi	3,479	1,748	1,731
			Tanga	7,522	3,623	3,899
			Wino	6,229	2,947	3,282
			Jumla	101,723	48,800	52,923

Jedwali Na 9: Makadirio ya Idadi ya Wapiga Kura kwa Kata, 2010

Mkoa	Wilaya	Jimbo	Kata	Idadi ya Wapiga Kura		
				Jumla	Me	Ke
Ruvuma	Mbinga	Mbinga Magharibi	Chiwanda	3,861	1,760	2,101
			Kihagara	5,688	2,619	3,069
			Kilosa	4,182	1,871	2,311
			Kingerikiti	10,401	4,889	5,512
			Liparamba	5,374	2,754	2,620
			Lipingo	4,244	2,002	2,242
			Lituhi	4,789	2,116	2,673
			Liuli	7,626	3,453	4,173
			Mbaha	3,256	1,430	1,826
			Mbamba Bay	5,604	2,651	2,953
			Mtipwili	3,551	1,517	2,034
			Ngumbo	4,435	2,064	2,371
			Tingi	10,555	5,522	5,033
			Jumla	73,566	34,648	38,918
	Mbinga	Mbinga Mashariki	Kigonsera	12,551	7,094	5,457
			Kihangi Mahuka	6,399	3,262	3,137
			Kilimani	5,301	2,592	2,709
			Kitura	3,774	1,870	1,904
			Langiro	9,194	4,380	4,814
			Linda	5,911	2,896	3,015
			Litembo	6,314	2,977	3,337
			Litumbandyosi	4,876	2,612	2,264
			Maguu	13,087	6,075	7,012
			Matiri	10,430	5,101	5,329
			Mbangamao	8,473	4,192	4,281
			Mbinga Mjini	17,531	8,508	9,023
			Mbuji	5,316	2,528	2,788
			Mikalanga	8,725	3,888	4,837
			Mkumbi	6,204	2,991	3,213
			Mpapa	4,982	2,362	2,620
			Mpepai	7,778	3,970	3,808
			Myangayanga	9,769	4,646	5,123
			Namswea	2,611	1,240	1,371
			Ngima	5,383	2,571	2,812
			Nyoni	5,802	2,766	3,036
			Ruanda	3,180	1,634	1,546
			Ukata	5,288	2,556	2,732
			Utiri	8,400	4,131	4,269
			Jumla	177,279	86,842	90,437

Jedwali Na 9: Makadirio ya Idadi ya Wapiga Kura kwa Kata, 2010

Mkoa	Wilaya	Jimbo	Kata	Idadi ya Wapiga Kura		
				Jumla	Me	Ke
Ruvuma	Songea Mjini	Songea Mjini	Matogoro	7,758	3,734	4,024
			Bombambili	15,939	7,758	8,181
			Mshangano	8,204	4,119	4,085
			Subira	4,097	2,007	2,090
			Mletele	5,197	2,509	2,688
			Mjini	6,320	3,054	3,266
			Lizaboni	13,036	6,156	6,880
			Msufini	3,638	1,702	1,936
			Ruhuwiko	3,967	1,905	2,062
			Majengo	5,421	2,557	2,864
			Ruvuma	10,485	5,053	5,432
			Mfaranyaki	7,267	3,534	3,733
			Matarawe	4,106	2,000	2,106
			Jumla	95,435	46,088	49,347
	Namtumbo	Namtumbo	Mkongo	7,849	3,890	3,959
			Luchili	8,644	4,182	4,462
			Lusewa	9,626	4,652	4,974
			Magazini	4,299	2,011	2,288
			Msindo	10,776	5,177	5,599
			Kitanda	11,969	5,888	6,081
			Luegu	10,107	4,631	5,476
			Ligera	6,495	3,160	3,335
			Namabengo	5,972	2,752	3,220
			Namtumbo	14,976	7,193	7,783
			Rwinga	3,022	1,505	1,517
			Mgombasi	12,430	6,078	6,352
			Jumla	106,167	51,120	55,047
Iringa	Iringa Vijijini	Ismani	Idodi	6,360	3,228	3,132
			Ilole Mpya	2,408	1,183	1,225
			Itunundu	8,983	4,390	4,593
			Izazi	11,702	6,586	5,116
			Kihogorota	10,497	4,926	5,571
			M/Makali	4,175	2,003	2,172
			Mahuninga	2,524	1,266	1,258
			Mlowa	4,713	2,372	2,341
			Nduli	7,120	3,310	3,810
			Jumla	58,482	29,264	29,218

Jedwali Na 9: Makadirio ya Idadi ya Wapiga Kura kwa Kata, 2010

Mkoa	Wilaya	Jimbo	Kata	Idadi ya Wapiga Kura		
				Jumla	Me	Ke
Iringa	Iringa Vijijini	Kalenga	Ifunda	7,738	3,885	3,853
			Kalenga	5,923	3,181	2,742
			Kiwere	6,327	2,910	3,417
			Lumuli	3,992	1,709	2,283
			Maboga	6,818	3,215	3,603
			Magulilwa	14,869	6,789	8,080
			Mgama	12,148	5,654	6,494
			Mseke	8,953	4,032	4,921
			Nzihi	7,919	3,660	4,259
			Ulanda	5,154	2,208	2,946
			Wasa	5,210	2,292	2,918
			Jumla	85,051	39,535	45,516
	Mufindi	Mufindi Kaskazini	Ifwagi	9,399	4,286	5,113
			Igombavanu	3,643	1,566	2,077
			Ihalimba	5,459	2,318	3,141
			Ihanu	4,591	2,097	2,494
			Ikweha	4,140	1,901	2,239
			Isalavanu	3,605	1,499	2,106
			Kibengu	8,302	3,641	4,661
			Mafinga	24,147	12,956	11,191
			Mapanda	5,620	2,366	3,254
			Mdabulo	4,907	2,285	2,622
			Mpangatazara	570	336	234
			Rungemba	2,879	1,261	1,618
			Sadani	4,457	2,003	2,454
			Jumla	81,719	38,515	43,204

Jedwali Na 9: Makadirio ya Idadi ya Wapiga Kura kwa Kata, 2010

Mkoa	Wilaya	Jimbo	Kata	Idadi ya Wapiga Kura		
				Jumla	Me	Ke
Iringa	Mufindi	Mufindi Kusini	Bumilayinga	3,026	1,406	1,620
			Idunda	2,976	1,318	1,658
			Igowole	6,981	3,251	3,730
			Ihowanza	5,214	2,395	2,819
			Itandula	5,559	2,404	3,155
			Kasanga	4,686	2,147	2,539
			Kiyowela	3,413	1,646	1,767
			Luhunga	5,473	2,518	2,955
			Makungu	6,848	3,403	3,445
			Malangali	4,134	2,016	2,118
			Mbalamaziwa	4,404	1,954	2,450
			Mninga	8,670	4,019	4,651
			Mtambula	4,977	2,083	2,894
			Mtwango	12,178	5,959	6,219
			Nyololo	5,864	2,584	3,280
			Jumla	84,403	39,103	45,300
	Makete	Makete	Bulongwa	4,107	1,630	2,477
			Ikuwo	3,914	1,753	2,161
			Iniho	2,491	1,106	1,385
			Ipelele	3,159	1,412	1,747
			Ipepo	3,587	1,423	2,164
			Iwawa	7,995	3,442	4,553
			Kigulu	558	246	312
			Kipagalo	2,820	1,104	1,716
			Kitulo	3,761	1,832	1,929
			Lupalilo	5,292	2,137	3,155
			Lupila	4,402	1,826	2,576
			Mango'to	2,400	992	1,408
			Matamba	7,080	3,278	3,802
			Mbalatse	2,148	901	1,247
			Mfumbi	3,332	1,538	1,794
			Mlondwe	5,906	2,677	3,229
			Ukwama	2,440	949	1,491
			Jumla	65,392	28,246	37,146

Jedwali Na 9: Makadirio ya Idadi ya Wapiga Kura kwa Kata, 2010

Mkoa	Wilaya	Jimbo	Kata	Idadi ya Wapiga Kura		
				Jumla	Me	Ke
Iringa	Njombe	Kaskazini	Njombe			
			Idamba	4,143	1,934	2,209
			Igongolo	10,485	4,659	5,826
			Ikondo	4,349	2,103	2,246
			Ikuna	8,069	3,547	4,522
			Kidegembye	4,048	1,865	2,183
			Lupembe	9,974	4,468	5,506
			Mahongole	7,456	3,383	4,073
			Makambako	38,147	17,811	20,336
			Mtwango	11,826	5,265	6,561
			Jumla	98,497	45,035	53,462
	Njombe	Kusini	Iwungilo	4,713	2,191	2,522
			Kifanya	8,226	3,664	4,562
			Luponde	8,940	4,172	4,768
			Matola	8,513	3,756	4,757
			Njombe Mjini	32,384	15,606	16,778
			Uwemba	9,157	4,549	4,608
			Yakobi	3,450	1,539	1,911
			Jumla	75,383	35,477	39,906
	Njombe	Magharibi	Igosi	13,399	5,514	7,885
			Ilembula	11,295	5,046	6,249
			Imalinyi	13,446	5,931	7,515
			Luduga	7,293	3,340	3,953
			Mdandu	16,295	7,356	8,939
			Saja	5,811	2,517	3,294
			Usuka	9,735	4,359	5,376
			Wangama	2,332	975	1,357
			Wanging'ombe	10,897	4,890	6,007
			Jumla	90,503	39,928	50,575
	Ludewa	Ludewa	Ibumi	921	462	459
			Iwela	705	301	404
			Kilondo	1147	496	651
			Luana	2560	1,158	1,402
			Ludende	3501	1,550	1,951
			Ludewa	5624	2,721	2,903
			Lugarawa	7176	3,118	4,058
			Luilo	2240	951	1,289
			Lumbila	795	366	429
			Lupanga	3666	1,635	2,031
			Lupingu	2796	1,251	1,545

Jedwali Na 9: Makadirio ya Idadi ya Wapiga Kura kwa Kata, 2010

Mkoa	Wilaya	Jimbo	Kata	Idadi ya Wapiga Kura		
				Jumla	Me	Ke
Iringa	Ludewa	Ludewa	Madilu	5406	2,376	3,030
			Madope	2851	1,245	1,606
			Makonde	3068	1,309	1,759
			Manda	4999	2,184	2,815
			Masasi	1350	591	759
			Mavanga	3934	2,076	1,858
			Mawengi	5163	2,297	2,866
			Milo	4139	1,746	2,393
			Mlangali	8407	3,729	4,678
			Mundindi	4212	2,110	2,102
			Nkomang'ombe	1743	830	913
			Jumla	76,403	34,502	41,901
	Iringa Mjini	Iringa Mjini	Gangilonga	5,789	2,801	2,988
			Ilala	3,212	1,553	1,659
			Kihesa	10,440	4,925	5,515
			Kitanzini	3,137	1,631	1,506
			Kitwiru	5,151	2,388	2,763
			Kwakilosa	5,556	2,731	2,825
			Makorongoni	6,348	3,182	3,166
			Mivinjeni	4,821	2,380	2,441
			Mkwawa	8,033	4,049	3,984
			Mlandege	3,681	1,755	1,926
			Mshindo	1,678	798	880
			Mtwivila	11,143	5,343	5,800
			Mwangata	10,197	5,083	5,114
			Ruaha	8,816	4,263	4,553
			Jumla	88,002	42,882	45,120
	Kilolo	Kilolo	Boma la Ng'ombe	11,398	5,345	6,053
			Dabaga	5,866	2,666	3,200
			Idete	7,700	3,284	4,416
			Ilula	18,740	9,418	9,322
			Image	8,018	3,840	4,178
			Irole	13,257	6,227	7,030
			Mahenge	12,758	6,603	6,155
			Mtitu	10,723	5,141	5,582
			Udekwa	3,197	1,586	1,611
			Uhambingeto	5,911	2,879	3,032
			Ukumbi	14,212	7,189	7,023
			Ukwega	5,439	2,650	2,789
			Jumla	117,219	56,828	60,391

Jedwali Na 9: Makadirio ya Idadi ya Wapiga Kura kwa Kata, 2010

Mkoa	Wilaya	Jimbo	Kata	Idadi ya Wapiga Kura		
				Jumla	Me	Ke
Mbeya	Chunya	Lupa	Chalangwa	6,447	3,302	3,145
			Chokaa	7,773	3,918	3,855
			Ifumbo	3,625	1,837	1,788
			Itewe	4,345	2,195	2,150
			Kambikatoto	1,261	653	608
			Lualaje	1,985	1,024	961
			Lupatingatinga	6,635	3,478	3,157
			Mafyeke	2,180	1,178	1,002
			Makongolosi	15,831	8,399	7,432
			MAMBA	5,872	3,029	2,843
			Matwiga	3,259	1,663	1,596
			Mbugani	3,850	2,020	1,830
			Mtanila	3,223	1,636	1,587
			Jumla	66,286	34,332	31,954
		Songwe	Galula	7,891	3,821	4,070
			Gua	3,222	1,830	1,392
			Kanga	8,878	4,306	4,572
			Kapalala	3,704	1,944	1,760
			Mbangala	2,194	1,187	1,007
			Mbuyuni	8,313	3,963	4,350
			Mkwajuni	13,650	6,575	7,075
			Namkukwe	4,721	2,429	2,292
			Ngwala	1,945	1,118	827
			Totowe	5,031	2,500	2,531
			Jumla	59,549	29,673	29,876
	Mbeya Vijijini	Mbeya Vijijini	Bonde La			
			Songwe	9,656	4,472	5,184
			Igale	10,095	4,475	5,620
			Ihango	6,449	2,929	3,520
			Ijombe	5,091	2,235	2,856
			Ikukwa	3,040	1,399	1,641
			Ilembo	12,764	5,740	7,024
			Ilungu	6,376	2,910	3,466
			Inyala	6,369	2,831	3,538
			Isuto	11,746	5,057	6,689
			Iwiji	6,950	3,060	3,890
			Iwindi	8,899	3,999	4,900
			Iyunga			
			Mapinduza	3,437	1,580	1,857
			Mshewe	5,979	2,837	3,142
			Santilya	8,926	3,953	4,973
			Tembela	8,229	3,422	4,807

Jedwali Na 9: Makadirio ya Idadi ya Wapiga Kura kwa Kata, 2010

Mkoa	Wilaya	Jimbo	Kata	Idadi ya Wapiga Kura		
				Jumla	Me	Ke
Mbeya	Mbeya Vijijini	Mbeya Vijijini	Ulenje	7,029	2,966	4,063
			Utengule			
			Usongwe	30,416	14,236	16,180
			Jumla	151,451	68,101	83,350
	Kyela	Kyela	Bujonde	4,433	2,044	2,389
			Busale	9,198	4,157	5,041
			Ikama	5,342	2,420	2,922
			Ikolo	6,523	3,117	3,406
			Ipande	6,197	2,800	3,397
			Ipinda	10,813	4,957	5,856
			Kajunjumele	4,319	2,016	2,303
			Katumbasongwe	7,311	3,542	3,769
			Kyela	21,608	10,322	11,286
			Lusungu	3,607	1,651	1,956
			Makwale	9,702	4,375	5,327
			Matema	7,187	3,261	3,926
			Mwaya	6,074	2,871	3,203
			Ngana	4,442	2,121	2,321
			Ngonga	4,573	2,162	2,411
			Jumla	111,329	51,816	59,513
	Rungwe	Rungwe Magharibi	Bagamoyo	5,934	2,750	3,184
			Bujela	3,894	1,789	2,105
			Bulyaga	5,332	2,514	2,818
			Ikuti	6,533	2,975	3,558
			Ilima	5,080	2,278	2,802
			Isongole	7,262	3,325	3,937
			Katumba	6,921	3,230	3,691
			Kinyala	11,119	5,198	5,921
			Kisiba	3,885	1,681	2,204
			Kisondela	9,363	4,410	4,953
			Kiwira	12,592	5,879	6,713
			Kyimo	7,650	3,599	4,051
			Lufingo	9,983	4,592	5,391
			Malindo	7,709	3,591	4,118
			Masoko	5,011	2,301	2,710
			Masukulu	6,419	2,903	3,516
			Mpuguso	7,745	3,541	4,204
			Nkunga	8,113	3,818	4,295
			Suma	7,233	3,323	3,910
			Jumla	137,778	63,697	74,081

Jedwali Na 9: Makadirio ya Idadi ya Wapiga Kura kwa Kata, 2010

Mkoa	Wilaya	Jimbo	Kata	Idadi ya Wapiga Kura		
				Jumla	Me	Ke
Mbeya	Rungwe	Rungwe	Isange	5,077	2,322	2,755
		Mashariki	Itete	5,542	2,472	3,070
			Kabula	6,219	2,881	3,338
			Kambasegela	6,698	3,025	3,673
			Kandete	6,532	3,013	3,519
			Kisegese	2,951	1,323	1,628
			Lufilyo	2,941	1,387	1,554
			Lupata	5,096	2,264	2,832
			Luteba	5,226	2,432	2,794
			Lwangwa	3,985	1,821	2,164
			Mpombo	5,086	2,266	2,820
			Jumla	55,353	25,206	30,147
	Ileje	Ileje	Bupigu	3,629	1,603	2,026
			Chitete	4,507	1,966	2,541
			Ibaba	3,948	1,743	2,205
			Ikinga	4,378	1,934	2,444
			Isongole	4,381	1,913	2,468
			Itale	3,954	1,801	2,153
			Itumba	7,871	3,640	4,231
			Kafule	4,074	1,813	2,261
			Lubanda	4,624	2,113	2,511
			Luswisi	2,953	1,372	1,581
			Malangali	5,797	2,543	3,254
			Mbebe	4,001	1,726	2,275
			Ndola	3,569	1,622	1,947
			Ngulilo	2,085	930	1,155
			Ngulugulu	3,145	1,471	1,674
			Sange	2,466	1,118	1,348
			Jumla	65,382	29,308	36,074

Jedwali Na 9: Makadirio ya Idadi ya Wapiga Kura kwa Kata, 2010

Mkoa	Wilaya	Jimbo	Kata	Idadi ya Wapiga Kura		
				Jumla	Me	Ke
Mbeya	Mbozi	Magharibi	Chilulumo	7,409	3,385	4,024
			Chitete	7,347	3,373	3,974
			Chiwezi	7,276	3,260	4,016
			Halungu	12,922	5,907	7,015
			Igamba	17,390	8,065	9,325
			Ihanda	14,310	6,408	7,902
			Isandula	7,664	3,421	4,243
			Isansa	19,699	8,726	10,973
			Itaka	18,795	8,567	10,228
			Ivuna	11,939	5,567	6,372
			Iyula	13,676	6,169	7,507
			Kamsamba	8,299	3,972	4,327
			Kapele	4,443	2,055	2,388
			Jumla	151,169	68,875	82,294
	Mbozi	Mashariki	Mlangali	8,883	4,195	4,688
			Mlowo	10,776	5,039	5,737
			Msangano	6,524	3,074	3,450
			Msia	14,018	6,544	7,474
			Myovizi	7,661	3,567	4,094
			Myunga	9,153	4,042	5,111
			Nambinzo	10,496	4,870	5,626
			Ndalambo	5,190	2,371	2,819
			Nkangamo	4,548	2,136	2,412
			Nyimbili	11,685	5,358	6,327
			Ruanda	9,070	4,106	4,964
			Tunduma	23,053	11,178	11,875
			Vwawa	24,028	11,125	12,903
			Jumla	145,085	67,605	77,480
	Mbarali	Mbarali	Chimala	15,638	7,691	7,947
			Igurusi	15,831	7,613	8,218
			Madibira	17,919	8,818	9,101
			Mahongole	8,909	4,291	4,618
			Mapogoro	9,772	4,818	4,954
			Mawindi	15,781	7,481	8,300
			Msangaji	3,626	1,925	1,701
			Ruiwa	6,316	3,089	3,227
			Rujewa	18,582	9,185	9,397
			Ubaruku	21,717	11,020	10,697
			Utengule/ Usangu	14,752	6,956	7,796
			Jumla	148,843	72,887	75,956

Jedwali Na 9: Makadirio ya Idadi ya Wapiga Kura kwa Kata, 2010

Mkoa	Wilaya	Jimbo	Kata	Idadi ya Wapiga Kura		
				Jumla	Me	Ke
Mbeya	Mbeya Mjini	Mbeya Mjini	Forest	5,263	2,703	2,560
			Ghana	2,892	1,386	1,506
			Iduda	2,144	1,053	1,091
			Iganjo	3,244	1,505	1,739
			Iganzo	5,290	2,596	2,694
			Igawilo	7,286	3,395	3,891
			Ilemi	11,419	5,548	5,871
			Ilomba	14,410	6,836	7,574
			Isanga	6,042	2,956	3,086
			Isyesye	1,800	852	948
			Itagano	776	361	415
			Itende	1,444	677	767
			Itezi	5,307	2,441	2,866
			Itiji	2,905	1,382	1,523
			Iwambi	6,300	3,218	3,082
			Iyela	15,124	7,385	7,739
			Iyunga	6,750	3,391	3,359
			Iziwa	1,756	811	945
			Kalobe	6,245	2,976	3,269
			Maanga	5,421	2,627	2,794
			Mabatini	4,524	2,080	2,444
			Maendeleo	2,595	1,191	1,404
			Majengo	2,774	1,350	1,424
			Mbalizi Road	5,694	3,357	2,337
			Mwakibete	9,130	4,386	4,744
			Mwansanga	302	140	162
			Mwansekwa	770	347	423
			Nonde	1,463	676	787
			Nsalaga	5,644	2,607	3,037
			Nsoho	880	432	448
			Nzovwe	10,344	5,097	5,247
			Ruanda	15,454	7,438	8,016
			Sinde	3,930	1,952	1,978
			Sisimba	3,384	1,782	1,602
			Tembela	568	274	294
			Uyole	3,890	1,799	2,091
			Jumla	183,164	89,007	94,157

Jedwali Na 9: Makadirio ya Idadi ya Wapiga Kura kwa Kata, 2010

Mkoa	Wilaya	Jimbo	Kata	Idadi ya Wapiga Kura		
				Jumla	Me	Ke
Singida	Iramba	Iramba Magharibi	Kaselya	9,967	4,640	5,327
			Kidaru	6,482	3,092	3,390
			Kinampanda	7,588	3,560	4,028
			Kiomboi	13,876	6,363	7,513
			Kisiriri	6,048	2,808	3,240
			Kyengege	3,941	1,847	2,094
			Mbelekeke	6,228	2,965	3,263
			Mtekente	9,871	4,714	5,157
			Mtoa	10,267	4,893	5,374
			Ndago	7,793	3,866	3,927
			Ntwike	7,890	3,712	4,178
			Shelui	14,264	6,752	7,512
			Tulya	3,533	1,691	1,842
			Ulemo	8,448	3,937	4,511
			Urughu	6,696	3,195	3,501
			Jumla	122,892	58,035	64,857
	Iramba	Iramba Mashariki	Gumanga	5,958	2,708	3,250
			Ibaga	6,288	2,898	3,390
			Iguguno	13,364	6,162	7,202
			Ilunda	11,071	5,232	5,839
			Kinyangiri	10,932	5,128	5,804
			Mpambala	6,221	2,873	3,348
			Msingi	3,806	1,735	2,071
			Mwanga	12,293	5,815	6,478
			Mwangeza	7,011	3,447	3,564
			Nduguti	9,098	4,110	4,988
			Nkinto	7,730	3,604	4,126
			Jumla	93,772	43,712	50,060
	Singida Vijijini	Singida Kaskazini	Ikhanoda	11,063	5,246	5,817
			Ilongero	9,272	4,337	4,935
			Kinyeto	10,599	4,931	5,668
			Maghojoa	9,604	4,501	5,103
			Makuro	8,587	4,217	4,370
			Merya	8,481	3,911	4,570
			Mgori	6,445	3,051	3,394
			Msisi	4,200	1,959	2,241
			Mtinko	14,117	6,663	7,454
			Mudida	6,881	3,252	3,629
			Ngimu	8,615	4,035	4,580
			Ughandi	8,344	3,927	4,417
			Jumla	106,208	50,030	56,178

Jedwali Na 9: Makadirio ya Idadi ya Wapiga Kura kwa Kata, 2010

Mkoa	Wilaya	Jimbo	Kata	Idadi ya Wapiga Kura		
				Jumla	Me	Ke
Singida	Singida Vijijini	Singida Kusini	Dung'unyi	6,304	3,054	3,250
			Ihanja	7,791	3,696	4,095
			Ikungi	11,242	5,491	5,751
			Irisya	2,863	1,361	1,502
			Issuna	6,878	3,396	3,482
			Mang'onnyi	6,136	3,033	3,103
			Mgungira	4,813	2,293	2,520
			Minyughe	6,673	3,263	3,410
			Misughaa	5,113	2,424	2,689
			Muhintiri	10,087	4,893	5,194
			Mungaa	9,735	4,569	5,166
			Mwaru	10,428	5,130	5,298
			Ntuntu	7,950	3,661	4,289
			Puma	9,164	4,323	4,841
			Sepuka	14,373	6,803	7,570
			Siuyu	4,833	2,250	2,583
			Jumla	124,383	59,640	64,743
	Manyoni	Manyoni Magharibi	Aghondi	2,590	1,300	1,290
			Idodyandole	3,826	1,845	1,981
			Ipande	3,992	2,062	1,930
			Itigi	12,511	6,154	6,357
			Mgandu	15,079	7,461	7,618
			Rungwa	2,644	1,435	1,209
			Sanjaranda	3,937	2,005	1,932
			Jumla	44,579	22,262	22,317
	Manyoni	Manyoni Mashariki	Chikola	4,734	2,242	2,492
			Chikuyu	6,532	3,134	3,398
			Heka Azimio	8,195	3,833	4,362
			Isseke	5,483	2,619	2,864
			Kintinku	4,933	2,284	2,649
			Majiri	6,180	2,870	3,310
			Makanda	4,222	1,973	2,249
			Makuru	7,466	3,754	3,712
			Manyoni Mjini	17,107	8,202	8,905
			Mvumi	4,617	2,273	2,344
			Nkonko	5,428	2,526	2,902
			Sanza	5,978	2,773	3,205
			Sasajila	3,859	1,818	2,041
			Solya	3,963	1,891	2,072
			Jumla	88,697	42,192	46,505

Jedwali Na 9: Makadirio ya Idadi ya Wapiga Kura kwa Kata, 2010

Mkoa	Wilaya	Jimbo	Kata	Idadi ya Wapiga Kura		
				Jumla	Me	Ke
Singida	Singida Mjini	Singida Mjini	Ipembe	2,606	1,346	1,260
			Kindai	7,948	3,895	4,053
			Majengo	15,493	7,799	7,694
			Mandewa	9,644	4,646	4,998
			Mitunduruni	7,872	3,837	4,035
			Mtamaa	4,266	2,029	2,237
			Mtipa	4,370	2,083	2,287
			Mughanga	10,513	5,145	5,368
			Mungumaji	2,243	1,148	1,095
			Mwankoko	5,741	2,710	3,031
			Unyambwa	4,724	2,266	2,458
			Unyamikumbi	6,779	3,272	3,507
			Utemini	5,967	3,000	2,967
			Jumla	88,166	43,176	44,990
Tabora	Nzega	Bukene	Bukene	4,621	2,139	2,482
			Igusule	8,177	3,904	4,273
			Ikindwa	5,395	2,560	2,835
			Isagenhe	4,539	2,105	2,434
			Itobo	4,827	2,295	2,532
			Kahama			
			Yanhalanga	6,353	2,966	3,387
			Karitu	4,370	2,049	2,321
			Kasela	5,061	2,388	2,673
			Mambali	13,490	6,404	7,086
			Mogwa	6,099	2,885	3,214
			Mwamala	8,329	3,993	4,336
			Mwangoye	7,953	3,773	4,180
			Semembela	7,490	3,536	3,954
			Shigamba	2,753	1,264	1,489
			Sigili	5,606	2,668	2,938
			Uduka	2,556	1,216	1,340
			Jumla	97,619	46,145	51,474
	Nzega	Nzega	Budushi	2,394	1,159	1,235
			Ijanija	4,213	2,016	2,197
			Isanzu	6,584	3,082	3,502
			Itilo	6,361	3,052	3,309
			Lusu	9,462	4,525	4,937
			Magengati	5,955	2,806	3,149
			Mbogwe	3,160	1,498	1,662
			Miguwa	7,274	3,497	3,777
			Milambo Itobo	4,777	2,255	2,522
			Mizibaziba	5,489	2,592	2,897

Jedwali Na 9: Makadirio ya Idadi ya Wapiga Kura kwa Kata, 2010

Mkoa	Wilaya	Jimbo	Kata	Idadi ya Wapiga Kura		
				Jumla	Me	Ke
Tabora	Nzega	Nzega	Muhugi	5,856	2,825	3,031
			Mwakashanhala	12,634	6,073	6,561
			Nata	7,859	3,759	4,100
			Ndala	7,323	3,388	3,935
			Nkiniziwa	8,845	4,069	4,776
			Nzega Mjini	18,346	9,016	9,330
			Nzegandogo	4,128	1,930	2,198
			Puge	6,619	3,133	3,486
			Tongi	7,049	3,322	3,727
			Utwigu	10,317	4,938	5,379
			Wela	3,283	1,565	1,718
			Jumla	147,928	70,500	77,428
	Igunga	Igunga	Bukoko	8,566	4,108	4,458
			Chabutwa	3,216	1,474	1,742
			Choma	8,555	4,046	4,509
			Igoweko	10,420	4,978	5,442
			Igunga	21,395	10,527	10,868
			Igurubi	5,570	2,704	2,866
			Isakamaliwa	4,213	1,950	2,263
			Itumba	7,725	3,706	4,019
			Itunduru	5,411	2,510	2,901
			Kining'inila	4,905	2,392	2,513
			Kinungu	5,945	2,916	3,029
			Mbutu	8,617	4,177	4,440
			Mwamashiga	4,632	2,267	2,365
			Mwamashimba	7,259	3,482	3,777
			Mwashiku	7,409	3,584	3,825
			Mwisi	5,135	2,373	2,762
			Nanga	7,786	3,804	3,982
			Ndembezi	7,111	3,459	3,652
			Ngulu	3,618	1,754	1,864
			Nguvumoja	5,540	2,677	2,863
			Nkinga	10,231	4,696	5,535
			Ntobo	4,502	2,088	2,414
			Nyandekwa	5,050	2,476	2,574
			Simbo	7,040	3,463	3,577
			Sungwizi	7,601	3,583	4,018
			Ziba	8,180	3,849	4,331
			Jumla	185,632	89,043	96,589

Jedwali Na 9: Makadirio ya Idadi ya Wapiga Kura kwa Kata, 2010

Mkoa	Wilaya	Jimbo	Kata	Idadi ya Wapiga Kura		
				Jumla	Me	Ke
Tabora	Uyui	Igalula	Goweko	10,479	4,842	5,637
			Igalula	13,353	6,296	7,057
			Kizengi	7,823	3,967	3,856
			Loya	9,405	4,681	4,724
			Lutende	14,243	6,754	7,489
			Jumla	55,303	26,540	28,763
	Uyui	Tabora Kaskazini	Bukumbi	12,160	5,924	6,236
			Ibiri	6,569	3,291	3,278
			Ikongolo	6,124	3,009	3,115
			Ilolangulu	7,078	3,368	3,710
			Isikizya	13,144	6,474	6,670
			Mabama	7,820	3,827	3,993
			Magiri	10,680	5,105	5,575
			Ndono	3,994	1,916	2,078
			Shitage	4,938	2,299	2,639
			Ufuluma	8,521	4,134	4,387
			Upuge	3,172	1,469	1,703
			Usagari	4,407	2,081	2,326
			Jumla	88,607	42,897	45,710
	Urambo	Urambo Magharibi	Ichemba	4,366	2,213	2,153
			Igagala	7,991	3,821	4,170
			Kaliua	6,780	3,225	3,555
			Kashishi	24,811	11,981	12,830
			Kazaroho	12,235	6,154	6,081
			Mwongozo	4,931	2,614	2,317
			Ugunga	3,573	1,710	1,863
			Ukumbisiganga	10,586	5,317	5,269
			Ushokola	5,893	2,696	3,197
			Usinge	8,049	3,998	4,051
			Uyowa	10,176	5,137	5,039
			Jumla	99,391	48,866	50,525

Jedwali Na 9: Makadirio ya Idadi ya Wapiga Kura kwa Kata, 2010

Mkoa	Wilaya	Jimbo	Kata	Idadi ya Wapiga Kura		
				Jumla	Me	Ke
Tabora	Urambo	Urambo Mashariki	Imalamakoye	5,634	2,777	2,857
			Itundu	6,061	2,814	3,247
			Kapilula	2,103	953	1,150
			Kiloleni	3,458	1,665	1,793
			Muongano	6,520	3,136	3,384
			Songambebe	10,024	4,974	5,050
			Ukondamoyo	4,990	2,445	2,545
			Urambo	14,296	6,736	7,560
			Usisya	5,549	2,639	2,910
			Ussoke	3,457	1,563	1,894
			Uyumbu	6,942	3,454	3,488
			Vumilia	4,705	2,182	2,523
			Jumla	73,739	35,338	38,401
	Sikonge	Sikonge	Chabutwa	3,235	1,527	1,708
			Igigwa	9,129	4,516	4,613
			Ipole	6,334	3,101	3,233
			Kiloleli	4,734	2,435	2,299
			Kiloli	3,020	1,571	1,449
			Kipanga	7,053	3,511	3,542
			Kipili	7,131	3,545	3,586
			Kitunda	6,009	3,102	2,907
			Pangale	5,682	2,773	2,909
			Sikonge	13,276	6,461	6,815
			Tutuo	9,558	4,689	4,869
			Jumla	75,161	37,231	37,930
	Tabora Mjini	Tabora Mjini	Chemchem	12,130	6,161	5,969
			Cheyo	8,655	4,453	4,202
			Gongoni	10,034	5,064	4,970
			Ipuli	11,524	5,635	5,889
			Isevyu	11,181	5,434	5,747
			Itetemia	6,397	3,210	3,187
			Itonjanda	4,858	2,504	2,354
			Kakola	6,613	3,424	3,189
			Kalunde	4,649	2,362	2,287
			Kanyenye	9,659	4,871	4,788
			Kiloleni	13,365	6,560	6,805
			Kitete	8,841	4,452	4,389
			Malolo	1,437	699	738
			Mbugani	13,398	6,578	6,820
			Misha	7,844	4,072	3,772
			Mtendeni	2,789	1,412	1,377

Jedwali Na 9: Makadirio ya Idadi ya Wapiga Kura kwa Kata, 2010

Mkoa	Wilaya	Jimbo	Kata	Idadi ya Wapiga Kura		
				Jumla	Me	Ke
Tabora	Tabora Mjini	Tabora Mjini	Ndevelwa	6,954	3,424	3,530
			Ng'ambo	17,963	8,900	9,063
			Tambukareli	8,401	4,276	4,125
			Tumbi	5,053	2,519	2,534
			Uyui	4,966	2,514	2,452
			Jumla	176,711	88,524	88,187
Rukwa	Sumbawanga Mjini	Sumbawanga Mjini	Kasense	4,910	2,398	2,512
			Matanga	3,750	1,822	1,928
			Ntendo	5,596	2,776	2,820
			Milanzi	5,377	2,630	2,747
			Sumbawanga	7,748	3,611	4,137
			Izia	10,100	4,785	5,315
			Katandala	16,323	7,697	8,626
			Kizwite	12,502	5,880	6,622
			Malangali	2,684	1,298	1,386
			Mazwi	5,977	2,822	3,155
			Mollo	6,256	3,064	3,192
			Pito	6,726	3,232	3,494
			Senga	4,325	2,136	2,189
			Jumla	92,274	44,151	48,123
	Nkasi	Nkasi	Mkwamba	3,818	1,844	1,974
			Ninde	6,381	3,244	3,137
			Wampembe	6,591	3,227	3,364
			Isale	6,941	3,308	3,633
			Kate	9,203	4,384	4,819
			Kipande	7,718	3,627	4,091
			Kirando	19,348	9,376	9,972
			Mtenga	9,528	4,527	5,001
			Namanyere	15,737	7,284	8,453
			Sintali	3,965	1,875	2,090
			Chala	11,931	5,668	6,263
			Kabwe	18,623	9,086	9,537
			Kala	5,769	2,788	2,981
			Jumla	125,553	60,238	65,315

Jedwali Na 9: Makadirio ya Idadi ya Wapiga Kura kwa Kata, 2010

Mkoa	Wilaya	Jimbo	Kata	Idadi ya Wapiga Kura		
				Jumla	Me	Ke
Rukwa	Mpanda	Mpanda Kati	Ilembo	1,498	714	784
			Kashaulili	18,339	8,631	9,708
			Kawajense	3,977	1,859	2,118
			Misunkumilo	1,159	586	573
			Nsemulwa	4,467	2,137	2,336
			Shanwe	2,209	1,057	1,152
			Jumla	31,649	14,984	16,665
	Mpanda	Mpanda Magharibi	Ikola	8,680	4,590	4,090
			Kabungu	11,970	6,108	5,862
			Karema	6,956	3,701	3,255
			Katuma	4,346	2,239	2,107
			Katumba	53,646	24,079	29,567
			Mishamo	27,498	13,121	14,377
			Mpanda Ndogo	7,079	3,464	3,615
			Mwese	2,795	1,459	1,336
			Jumla	122,970	58,761	64,209
	Mpanda	Mpanda Mashariki	Ilela	2,343	1,194	1,149
			Ilunde	1,600	948	652
			Inyonga	6,933	3,435	3,498
			Kasokola	2,282	1,104	1,178
			Kibaoni	4,429	2,158	2,271
			Machimboni	7,477	4,052	3,425
			Magamba	1,567	753	814
			Mamba	15,941	7,981	7,960
			Mbede	12,668	6,325	6,343
			Mtapenda	3,937	1,893	2,044
			Nsimbo	5,233	2,544	2,689
			Sitalike	4,565	2,340	2,225
			Ugalla	1,667	863	804
			Urwira	2,142	1,069	1,073
			Usevya	9,424	4,509	4,915
			Utende	2,627	1,311	1,316
			Jumla	84,835	42,479	42,356

Jedwali Na 9: Makadirio ya Idadi ya Wapiga Kura kwa Kata, 2010

Mkoa	Wilaya	Jimbo	Kata	Idadi ya Wapiga Kura		
				Jumla	Me	Ke
Rukwa	Nkasi	Nkasi	Mkwamba	3,818	1,844	1,974
			Ninde	6,381	3,244	3,137
			Wampembe	6,591	3,227	3,364
			Isale	6,941	3,308	3,633
			Kate	9,203	4,384	4,819
			Kipande	7,718	3,627	4,091
			Kirando	19,348	9,376	9,972
			Mtenga	9,528	4,527	5,001
			Namanyere	15,737	7,284	8,453
			Sintali	3,965	1,875	2,090
			Chala	11,931	5,668	6,263
			Kabwe	18,623	9,086	9,537
			Kala	5,769	2,788	2,981
			Jumla	125,553	60,238	65,315
	Sumbawanga Vijijini	Kwela	Kaengesa	12,999	6,198	6,801
			Kalambazite	9,120	4,350	4,770
			Kaoze	9,002	4,231	4,771
			Kipeta	9,029	4,330	4,699
			Laela	11,315	5,210	6,105
			Lusaka	5,819	2,698	3,121
			Miangalua	6,544	3,052	3,492
			Milepa	15,165	7,487	7,678
			Mpui	6,305	2,953	3,352
			Mtowisa	9,879	4,884	4,995
			Muze	15,747	7,965	7,782
			Sandulula	10,789	5,183	5,606
			Jumla	121,713	58,541	63,172
	Sumbawanga Vijijini	Kalambo	Kasanga	15,577	7,342	8,235
			Katazi	7,241	3,348	3,893
			Legezamwendo	3,141	1,348	1,793
			Mambwekenya	5,453	2,448	3,005
			Mambwenkosw e	2,995	1,331	1,664
			Matai	12,723	6,133	6,590
			Mkowe	4,955	2,379	2,576
			Msanzi	6,669	3,169	3,500
			Mwazye	7,845	3,821	4,024
			Mwimbi	13,165	6,072	7,093
			Sopa	10,058	4,718	5,340
			Jumla	89,822	42,109	47,713

Jedwali Na 9: Makadirio ya Idadi ya Wapiga Kura kwa Kata, 2010

Mkoa	Wilaya	Jimbo	Kata	Idadi ya Wapiga Kura		
				Jumla	Me	Ke
Kigoma	Kibondo	Buyungu	Kakonko	9,354	4,075	5,279
			Muhange	6,641	2,966	3,675
			Kasuga	4,318	1,910	2,408
			Rugenge	3,406	1,484	1,922
			Kasanda	41,418	19,900	21,518
			Nyabibuye	2,649	1,143	1,506
			Nyamtukuza	3,211	1,475	1,736
			Gwanumpu	7,804	3,341	4,463
			Mugunzu	3,691	1,492	2,199
			Jumla	82,492	37,786	44,706
	Kibondo	Muhambwe	Bunyambo	3,684	1,558	2,126
			Itaba	5,169	2,230	2,939
			Rugongwe	10,097	4,586	5,511
			Mabamba	5,277	2,255	3,022
			Kibondo Mjini	11,893	5,502	6,391
			Kumsenga	5,605	2,535	3,070
			Kizazi	4,926	2,143	2,783
			Kitahana	6,618	2,810	3,808
			Misezero	4,894	2,144	2,750
			Busagara	8,156	3,593	4,563
			Murungu	24,896	12,213	12,683
			Jumla	91,215	41,569	49,646
	Kasulu	Kasulu Magharibi	Buhigwe	7,735	3,111	4,624
			Kajana	4,149	1,850	2,299
			Munanila	15,308	6,612	8,696
			Nyamugali	6,271	2,548	3,723
			Muhinda	9,021	3,836	5,185
			Muyama	5,421	2,316	3,105
			Rusaba	6,823	2,890	3,933
			Janda	8,282	3,627	4,655
			Kilelema	7,427	3,311	4,116
			Muhunga	9,882	3,995	5,887
			Munyegera	8,967	3,845	5,122
			Jumla	89,286	37,941	51,345

Jedwali Na 9: Makadirio ya Idadi ya Wapiga Kura kwa Kata, 2010

Mkoa	Wilaya	Jimbo	Kata	Idadi ya Wapiga Kura		
				Jumla	Me	Ke
Kigoma	Kasulu	Kasulu Mashariki	Rusesa	5,469	2,329	3,140
			Kasulu Mjini	19,888	9,371	10,517
			Kagera Nkanda	3,066	1,421	1,645
			Kitanga	5,733	2,734	2,999
			Murufiti	6,238	2,776	3,462
			Nyamidaho	6,968	3,278	3,690
			Kwaga	6,089	2,623	3,466
			Ruhita	8,431	3,895	4,536
			Buhoro	5,256	2,269	2,987
			Heru Ushingo	23,037	11,135	11,902
			Kigondo	3,954	1,772	2,182
			Kitagata	6,006	2,745	3,261
			Munzeze	5,561	2,496	3,065
			Musambara	7,517	3,267	4,250
			Muzye	12,753	5,170	7,583
			Nyakitonto	27,114	13,324	13,790
			Nyamunyusi	6,884	3,028	3,856
			Rungwe Mpya	7,944	3,430	4,514
			Titye	4,631	2,099	2,532
			Jumla	172,539	79,162	93,377
	Kigoma Vijijini	Kigoma Kaskazini	Kagunga	5,909	2,608	3,301
			Mwandiga	6,287	2,810	3,477
			Mungonya	3,610	1,673	1,937
			Mwamgongo	6,279	2,839	3,440
			Kalinzi	7,159	3,072	4,087
			Mkigo	4,736	2,145	2,591
			Kagongo	7,402	3,362	4,040
			Bitale	12,712	5,371	7,341
			Mahembe	7,193	3,121	4,072
			Matendo	6,820	2,997	3,823
			Jumla	68,107	29,998	38,109

Jedwali Na 9: Makadirio ya Idadi ya Wapiga Kura kwa Kata, 2010

Mkoa	Wilaya	Jimbo	Kata	Idadi ya Wapiga Kura		
				Jumla	Me	Ke
Kigoma	Kigoma Vijijini	Kigoma Kusini	Kalya	6,339	3,176	3,163
			Mtegowanoti	4,123	1,959	2,164
			Kandaga	15,144	6,779	8,365
			Sigunga	6,337	3,047	3,290
			Mganza	5,237	2,432	2,805
			Igalula	6,586	3,189	3,397
			Nguruka	15,979	7,289	8,690
			Uvinza	42,526	20,632	21,894
			Simbo	8,755	3,981	4,774
			Ilagala	9,254	4,370	4,884
			Sunuka	9,787	4,661	5,126
			Buhingu	5,234	2,491	2,743
			Jumla	135,301	64,006	71,295
	Kigoma Mjini	Kigoma Mjini	Gungu	29,514	13,728	15,786
			Kagera	5,170	2,547	2,623
			Mwanga			
			Kaskazini	32,518	15,927	16,591
			Mwanga Kusini	9,008	4,579	4,429
			Kigoma Bangwe	12,288	6,151	6,137
			Rusimbi	16,507	7,806	8,701
			Buhanda			
			Businde	3,738	1,755	1,983
			Majengo	3,103	1,424	1,679
			Rubuga	1,699	805	894
			Machinjioni	1,954	927	1,027
			Kitongoni	9,650	4,526	5,124
			Kasimbu	2,470	1,121	1,349
			Kasingirima	2,238	1,100	1,138
			Jumla	129,857	62,396	67,461

Jedwali Na 9: Makadirio ya Idadi ya Wapiga Kura kwa Kata, 2010

Mkoa	Wilaya	Jimbo	Kata	Idadi ya Wapiga Kura		
				Jumla	Me	Ke
Shinyanga	Bariadi	Magharibi	Sapiwi	18,661	8,291	10,370
			Mwaubingi	12,568	5,624	6,944
			Mhango	11,675	5,245	6,430
			Dutwa	15,030	6,691	8,339
			Bariadi	20,848	9,688	11,160
			Somanda	17,543	8,105	9,438
			Sakwe	11,488	5,012	6,476
			Kasoli	11,419	5,484	5,935
			Gambosi	6,491	2,981	3,510
			Bunamhala	12,821	5,669	7,152
			Nyakabindi	9,649	4,379	5,270
			Ikungulyaba-shashi	8,897	4,008	4,889
			Nkololo	20,718	9,140	11,578
			Mwadobana	10,463	4,565	5,898
			Jumla	188,271	84,882	103,389
	Bariadi	Mashariki	Chinamili	11,601	4,934	6,667
			Mbita	10,908	4,943	5,965
			Nkoma	16,913	7,331	9,582
			Mwamapalala	15,668	7,199	8,469
			Luguru	15,732	7,009	8,723
			Zagayu	7,007	3,164	3,843
			Kinang'weli	6,240	2,831	3,409
			Bumera	11,529	5,102	6,427
			Mwaswale	9,339	3,876	5,463
			Sagata	10,351	4,500	5,851
	Maswa	Maswa	Mhunze	13,375	5,564	7,811
			Lagangabilili	9,893	4,300	5,593
			Jumla	138,556	60,753	77,803
			Sukuma	10,279	4,830	5,449
			Shishiyu	11,968	5,506	6,462
			Budekwa	6,824	3,122	3,702
			Dakama	8,350	3,849	4,501
			Busilili	7,518	3,538	3,980
			Lalago	12,818	5,889	6,929
			Nguliguli	8,279	3,725	4,554
			Mpindo	12,603	5,806	6,797
			Buchambi	13,667	6,233	7,434
			Nyalikungu	17,258	8,470	8,788
			Isanga	8,114	3,845	4,269
			Masela	11,258	5,222	6,036

Jedwali Na 9: Makadirio ya Idadi ya Wapiga Kura kwa Kata, 2010

Mkoa	Wilaya	Jimbo	Kata	Idadi ya Wapiga Kura		
				Jumla	Me	Ke
Shinyanga	Maswa	Maswa	Badi	8,230	3,784	4,446
			Kadoto	6,589	2,941	3,648
			Kulimi	7,459	3,387	4,072
			Nyabubinza	10,103	4,790	5,313
			Malampaka	10,340	4,962	5,378
			Ipililo	10,154	4,531	5,623
			Jumla	181,811	84,430	97,381
	Shinyanga Vijijini	Solwa	Itwangi	8,638	4,163	4,475
			Tinde	12,764	6,063	6,701
			Salawe	14,369	6,824	7,545
			Didia	7,740	3,735	4,005
			Usanda	7,593	3,620	3,973
			Ilola	4,908	2,318	2,590
			Iselamagazi	20,702	9,539	11,163
			Mwakitolyo	6,922	3,456	3,466
			Mwantini	10,688	4,869	5,819
			Pandagichiza	9,469	4,386	5,083
			Solwa	8,844	4,120	4,724
			Lyabukande	20,652	9,811	10,841
			Samuye	12,425	5,922	6,503
			Mwamala	5,330	2,520	2,810
			Usule	7,408	3,515	3,893
			Imesela	4,421	2,072	2,349
			Jumla	162,873	76,933	85,940
	Kahama	Kahama	Chona	9,400	4,337	5,063
			Malunga	5,845	2,946	2,899
			Nyandekwa	6,059	2,923	3,136
			Mpunze	11,325	5,371	5,954
			Kisuke	12,623	6,026	6,597
			Bulungwa	24,778	12,139	12,639
			Mwendakulima	5,395	2,583	2,812
			Ushetu	7,857	3,861	3,996
			KahamaMjini	26,233	13,962	12,271
			Nyihogo	9,240	4,783	4,457
			Zongomera	4,398	2,207	2,191
			Kilago	10,057	4,811	5,246
			Chambo	7,768	3,720	4,048
			Igwamanoni	8,563	4,198	4,365
			Idahina	11,331	5,793	5,538
			Uyogo	6,806	3,190	3,616
			Ulowa	14,678	7,734	6,944

Jedwali Na 9: Makadirio ya Idadi ya Wapiga Kura kwa Kata, 2010

Mkoa	Wilaya	Jimbo	Kata	Idadi ya Wapiga Kura		
				Jumla	Me	Ke
Shinyanga	Kahama	Kahama	Mhongolo	4,419	2,228	2,191
			Ukune	8,973	4,162	4,811
			Kinamapula	8,477	4,016	4,461
			Jumla	204,225	100,990	103,235
	Kahama	Msalala	Ngogwa	7,969	3,874	4,095
			Lunguya	8,672	4,293	4,379
			Bugarama	21,620	11,453	10,167
			Ngaya	6,171	3,047	3,124
			Kinaga	14,434	6,952	7,482
			Segese	18,653	9,016	9,637
			Mwalugulu	9,146	4,429	4,717
			Ntobo	4,808	2,339	2,469
			Chella	9,626	4,594	5,032
			Busangi	5,462	2,637	2,825
			Bulige	8,776	4,282	4,494
			Jana	8,044	3,890	4,154
			Isagehe	20,613	9,983	10,630
			Isaka	12,676	6,305	6,371
			Jumla	156,670	77,094	79,576
	Bukombe	Bukombe	Ilolangulu	16,889	8,298	8,591
			Bukombe	10,578	5,173	5,405
			Iyogelo	8,419	4,091	4,328
			Mbogwe	9,506	4,693	4,813
			Ushirombo	51,174	25,865	25,309
			Lugunga	9,559	4,840	4,719
			Uyovu	33,701	18,186	15,515
			Bukandwe	10,569	5,165	5,404
			Ikunguigazi	11,717	5,628	6,089
			Iponya	7,307	3,630	3,677
			Masumbwe	20,054	10,046	10,008
			Nyasato	5,328	2,596	2,732
			Runzewe	19,798	9,683	10,115
			Ushirika	10,730	5,214	5,516
			Jumla	225,329	113,108	112,221

Jedwali Na 9: Makadirio ya Idadi ya Wapiga Kura kwa Kata, 2010

Mkoa	Wilaya	Jimbo	Kata	Idadi ya Wapiga Kura		
				Jumla	Me	Ke
Shinyanga	Meatu	Kisesa	Mwandoya	12,898	5,886	7,012
			Mwabuma	6,020	2,516	3,504
			Sakasaka	12,050	5,396	6,654
			Itinje	7,850	3,682	4,168
			Lubiga	8,712	4,068	4,644
			Lingeka	8,786	3,739	5,047
			Kisesa	9,025	3,913	5,112
			Mwabusalu	6,841	3,066	3,775
			Jumla	72,182	32,266	39,916
	Meatu	Meatu	Bukundi	4,436	1,937	2,499
			Nkoma	4,621	2,173	2,448
			Imalaseko	3,486	1,631	1,855
			Ng'hoboko	5,930	2,767	3,163
			Mwamalole	6,825	3,287	3,538
			Mwamishali	6,697	3,137	3,560
			Mwamanongu	3,718	1,689	2,029
			Mwabuzo	6,348	2,988	3,360
			Kimali	6,882	3,258	3,624
			Mwanhuzi	16,276	8,150	8,126
			Mwanjoro	5,045	2,318	2,727
			Jumla	70,264	33,335	36,929
	Shinyanga Mjini	Shinyanga Mjini	Chamaguha	3,996	1,967	2,029
			Chibe	10,406	5,009	5,397
			Ibadakuli	6,238	3,015	3,223
			Ibinzamata	3,913	1,910	2,003
			Kambarage	16,465	8,226	8,239
			Kitangili	3,459	1,576	1,883
			Kizumbi	5,820	2,825	2,995
			Kolandoto	6,615	3,202	3,413
			Mjini	5,744	2,881	2,863
			Mwamalili	4,166	2,000	2,166
			Mwawaza	3,359	1,607	1,752
			Ndala	9,257	4,548	4,709
			Ngokolo	21,030	10,356	10,674
			Jumla	100,468	49,122	51,346

Jedwali Na 9: Makadirio ya Idadi ya Wapiga Kura kwa Kata, 2010

Mkoa	Wilaya	Jimbo	Kata	Idadi ya Wapiga Kura		
				Jumla	Me	Ke
Shinyanga	Kishapu	Kishapu	Shagihilu	6,382	3,090	3,292
			Mondo	8,011	3,858	4,153
			Lagana	5,251	2,664	2,587
			Talaga	5,161	2,528	2,633
			Mwikipoya	4,958	2,398	2,560
			Bubiki	10,099	4,787	5,312
			SekeBugoro	9,001	4,259	4,742
			Mwamasehele	4,107	2,035	2,072
			Ngofila	4,683	2,408	2,275
			Itilima	6,685	3,346	3,339
			Uchunga	8,665	4,198	4,467
			Somagedi	3,543	1,744	1,799
			Masanga	7,938	3,880	4,058
			Mwamalasa	6,963	3,305	3,658
			Ukenyenge	8,908	4,564	4,344
			Kiloleli	3,032	1,499	1,533
			Kishapu	9,505	4,566	4,939
			Bunambiyu	5,888	2,770	3,118
			Songwa	15,319	9,089	6,230
			Mwadui			
			Lohumbo	15,884	8,044	7,840
			Jumla	149,983	75,032	74,951
Kagera	Karagwe	Karagwe	Bugene	6,160	3,151	3,009
			Bweranyange	7,323	3,467	3,856
			Igurwa	8,844	4,366	4,478
			Ihanda	7,180	3,552	3,628
			Ihembe	3,742	1,765	1,977
			Kayanga	6,459	3,147	3,312
			Kibondo	4,513	2,166	2,347
			Kihanga	7,022	3,578	3,444
			Kiruruma	11,786	5,449	6,337
			Kituntu	11,219	5,322	5,897
			Ndama	6,586	3,254	3,332
			Nyabiyonza	4,215	1,994	2,221
			Nyaishozi	4,951	2,396	2,555
			Nyakahanga	7,383	3,666	3,717
			Nyakakika	11,452	5,492	5,960
			Nyakasimbi	4,233	2,108	2,125
			Rugu	3,929	1,892	2,037
			Jumla	116,997	56,765	60,232

Jedwali Na 9: Makadirio ya Idadi ya Wapiga Kura kwa Kata, 2010

Mkoa	Wilaya	Jimbo	Kata	Idadi ya Wapiga Kura		
				Jumla	Me	Ke
Kagera	Karagwe	Kyerwa	Bugomora	8,923	4,323	4,600
			Isingiro	7,273	3,592	3,681
			Kaisho	8,367	3,984	4,383
			Kamuli	11,727	5,558	6,169
			Kibingo	6,962	3,319	3,643
			Kimuli	10,452	4,941	5,511
			Kyerwa	7,603	3,554	4,049
			Mabira	14,069	6,857	7,212
			Murongo	5,168	2,506	2,662
			Nkwenda	22,903	10,832	12,071
			Rwabwere	7,757	3,742	4,015
			Jumla	111,204	53,208	57,996
	Bukoba	Bukoba				
			Vijijini			
			Buhendangabo	6,547	2,943	3,604
			Bujugo	3,749	1,696	2,053
			Butelankuzi	4,868	2,256	2,612
			Ibwera	3,894	1,862	2,032
			Izimbya	3,829	1,659	2,170
			Kaagya	4,640	1,993	2,647
			Kaibanja	6,521	2,851	3,670
			Kanyengereko	8,010	3,555	4,455
			Karabagaine	10,438	5,060	5,378
			Kasharu	4,266	1,843	2,423
			Katerero	4,023	1,824	2,199
			Katoma	5,527	2,539	2,988
			Katoro	9,593	4,296	5,297
			Kibirizi	9,111	4,061	5,050
			Kikomelo	7,488	3,636	3,852
			Kishanje	2,785	1,211	1,574
			Kyamulaile	5,723	2,674	3,049
			Maruku	3,461	1,529	1,932
			Mikoni	4,683	2,218	2,465
			Nyakato	6,290	2,812	3,478
			Nyakibimbili	7,307	3,234	4,073
			Rubafu	5,169	2,429	2,740
			Rubale	4,017	1,841	2,176
			Ruhunga	4,371	1,944	2,427
			Jumla	136,310	61,966	74,344

Jedwali Na 9: Makadirio ya Idadi ya Wapiga Kura kwa Kata, 2010

Mkoa	Wilaya	Jimbo	Kata	Idadi ya Wapiga Kura		
				Jumla	Me	Ke
Kagera	Mishenyi	Nkenge	Bugandika	4,889	2,154	2,735
			Bugorora	3,253	1,542	1,711
			Buyango	4,398	1,920	2,478
			Bwanjai	4,261	1,907	2,354
			Gera	2,486	1,141	1,345
			Ishozi	3,737	1,679	2,058
			Ishunju	1,732	780	952
			Kakunyu	8,022	4,011	4,011
			Kanyigo	5,625	2,560	3,065
			Kasambya	10,237	4,905	5,332
			Kashenye	2,127	962	1,165
			Kilimilile	7,492	3,387	4,105
			Kitobo	4,080	1,833	2,247
			Kyaka	7,467	3,536	3,931
			Minziro	4,454	2,025	2,429
			Nsunga	11,132	5,658	5,474
			Ruzinga	1,800	803	997
			Jumla	87,192	40,803	46,389
	Muleba	Kaskazini	Bulyakashaju	4,294	2,024	2,270
			Bumbire	8,428	5,503	2,925
			Goziba	2,245	1,532	713
			Ibuga	5,830	2,699	3,131
			Izigo	9,760	4,746	5,014
			Kagoma	6,978	3,186	3,792
			Kamachumu	8,256	3,831	4,425
			Mayondwe	8,428	5,503	2,925
			Muhutwe	5,013	2,360	2,653
			Ngenge	11,682	5,640	6,042
			Ruhanga	5,958	2,818	3,140
			Rushwa	6,695	3,034	3,661
			Jumla	83,567	42,876	40,691
	Muleba	Kusini	Biiirabo	7,866	3,596	4,270
			Buganguzi	4,854	2,122	2,732
			Bureza	2,968	1,399	1,569
			Burungura	5,972	3,022	2,950
			Ijumbi	5,790	2,702	3,088
			Ikondo	13,029	8,718	4,311
			Kabirizi	5,114	2,339	2,775
			Karambi	6,859	3,500	3,359
			Kasharunga	11,264	5,327	5,937
			Kashasha	4,509	2,083	2,426

Jedwali Na 9: Makadirio ya Idadi ya Wapiga Kura kwa Kata, 2010

Mkoa	Wilaya	Jimbo	Kata	Idadi ya Wapiga Kura		
				Jumla	Me	Ke
Kagera	Muleba	Kusini	Muleba			
			Kibanga	4,252	1,873	2,379
			Kimwani	11,485	6,299	5,186
			Kishanda	7,768	3,530	4,238
			Kyebitembe	8,301	4,070	4,231
			Magata/Karutan			
			ga	8,703	3,936	4,767
			Mazinga	13,029	8,718	4,311
			Mubunda	12,382	5,669	6,713
			Muleba	6,733	3,353	3,380
			Nshamba	10,576	4,937	5,639
			Jumla	151,454	77,193	74,261
	Biharamulo	Magharibi	Biharamulo			
			Mjini	17,918	8,796	9,122
			Kalenge	10,315	5,244	5,071
			Lusahunga	9,601	4,889	4,712
			Nyabusozi	8,403	4,079	4,324
			Nyakahura	11,327	6,110	5,217
			Nyamigogo	5,723	2,826	2,897
			Nyarubungo	11,503	5,567	5,936
			Runazi	10,955	5,317	5,638
			Jumla	85,745	42,828	42,917
	Chato	Biharamulo Mashariki	Bukome	25,419	12,473	12,946
			Buseresere	4,069	2,006	2,063
			Buziku	10,018	4,893	5,125
			Bwanga	12,105	5,716	6,389
			Bwera	3,981	1,924	2,057
			Chato	14,668	7,668	7,000
			Ichwankima	5,816	2,936	2,880
			Ilemela	9,201	4,446	4,755
			Kachwamba	9,970	4,692	5,278
			Katende	4,388	2,113	2,275
			Kigongo	6,040	3,044	2,996
			Makurugusi	15,648	8,127	7,521
			Muganza	10,418	5,432	4,986
			Nyamirembe	1,807	897	910
			Jumla	133,548	66,367	67,181

Jedwali Na 9: Makadirio ya Idadi ya Wapiga Kura kwa Kata, 2010

Mkoa	Wilaya	Jimbo	Kata	Idadi ya Wapiga Kura		
				Jumla	Me	Ke
Kagera	Ngara	Ngara	Bugarama	9,268	4,108	5,160
			Bukiriro	6,359	2,861	3,498
			Kabanga	9,280	4,295	4,985
			Kanazi	7,160	3,284	3,876
			Keza	3,101	1,359	1,742
			Kibimba	4,938	2,319	2,619
			Kirushya	4,573	2,072	2,501
			Mabawe	5,702	2,580	3,122
			Muganza	5,241	2,320	2,921
			Mugoma	5,535	2,516	3,019
			Murusagamba	6,471	2,968	3,503
			Ngara Mjini	9,448	4,944	4,504
			Ntobeye	6,168	2,850	3,318
			Nyakisasa	6,532	2,983	3,549
			Nyamiaga	8,466	4,001	4,465
			Rulenge	10,770	5,118	5,652
			Rusumo	63,187	31,873	31,314
			Jumla	172,199	82,451	89,748
	Bukoba Mjini	Bukoba Mjini	Bakoba	11,860	6,138	5,722
			Bilele	4,629	2,491	2,138
			Buhembe	2,445	1,178	1,267
			Hamugembe	10,067	5,152	4,915
			Ijuganyondo	1,558	812	746
			Kagondo	1,548	812	736
			Kahororo	2,651	1,471	1,180
			Kashai	18,299	9,454	8,845
			Kibeta	3,258	1,636	1,622
			Kitendaguro	3,069	1,580	1,489
			Miembeni	4,556	2,387	2,169
			Nshambya	4,122	2,109	2,013
			Nyanga	1,527	784	743
			Rwamishenye	7,965	4,199	3,766
			Jumla	77,554	40,203	37,351

Jedwali Na 9: Makadirio ya Idadi ya Wapiga Kura kwa Kata, 2010

Mkoa	Wilaya	Jimbo	Kata	Idadi ya Wapiga Kura		
				Jumla	Me	Ke
Mwanza	Ukerewe	Ukerewe	Bukanda	7,199	3,610	3,589
			Bukiko	3,659	1,911	1,748
			Bukindo	7,437	3,438	3,999
			Bukongo	2,505	1,128	1,377
			Bukungu	3,310	1,691	1,619
			Bwiro	9,451	4,967	4,484
			Bwiro	6,380	3,272	3,108
			Igalla	7,589	3,521	4,068
			Ilangala	17,048	8,699	8,349
			Irugwa	4,607	2,458	2,149
			Kagera	4,329	1,915	2,414
			Kagunguli	12,079	6,061	6,018
			Kakerege	1,365	629	736
			Mukituntu	8,047	3,588	4,459
			Muriti	11,410	5,477	5,933
			Murutunguru	7,797	3,614	4,183
			Nakatunguru	3,701	1,624	2,077
			Namagondo	5,157	2,357	2,800
			Namilembe	7,202	3,267	3,935
			Nansio	4,220	2,011	2,209
			Nduruma	7,510	3,454	4,056
			Ngoma	8,048	3,905	4,143
			Nkilizya	2,662	1,214	1,448
			Nyamanga	3,093	1,504	1,589
			Jumla	155,805	75,315	80,490
	Magu	Busega	Malili	7,253	3,290	3,963
			Igalukilo	5,983	2,641	3,342
			Kabita	10,382	4,644	5,738
			Mkula	13,788	6,306	7,482
			Kalemela	15,952	7,399	8,553
			Ngassamo	8,613	3,899	4,714
			Kiloleli	9,038	4,150	4,888
			Mwamanyili	8,380	3,773	4,607
			Shigala	5,797	2,631	3,166
			Badugu	5,515	2,500	3,015
			Nyaluhande	4,171	1,877	2,294
			Jumla	94,872	43,110	51,762

Jedwali Na 9: Makadirio ya Idadi ya Wapiga Kura kwa Kata, 2010

Mkoa	Wilaya	Jimbo	Kata	Idadi ya Wapiga Kura		
				Jumla	Me	Ke
Mwanza	Magu	Magu Mjini	Lubugu	6,344	2,839	3,505
			Nyanguge	5,834	2,682	3,152
			Lutale	11,962	5,992	5,970
			Mwamabanza	3,198	1,496	1,702
			Kisesa	16,532	7,845	8,687
			Bujashi	6,271	2,974	3,297
			Kongolo	6,958	3,290	3,668
			Mwamanga	5,790	2,686	3,104
			Kitongo Sima	6,203	2,954	3,249
			Nyigogo	9,735	4,608	5,127
			Sukuma	7,843	3,569	4,274
			Magu Mjini	12,527	6,040	6,487
			Shishani	12,143	5,652	6,491
			Ng'haya	8,463	3,944	4,519
			Kahangara	9,250	4,334	4,916
			Nkungulu	9,873	4,480	5,393
			Jumla	138,926	65,385	73,541
	Nyamagana	Nyamagana	Buhongwa	5,051	2,453	2,598
			Butimba	21,410	12,090	9,320
			Igogo	18,596	9,830	8,766
			Igoma	17,767	8,846	8,921
			Isamilo	11,398	5,792	5,606
			Mbugani	23,865	12,574	11,291
			Mirongo	3,695	1,914	1,781
			Mkolani	8,927	4,594	4,333
			Mkuyuni	8,415	4,279	4,136
			Nyamagana	4,110	2,254	1,856
			Pamba	14,726	7,571	7,155
			Jumla	137,960	72,197	65,763
	Kwimba	Kwimba	Mwamala	7,376	3,356	4,020
			Hungumalwa	11,041	5,173	5,868
			Igongwa	5,288	2,470	2,818
			Ngudu	12,909	6,029	6,880
			Kikubiji	8,321	3,767	4,554
			Bupamwa	6,949	3,214	3,735
			Fukalo	6,555	2,939	3,616
			Mhande	7,845	3,708	4,137
			Mwakilyambiti	6,894	3,152	3,742
			Mwang'halanga	4,963	2,335	2,628
			Ng'hundi	3,926	1,814	2,112
			Nyamilama	7,462	3,440	4,022
			Jumla	89,529	41,397	48,132

Jedwali Na 9: Makadirio ya Idadi ya Wapiga Kura kwa Kata, 2010

Mkoa	Wilaya	Jimbo	Kata	Idadi ya Wapiga Kura		
				Jumla	Me	Ke
Mwanza	Kwimba	Sumve	Bungulwa	4,263	1,963	2,300
			Iseni	7,221	3,333	3,888
			Mantare	5,164	2,367	2,797
			Walla	6,978	3,199	3,779
			Ngula	5,189	2,352	2,837
			Mwandu	4,567	2,072	2,495
			Maligisu	7,980	3,614	4,366
			Malya	6,877	3,162	3,715
			Mwabomba	4,126	1,885	2,241
			Mwagi	7,910	3,703	4,207
			Nyambiti	5,987	2,836	3,151
			Sumve	6,413	3,013	3,400
			Lyoma	5,309	2,424	2,885
			Jumla	77,984	35,923	42,061
	Sengerema	Buchosa	Kazunzu	31,238	16,881	14,357
			Nyakaliro	12,479	6,026	6,453
			Katwe	11,021	5,559	5,462
			Kalebezo	8,104	3,890	4,214
			Nyanzenda	7,560	3,626	3,934
			Nyakasungwa	8,348	4,133	4,215
			Nyakasasa	11,057	6,323	4,734
			Lugata	12,328	6,559	5,769
			Nyehunge	12,441	6,081	6,360
			Kafunzo	4,655	2,346	2,309
			Maisome	11,615	7,050	4,565
			Bupandwa	16,101	8,476	7,625
			Jumla	146,947	76,950	69,997
	Sengerema	Sengerema	Buzilasoga	5,194	2,509	2,685
			Tabaruka	11,695	5,556	6,139
			Sengerema	31,242	14,902	16,340
			Chifunfu	18,768	9,886	8,882
			Kasungamile	6,458	3,048	3,410
			Nyamazugo	7,060	3,378	3,682
			Igalula	6,105	3,031	3,074
			Kagunga	6,907	3,256	3,651
			Busisi	6,717	3,188	3,529
			Sima	9,277	4,495	4,782
			Buyagu	6,388	3,112	3,276
			Nyamatongo	12,054	5,943	6,111
			Katunguru	10,112	5,203	4,909
			Jumla	137,977	67,507	70,470

Jedwali Na 9: Makadirio ya Idadi ya Wapiga Kura kwa Kata, 2010

Mkoa	Wilaya	Jimbo	Kata	Idadi ya Wapiga Kura		
				Jumla	Me	Ke
Mwanza	Geita	Busanda	Nyachiluluma	9,168	4,728	4,440
			Nyamalimbe	10,906	5,401	5,505
			Busanda	6,903	3,306	3,597
			Rwamgasa	15,049	7,856	7,193
			Nyarugusu	18,929	9,776	9,153
			Kamena	9,361	4,536	4,825
			Bukondo	6,870	3,629	3,241
			Nyakagomba	6,607	3,284	3,323
			Chigunga	9,233	4,622	4,611
			Kaseme	12,534	6,016	6,518
			Nyakamwaga	8,344	4,083	4,261
			Bukoli	14,663	7,593	7,070
			Katoro	23,952	11,505	12,447
			Jumla	152,519	76,335	76,184
	Geita	Geita	Nkome	19,991	10,335	9,656
			Mtakuja	8,404	4,573	3,831
			Ihanamilo	8,504	4,214	4,290
			Lubanga	9,704	4,600	5,104
			Bulela	5,605	2,659	2,946
			Kasamwa	13,839	6,580	7,259
			Kalangalala	35,934	18,763	17,171
			Kamhanga	12,820	6,211	6,609
			Senga	17,531	8,786	8,745
			Nzera	16,683	8,491	8,192
			Kagu	17,791	8,962	8,829
			Jumla	166,806	84,174	82,632
	Geita	Nyang'hwale	Mwingiro	7,055	3,634	3,421
			Shabaka	5,680	2,763	2,917
			Bukwimba	6,853	3,294	3,559
			Kharumwa	8,127	3,917	4,210
			Kakora	6,291	3,085	3,206
			Nyang'hwale	9,024	4,417	4,607
			Busolwa	6,294	3,063	3,231
			Kafita	5,170	2,536	2,634
			Nyugwa	5,007	2,411	2,596
			Jumla	59,501	29,120	30,381

Jedwali Na 9: Makadirio ya Idadi ya Wapiga Kura kwa Kata, 2010

Mkoa	Wilaya	Jimbo	Kata	Idadi ya Wapiga Kura		
				Jumla	Me	Ke
Mwanza	Misungwi	Misungwi	Ukiliguru	4,094	1,958	2,136
			Koromije	8,644	4,076	4,568
			Buhingo	5,508	2,572	2,936
			Misungwi	19,529	9,439	10,090
			Bulemeji	4,341	2,161	2,180
			Ilujamate	6,693	3,158	3,535
			Nhundulu	7,304	3,460	3,844
			Busongo	7,598	3,579	4,019
			Shilalo	5,144	2,451	2,693
			Kijima	4,945	2,286	2,659
			Misasi	7,532	3,563	3,969
			Kasololo	6,678	3,117	3,561
			Igokelo	7,067	3,389	3,678
			Mwaniko	7,114	3,291	3,823
			Usagara	8,302	4,001	4,301
			Idetemya	6,356	3,051	3,305
			Kanyelegele	5,685	2,700	2,985
			Mbarika	5,850	2,771	3,079
			Lubili	4,354	2,069	2,285
			Sumbugu	5,859	2,812	3,047
			Jumla	138,597	65,904	72,693
	Ilemela	Ilemela	Bugogwa	15,810	8,081	7,729
			Buswelu	5,836	2,820	3,016
			Ilemela	14,503	7,413	7,090
			Kirumba	14,198	7,196	7,002
			Kitangiri	9,261	4,728	4,533
			Nyakato	53,435	26,978	26,457
			Nyamanoro	27,933	14,034	13,899
			Pasiansi	16,504	8,396	8,108
Mara	Tarime	Rorya	Sangabuye	4,738	2,350	2,388
			Jumla	162,218	81,996	80,222
			Bukura	7,683	3,502	4,181
			Bukwe	4,423	1,906	2,517
			Goribe	5,060	2,236	2,824
			Ikoma	4,865	2,235	2,630
			Kigunga	6,672	2,872	3,800
			Kirogo	3,729	1,715	2,014
			Kisumwa	5,284	2,291	2,993
			Kitembe	5,073	2,193	2,880
			Komuge	5,180	2,137	3,043
			Koryo	3,875	1,773	2,102
			Kyang'ombe	9,069	4,372	4,697

Jedwali Na 9: Makadirio ya Idadi ya Wapiga Kura kwa Kata, 2010

Mkoa	Wilaya	Jimbo	Kata	Idadi ya Wapiga Kura		
				Jumla	Me	Ke
Mara	Tarime	Rorya	Mirare	5,712	2,422	3,290
			Mkoma	8,469	3,954	4,515
			Nyahongo	9,240	4,170	5,070
			Nyamagaro	7,689	3,618	4,071
			Nyamtinga	5,775	2,701	3,074
			Nyamunga	5,969	2,904	3,065
			Nyathorogo	6,831	3,007	3,824
			Rabour	5,506	2,472	3,034
			Roche	3,992	1,760	2,232
			Tai	6,771	3,241	3,530
			Jumla	126,867	57,481	69,386
	Tarime	Tarime	Binagi	8,510	3,921	4,589
			Bumera	4,504	1,938	2,566
			Gorong'a	5,171	2,310	2,861
			Kemambo	5,506	2,641	2,865
			Kibasuka	8,510	3,921	4,589
			Manga	5,585	2,501	3,084
			Matongo	7,610	3,835	3,775
			Muriba	8,710	3,956	4,754
			Mwema	4,768	2,225	2,543
			Nyakonga	6,142	2,862	3,280
			Nyamwaga	6,288	2,800	3,488
			Nyandoto	6,373	2,761	3,612
			Nyanungu	9,873	4,445	5,428
			Nyarero	5,855	2,773	3,082
			Nyarukoba	6,014	2,741	3,273
			Pemba	8,430	3,838	4,592
			Sirari	15,248	7,374	7,874
			Susuni	4,612	2,090	2,522
			Tarime Mjini	20,770	9,698	11,072
			Turwa	11,210	5,177	6,033
			Jumla	159,689	73,807	85,882

Jedwali Na 9: Makadirio ya Idadi ya Wapiga Kura kwa Kata, 2010

Mkoa	Wilaya	Jimbo	Kata	Idadi ya Wapiga Kura		
				Jumla	Me	Ke
Mara	Serengeti	Serengeti	Busawe	5,372	2,365	3,007
			Ikoma	2,454	1,178	1,276
			Issenye	4,188	1,923	2,265
			Kebancha			
			bancha	5,615	2,498	3,117
			Kenyamonta	4,997	2,256	2,741
			Kisaka	4,237	1,786	2,451
			Kisangura	6,245	2,912	3,333
			Kyambahi	3,161	1,506	1,655
			Machochwe	7,459	3,452	4,007
			Manchira	5,832	2,851	2,981
			Mugumu Mjini	10,751	5,050	5,701
			Natta	3,777	1,803	1,974
			Nyamatare	6,304	2,895	3,409
			Nyambureti	5,255	2,384	2,871
			Nyamoko	5,315	2,306	3,009
			Rigicha	3,751	1,765	1,986
			Ring'wani	5,197	2,275	2,922
			Rung'abure	4,156	1,830	2,326
			Jumla	94,066	43,035	51,031
	Musoma Vijijini	Musoma Vijijini	Bugwema	3,369	1,592	1,777
			Buhemba	9,133	4,355	4,778
			Bukabwa	5,057	2,224	2,833
			Bukima	8,711	4,130	4,581
			Bukumi	6,025	3,003	3,022
			Buruma	7,465	3,183	4,282
			Buswahili	4,603	2,002	2,601
			Butiama	9,099	4,118	4,981
			Butuguri	6,469	2,774	3,695
			Bwasi	8,592	4,155	4,437
			Bwiregi	4,647	2,015	2,632
			Etaru	9,934	5,009	4,925
			Kiriba	10,042	5,048	4,994
			Kukirango	11,321	5,020	6,301
			Kyanyari	6,153	2,776	3,377
			Makojo	4,435	2,016	2,419
			Masaba	5,082	2,296	2,786
			Mugango	6,175	2,920	3,255
			Murangi	7,052	3,297	3,755
			Muriaza	5,030	2,246	2,784
			Nyakatende	8,929	4,130	4,799
			Nyambono	7,391	3,464	3,927
			Nyamimange	5,818	2,522	3,296

Jedwali Na 9: Makadirio ya Idadi ya Wapiga Kura kwa Kata, 2010

Mkoa	Wilaya	Jimbo	Kata	Idadi ya Wapiga Kura		
				Jumla	Me	Ke
Mara	Musoma Vijijini	Musoma Vijijini	Nyamrandirira	6,280	3,034	3,246
			Nyankanga	9,243	4,108	5,135
			Suguti	5,693	2,561	3,132
			Tegeruka	5,860	2,631	3,229
			Jumla	187,608	86,629	100,979
	Bunda	Bunda	Bunda	33,499	15,454	18,045
			Guta	6,574	2,991	3,583
			Hunyari	6,909	3,097	3,812
			Kabasa	5,433	2,422	3,011
			Kunzugu	5,319	2,632	2,687
			Mcharo	4,309	1,978	2,331
			Mihingo	5,244	2,202	3,042
			Mugeta	6,178	2,716	3,462
			Nyamuswa	8,625	3,743	4,882
			Salama	6,734	2,973	3,761
			Sazira	4,817	2,222	2,595
			Wariku	4,260	1,961	2,299
			Jumla	97,901	44,391	53,510
	Bunda	Mwibara	Butimba	7,201	3,385	3,816
			Igundu	5,249	2,560	2,689
			Iramba	4,955	2,428	2,527
			Kibara	9,805	4,528	5,277
			Kisorya	9,699	4,573	5,126
			Namhula	5,173	2,438	2,735
			Nansimo	7,216	3,757	3,459
			Neruma	7,570	3,469	4,101
			Jumla	56,868	27,138	29,730
	Musoma Mjini	Musoma Mjini	Buhare	3,455	1,663	1,792
			Bweri	10,588	5,316	5,272
			Iringo	5,470	2,684	2,786
			Kamunyonge	4,974	2,428	2,546
			Kigera	12,110	5,640	6,470
			Kitaji	6,222	2,987	3,235
			Makoko	5,357	2,592	2,765
			Mukendo	3,169	1,977	1,192
			Mwigobero	2,845	1,403	1,442
			Mwisenge	9,944	4,690	5,254
			Nyakato	14,156	6,866	7,290
			Nyamatare	5,170	2,455	2,715
			Nyasho	6,871	3,300	3,571
			Jumla	90,331	44,001	46,330

Jedwali Na 9: Makadirio ya Idadi ya Wapiga Kura kwa Kata, 2010

Mkoa	Wilaya	Jimbo	Kata	Idadi ya Wapiga Kura		
				Jumla	Me	Ke
Manyara	Babati	Babati Vijijini	Arri	6,570	3,310	3,260
			Bashnet	10,380	5,106	5,274
			Dabil	8,388	4,271	4,117
			Dareda	11,709	5,980	5,729
			Duru	6,116	3,160	2,956
			Gallapo	10,574	5,311	5,263
			Gidas	6,929	3,461	3,468
			Kiru	7,074	3,786	3,288
			Madunga	9,595	4,819	4,776
			Magara	6,237	3,578	2,659
			Magugu	16,343	8,534	7,809
			Mamire	11,305	5,803	5,502
			Mwada	8,775	4,802	3,973
			Qash	8,917	4,508	4,409
			Riroda	8,649	4,463	4,186
			Ufana	8,305	4,198	4,107
			Nkaiti	5,900	2,996	2,904
			Jumla	151,766	78,086	73,680
	Babati	Babati Mjini	Bagara	22,390	11,003	11,387
			Bonga	5,893	2,908	2,985
			Sigino	6,667	3,448	3,219
			Singe	5,047	2,582	2,465
			Jumla	39,997	19,941	20,056
	Hanang	Hanang	Bassotu	11,901	6,009	5,892
			Gendabi	4,608	2,337	2,271
			Sirop	2,421	1,197	1,224
			Balangdalalu	8,182	4,065	4,117
			Gidahababieg	2,463	1,237	1,226
			Gitting	6,064	3,093	2,971
			Masakta	3,576	1,799	1,777
			Masqaroda	3,120	1,551	1,569
			Measkron	5,722	2,841	2,881
			Bassodesh	6,789	3,344	3,445
			Getanuwas	6,142	3,077	3,065
			Hirbadaw	4,217	2,031	2,186
			Laghanga	5,262	2,612	2,650
			Mogitu	9,102	4,594	4,508
			Katesh	3,359	1,604	1,755
			Nangwa	10,100	5,205	4,895
			Gisambalang	3,368	1,801	1,567
			Hidet	3,214	1,702	1,512

Jedwali Na 9: Makadirio ya Idadi ya Wapiga Kura kwa Kata, 2010

Mkoa	Wilaya	Jimbo	Kata	Idadi ya Wapiga Kura		
				Jumla	Me	Ke
Manyara	Hanang	Hanang	Simbay	2,603	1,345	1,258
			Gehandu	6,191	3,025	3,166
			Ganana	3,838	1,859	1,979
			Jumla	120,943	60,714	60,229
	Mbulu	Mbulu	Yaeda Chini	3,501	1,741	1,760
			Gehandu	7,021	3,577	3,444
			Daudi	6,775	3,480	3,295
			MbuluMjini	8,566	3,990	4,576
			Bargish	5,014	2,472	2,542
			Murray	8,243	4,205	4,038
			Masieda	7,072	3,495	3,577
			Maretadu	12,217	6,089	6,128
			Haydom	14,972	7,338	7,634
			Dongobesh	10,182	4,985	5,197
			Maghang	12,357	6,112	6,245
			Sanu	7,024	3,483	3,541
			Kainam	7,619	3,840	3,779
			Tlawi	8,260	4,118	4,142
			Tumati	11,353	5,643	5,710
			Bashay	9,470	4,735	4,735
			Jumla	139,645	69,303	70,342
	Simanjiro	Simanjiro	Emboreet	3,524	1,794	1,730
			Loibor-Siret	3,705	1,908	1,797
			Loiborsoit	2,648	1,491	1,157
			Mererani	44,021	27,939	16,082
			Msitu wa			
			Tembo	5,976	3,158	2,818
			Naberera	7,079	4,002	3,077
			Ngorika	3,642	1,941	1,701
			OljoroN0.5	4,501	2,037	2,464
			Orkesumet	7,620	4,003	3,617
			RuvuRemit	1,587	701	886
			Shambarai	4,336	2,339	1,997
			Terrat	7,076	3,407	3,669
			Jumla	95,715	54,720	40,995

Jedwali Na 9: Makadirio ya Idadi ya Wapiga Kura kwa Kata, 2010

Mkoa	Wilaya	Jimbo	Kata	Idadi ya Wapiga Kura		
				Jumla	Me	Ke
Manyara	Kiteto	Kiteto	Bwagamoyo	4,208	2,008	2,200
			Dongo	8,392	4,241	4,151
			Dosidosi	3,092	1,451	1,641
			Engusero	7,599	3,743	3,856
			Kibaya	3,663	1,836	1,827
			Kijungu	4,047	1,990	2,057
			Lengatei	4,551	2,098	2,453
			Makame	2,425	1,073	1,352
			Matui	10,904	5,329	5,575
			Ndedo	1,789	835	954
			Njoro	5,411	2,826	2,585
			Olboloti	2,425	1,073	1,352
			Partimbo	11,802	6,002	5,800
			Songambe	6,953	3,540	3,413
			Sunya	8,738	4,571	4,167
	Jumla	85,999	42,616	43,383		

Jedwali Na10:Makadirio ya Idadi ya Wapiga Kura Wapya kwa kata, 2010

Mkoa	Wilaya	Jimbo	Kata	Wapiga Kura Wapya		
				Jumla	Me	Ke
Dodoma	Kondoa	Kaskazini	Kisese	966	540	426
			Thawi	930	515	415
			Bereko	1387	812	575
			Bumbuta	1573	814	759
			Busi	1532	751	781
			Changaa	1391	764	627
			Haubi	1168	675	493
			Kalamba	1055	590	465
			Kikilo	794	438	356
			Kikore	1031	590	441
			Kingale	822	425	397
			Kolo	649	347	302
			Kondoa Mjini	2684	1,303	1,381
			Kwadelo	912	472	440
			Masange	1243	738	505
			Mnenia	1021	534	487
			Pahi	2060	1,112	948
			Soera	581	320	261
			Suruke	1082	586	496
			Jumla	22,881	12,326	10,555
	Kondoa	Kusini	Makorongo	1,488	725	763
			Chandama	2,790	1,475	1,315
			Chemba	1,291	665	626
			Dalai	1,299	654	645
			Farkwa	895	502	393
			Goima	2,085	1,095	990
			Gwandi	725	338	387
			Jangalo	2,110	1,047	1,063
			Kwamtoro	796	439	357
			Lalta	659	372	287
			Mondo	1,017	588	429
			Mpendo	651	285	366
			Mrijo	1,431	757	674
			Ovada	906	507	399
			Paranga	1,060	559	501
			Sanzawa	787	439	348
			Jumla	19,990	10,447	9,543

Jedwali Na10:Makadirio ya Idadi ya Wapiga Kura Wapya kwa kata, 2010

Mkoa	Wilaya	Jimbo	Kata	Wapiga Kura Wapya		
				Jumla	Me	Ke
Dodoma	Mpwapwa	Kibakwe	Ipera	1,637	809	828
			Rudi	2,576	1,457	1,119
			Mlunduzi	2,327	1,240	1,087
			Mbuga	907	460	447
			Hii	1,684	883	801
			Massa	1,194	574	620
			Kibakwe	2,226	1,168	1,058
			Luhundwa	1,773	849	924
			Wotta	1,276	649	627
			Jumla	15,600	8,089	7,511
	Mpwapwa	Mpwapwa	Berege	2,577	1,457	1,120
			Chunyu	2,327	1,240	1,087
			Godegode	1,275	648	627
			Mpwapwa Mjini	2,002	982	1,020
			Kimagai	1,867	922	945
			Matomondo	2,151	1,048	1,103
			Mazae	909	461	448
			Mima	870	423	447
			Vinghawe	2,554	1,356	1,198
			Jumla	16,532	8,537	7,995
	Kongwa	Kongwa	Pandambili	4,027	1,964	2,063
			Mkoka	3,320	1,705	1,615
			Kibaigwa	2,190	1,121	1,069
			Sagara	2,031	1,057	974
			Sejeli	1,458	750	708
			Njoge	2,289	1,196	1,093
			Mtanana	1,361	693	668
			Zoissa	1,166	606	560
			Hogoro	3,573	1,808	1,765
			Mlali	3,381	1,673	1,708
			Iduo	1,044	471	573
			Chamkoroma	1,650	857	793
			Ugogoni	1,815	898	917
			Kongwa	1,346	704	642
			Jumla	30,651	15,503	15,148

Jedwali Na10:Makadirio ya Idadi ya Wapiga Kura Wapya kwa kata, 2010

Mkoa	Wilaya	Jimbo	Kata	Wapiga Kura Wapya		
				Jumla	Me	Ke
Dodoma	Dodoma	Dodoma	Kikuyu Kusini	661	313	348
			Hombolo	3,005	1,559	1,446
	Mjini	Mjini	Mpunguzi	1,902	936	966
			Nzuguni	1,394	649	745
			Uhuru	955	562	393
			Msalato	1,050	544	506
			Kiwanja cha Ndege	2,272	1,086	1,186
			Makole	3,863	1,874	1,989
			Chamwino	8,575	4,315	4,260
			Madukani	565	317	248
			Mkonze	1,119	523	596
			Mtumba	2,016	999	1,017
			Makutupora	2,464	1,294	1,170
			Zuzu	692	316	376
			Viwandani	1,362	654	708
			Miyuji	2,952	1,544	1,408
			Kizota	3,337	1,638	1,699
			Majengo	1,481	739	742
			Hazina	2,276	1,182	1,094
			Kikuyu Kaskazini	2,056	1,527	529
			Kilimani	955	488	467
			Tambuka Reli	1,638	804	834
			Dodoma Makulu	914	502	412
			Ng'ong'onah	1,295	663	632
			Kikombo	943	435	508
			Ipala	1,228	590	638
			Chihanga	1,439	681	758
			Mbalawala	1,066	508	558
			Nala	1,388	672	716
			Mbabala	1,313	669	644
			Jumla	56,176	28,583	27,593

Jedwali Na10:Makadirio ya Idadi ya Wapiga Kura Wapya kwa kata, 2010

Mkoa	Wilaya	Jimbo	Kata	Wapiga Kura Wapya		
				Jumla	Me	Ke
Dodoma	Bahi	Bahi	Mpalanga	898	438	460
			Ibihwa	1,041	470	571
			Mwitikira	556	280	276
			Lamaiti	1,042	512	530
			Ilindi	826	397	429
			Chibelela	789	366	423
			Ibugule	676	319	357
			Bahi	1,617	836	781
			Kigwe	1,508	741	767
			Makanda	652	335	317
			Mtitaa	759	381	378
			Chali	1,154	595	559
			Nondwa	1,323	623	700
			Mphamantwa	950	425	525
			Chikola	1,399	719	680
			Msisi	941	467	474
			Chipanga	850	384	466
			Zanka	887	462	425
			Babayu	870	409	461
			Mundemu	739	379	360
			Jumla	19,477	9,538	9,939
	Chamwino	Chilonwa	Manchali	1,026	511	515
			Ikowa	518	271	247
			Buigiri	1,466	728	738
			Membe	803	404	399
			Majeleko	707	377	330
			Chilonwa	821	459	362
			Haneti	1,074	533	541
			Segala	1,928	937	991
			Dabalo	1,537	733	804
			Msanga	876	446	430
			Msamalo	1,018	481	537
			Itiso	1,009	523	486
			Jumla	12,783	6,403	6,380

Jedwali Na10:Makadirio ya Idadi ya Wapiga Kura Wapya kwa kata, 2010

Mkoa	Wilaya	Jimbo	Kata	Wapiga Kura Wapya		
				Jumla	Me	Ke
Dodoma	Chamwino	Mtera	Igandu	1,226	561	665
			Mvumi Mission	1,381	632	749
			Mvumi Makulu	543	245	298
			Makang'wa	1,616	785	831
			Muongano	809	387	422
			Mlowa Bwawani	1,167	546	621
			Manzase	899	413	486
			Fufu	1,402	800	602
			Idifu	650	301	349
			Handali	959	441	518
			Mpwayumgu	1,021	448	573
			Nghambaku	678	360	318
			Iringa Mvumi	927	408	519
			Manda	984	469	515
			Huzi	657	323	334
			Chinugulu	467	222	245
			Jumla	15,386	7,341	8,045
Arusha	Monduli	Monduli	Engaruka	481	246	235
			Engutoto	717	344	373
			Esilalei	1446	687	759
			Lolkisale	554	253	301
			Makuyuni	539	284	255
			Moita	1059	546	513
			Monduli Juu	399	238	161
			Mondulu Mjini	1354	579	775
			Mto Wa Mbu	806	416	390
			Selela	474	228	246
			Sepeko	1355	717	638
			Jumla	9,184	4,538	4,646

Jedwali Na10:Makadirio ya Idadi ya Wapiga Kura Wapya kwa kata, 2010

Mkoa	Wilaya	Jimbo	Kata	Wapiga Kura Wapya		
				Jumla	Me	Ke
Arusha	Longido	Longido	Engarenaibor	747	375	372
			Gelai Lumbwa	630	308	322
			Gelai Melrugoi	1134	528	606
			Ketumbeine	2260	1021	1239
			Longido	1085	555	530
			Matale	723	288	435
			Namanga	1264	658	606
			Ol-Molog	836	368	468
			Tingatinga	1847	982	865
			Jumla	10,526	5,083	5,443
	Arumeru	Arumeru Magharibi	Mateves	1,062	555	507
			Oldonyosambu	1,842	935	907
			Bangata	689	343	346
			Bwawani	829	421	408
			Ilkiding'a	1,756	788	968
			Kimnyaki	2,206	1,065	1,141
			Kiranyi	5,784	2,733	3,051
			Kisongo	755	381	374
			Mlangarini	1,281	632	649
			Moivo	3,462	1,841	1,621
Moshono	1,548	794	754			
Muriet	2,413	1,380	1,033			
Musa	1,113	553	560			
Mwandet	1,456	607	849			
Nduruma	1,145	584	561			
Oljoro	480	212	268			
Olkokola	1,840	719	1,121			
Olturoto	1,778	946	832			
Oltrumet	858	446	412			
Sokoni II	3,261	1,547	1,714			
Jumla	35,558	17,482	18,076			

Jedwali Na10:Makadirio ya Idadi ya Wapiga Kura Wapya kwa kata, 2010

Mkoa	Wilaya	Jimbo	Kata	Wapiga Kura Wapya		
				Jumla	Me	Ke
Arusha	Arumeru	Arumeru Mashariki	Kikatiti	1,436	779	657
			Nkoaranga	1,558	854	704
			Akheri	1,732	862	870
			Kikwe	1,063	588	475
			King'ori	2,336	1,286	1,050
			Leguruki	1,469	752	717
			Makiba (Majengo)	1,258	618	640
			Maji ya Chai	2,186	1,185	1,001
			Maroroni	1,330	737	593
			Mbuguni	1,822	991	831
			Nkoarisambu	646	360	286
			Ngarenanyuki	1,743	940	803
			Poli	1,062	587	475
			Nkoanrua	1,782	909	873
			Seela Singisi	1,021	506	515
			Songoro	910	467	443
			Usa River	2,472	1,259	1,213
			Jumla	25,826	13,680	12,146
	Arusha Mjini	Arusha Mjini	Daraja II	3,571	1,818	1,753
			Sekei	1,498	699	799
			Elerai	6,035	2,812	3,223
			Engutoto	744	390	354
			Ngarenaro	2,536	1,242	1,294
			Baraa	878	470	408
			Kati	667	269	398
			Kaloleni	1,946	883	1,063
			Kimandolu	3,431	1,615	1,816
			Levolosi	1,887	816	1,071
			Oloirien	2,005	970	1,035
			Sokoni	6,160	3,101	3,059
			Themini	1,387	659	728
			Terrat	772	330	442
			Unga Limited	3,059	1,503	1,556
			Sombetini	5,342	2,546	2,796
			Lemara	1,727	877	850
			Jumla	43,645	21,000	22,645

Jedwali Na10:Makadirio ya Idadi ya Wapiga Kura Wapya kwa kata, 2010

Mkoa	Wilaya	Jimbo	Kata	Wapiga Kura Wapya		
				Jumla	Me	Ke
Arusha	Karatu	Karatu	Qurus	1,502	836	666
			Endamarariek	2,001	1,140	861
			Endabash	1,128	668	460
			Buger	797	474	323
			Rhotia	1,872	1,089	783
			Mbulumbulu	1,932	1,136	796
			Daa	873	546	327
			Baray	2,065	1,248	817
			Kansay	1,116	624	492
			Mang'ola	2,433	1,557	876
			Oldeani	585	331	254
			Karatu	2,079	1,097	982
			Ganako	939	502	437
			Jumla	19,322	11,248	8,074
	Ngorongoro	Ngorongoro	Orgosorok	1,755	893	862
			Digodigo	1,246	598	648
			Oldonyo - Sambu	365	169	196
			Pinyinyi	266	127	139
			Sale	266	127	139
			Malambo	930	425	505
			Nayobi	1,127	595	532
			Nainokanoka	1,641	735	906
			Olbabab	739	336	403
			Ngorongoro	1,000	452	548
			Enduleni	1,112	572	540
			Kakesio	393	174	219
			Arash	830	384	446
			Ololosokwan	1,352	695	657
			Jumla	13,022	6,282	6,740

Jedwali Na10:Makadirio ya Idadi ya Wapiga Kura Wapya kwa kata, 2010

Mkoa	Wilaya	Jimbo	Kata	Wapiga Kura Wapya		
				Jumla	Me	Ke
Kilimanjaro	Rombo	Rombo	Katangara/Mrere	929	395	534
			Kelamfua/Mokala	1,398	583	815
			Keni Aleni	927	427	500
			Keni Mengeni	841	421	420
			Kirongo/Samanga	1,367	585	782
			Kirwa/Keni	633	293	340
			Kisale/Msaranga	866	335	531
			Kitirima/Kingachi	1,676	741	935
			Mahida/Holili	1,846	902	944
			Makiidi	1,031	475	556
			Mamsera	924	464	460
			Mengwe/Manda	1,093	516	577
			Motamburu/Kitendeni	1,331	777	554
			Mrao/Keryo	701	301	400
			Nanjara/Reha	2,676	1,325	1,351
			Olele	1,117	446	671
			Shimbi	1,558	886	672
			Tarakecha/Motamburu	1,331	777	554
			Ubetu/Kahe	1,732	771	961
			Ushiri/ Ikuini	671	285	386
			Jumla	24,648	11,705	12,943
	Mwanga	Mwanga	Chomvu	1,019	507	512
			Jipe	398	214	184
			Kifula	1,158	581	577
			Kighare	918	476	442
			Kileo	1,743	936	807
			Kilomeni	535	298	237
			Kirongwe	657	346	311
			Kirya	748	392	356
			Kwakoa	1,115	583	532
			Lang` Ata	1,457	706	751
			Lembeni	2,314	1,184	1,130
			Msangeni	867	417	450
			Mwanga	2,318	1,097	1,221
			Mwaniko	1,041	551	490
			Ngujini	326	167	159
			Shighatini	922	449	473
			Jumla	17,536	8,904	8,632

Jedwali Na10:Makadirio ya Idadi ya Wapiga Kura Wapya kwa kata, 2010

Mkoa	Wilaya	Jimbo	Kata	Wapiga Kura Wapya		
				Jumla	Me	Ke
Kilimanjaro	Same	Same Magharibi	Chome	650	380	270
			Hedaru	2,953	1,341	1,612
			Kisiwani	949	468	481
			Makanya	1,144	597	547
			Mhezi	557	300	257
			Mshewa	778	421	357
			Msindo	668	370	298
			Mwembe	1,048	569	479
			Njoro	1,057	529	528
			Ruvu	1,250	649	601
			Same	3,054	1,463	1,591
			Suji	957	474	483
			Vudee	683	386	297
			Jumla	15,748	7,947	7,801
	Same	Same Mashariki	Bendera	462	239	223
			Bombo	630	345	285
			Bwambo	965	418	547
			Kihurio	1,070	526	544
			Kirangare	536	249	287
			Maore	1,658	889	769
			Mpinji	748	337	411
			Mtii	1,296	638	658
			Myamba	1,372	695	677
			Ndungu	2,172	1,073	1,099
			Vuje	1,236	626	610
			Vunta	860	374	486
			Jumla	13,005	6,409	6,596
Moshi Vijijini	Moshi Vijijini	Arusha Chini	2,289	1,344	945	
		Kibosho Kati	891	354	537	
		Kibosho Magharibi	2,695	1,577	1,118	
		Kibosho Mashariki	1,334	507	827	
		Kimochi	1,710	991	719	
		Kindi	2,197	1,088	1,109	
		Kirima	1,083	500	583	
		Mabogini	3,437	1,703	1,734	
		Mbokomu	1,711	806	905	

Jedwali Na10:Makadirio ya Idadi ya Wapiga Kura Wapya kwa kata, 2010

Mkoa	Wilaya	Jimbo	Kata	Wapiga Kura Wapya		
				Jumla	Me	Ke
Kilimanjaro	Moshi Vijijini	Moshi Vijijini	Okaoni	848	288	560
			Old Moshi Magharibi	1,573	876	697
			Old Moshi Mashariki	1,043	538	505
			Uru Kaskazini	1,261	539	722
			Uru Kusini	2,718	1,408	1,310
			Uru Mashariki	1,717	918	799
			Uru Shimbwe	525	277	248
			Jumla	27,032	13,714	13,318
		Vunjo	Kahe	2,218	1,133	1,085
			Kahe Mashariki	1,095	577	518
			Kilema Kaskazini	1,056	629	427
			Kilema Kati	627	275	352
			Kilema Kusini	2,670	1,373	1,297
			Kirua Vunjo Kusini	2,285	1,212	1,073
			Kirua Vunjo Magharibi	1,163	550	613
			Kirua Vunjo Mashariki	1,087	560	527
			Makuyuni	2,669	1,266	1,403
			Mamba Kaskazini	978	493	485
			Mamba Kusini	1,212	650	562
			Marangu Magharibi	2,003	960	1,043
			Marangu Mashariki	3,355	1,652	1,703
			Mwika Kaskazini	2,086	1,124	962
			Mwika Kusini	2,366	1,321	1,045
			Jumla	26,870	13,775	13,095
	Hai	Hai	Hai Mjini	3,300	1,552	1,748
			Machame Kaskazini	3,493	1,870	1,623
			Machame Kusini	3,599	1,938	1,661
			Machame Magharibi	794	415	379
			Machame Mashariki	2,889	1,399	1,490
			Machame Uroki	1,320	705	615
			Masama Kusini	1,199	597	602
			Masama Magharibi	2,563	1,299	1,264
			Masama Mashariki	3,369	1,682	1,687
			Masama Rundugai	2,419	1,294	1,125
			Jumla	24,945	12,751	12,194

Jedwali Na10:Makadirio ya Idadi ya Wapiga Kura Wapya kwa kata, 2010

Mkoa	Wilaya	Jimbo	Kata	Wapiga Kura Wapya		
				Jumla	Me	Ke
Kilimanjaro	Siha	Siha	Siha Kaskazini	1,510	811	699
			Siha Kati	6,335	3,181	3,154
			Siha Magharibi	3,394	1,867	1,527
			Siha Mashariki	2,018	1,092	926
			Jumla	13,257	6,951	6,306
	Moshi Mjini	Moshi Mjini	Bondeni	1,188	615	573
			Kaloleni	1,419	786	633
			Karanga	1,769	1,054	715
			Kiborloni	1,656	760	896
			Kilimanjaro	1,554	624	930
			Kiusa	1,502	788	714
			Korongoni	4,268	1,920	2,348
			Longuo "B"	1,409	682	727
			Majengo	5,031	2,560	2,471
			Mawenzi	509	206	303
			Mji Mpya	2,837	1,428	1,409
			Msaranga	1,986	1,006	980
			Njoro	2,708	1,495	1,213
			Pasua	4,682	2,273	2,409
			Rau	3,079	1,570	1,509
			Jumla	35,597	17,767	17,830
Tanga	Lushoto	Bumbuli	Tamota	1,514	706	808
			Mgwashi	1,973	949	1,024
			Bumbuli	1,687	829	858
			Mamba	1,030	546	484
			Baga	742	390	352
			Funta	928	377	551
			Mayo	1,294	601	693
			Mbuzii	577	286	291
			Vuga	1,415	712	703
			Mponde	1,087	592	495
			Soni	1,491	837	654
			Milingano	1,036	438	598
			Jumla	14,774	7,263	7,511

Jedwali Na10:Makadirio ya Idadi ya Wapiga Kura Wapya kwa kata, 2010

Mkoa	Wilaya	Jimbo	Kata	Wapiga Kura Wapya		
				Jumla	Me	Ke
Tanga	Lushoto	Lushoto	Lushoto	3,101	1,638	1,463
			Kwai	1,260	691	569
			Malibwi	2,207	844	1,363
			Ubiri	1,621	882	739
			Mlola	1,233	452	781
			Makanya	1,056	379	677
			Gare	1,245	686	559
			Ngwelo	326	112	214
			Jumla	12,049	5,684	6,365
	Lushoto	Mlalo	Mbaramo	891	369	522
			Shume	3,109	1,316	1,793
			Hemtoye	638	226	412
			Mnazi	864	423	441
			Lunguza	603	265	338
			Malindi	2,880	1,277	1,603
			Mtae	1,176	367	809
			Rangwi	1,415	597	818
			Mlalo	1,578	717	861
			Sunga	1,748	487	1,261
			Mng'aro	544	230	314
			Mwangoi	1,692	672	1,020
			Jumla	17,138	6,946	10,192
	Korogwe	Korogwe	Korogwe	5,825	2,946	2,879
			Mjini	758	395	363
			Magunga	1,370	737	633
			Ngombezi	664	392	272
			Jumla	8,617	4,470	4,147
		Korogwe Vijijini	Bungu	1,468	754	714
			Chekelei	726	363	363
			Dindira	1,709	927	782
			Kerenge	1,443	800	643
			Kizara	1,430	732	698
			Kwagunda	869	490	379
			Lutindi	798	479	319
			Magoma	1,341	725	616
			Makuyuni	2,676	1,362	1,314

Jedwali Na10:Makadirio ya Idadi ya Wapiga Kura Wapya kwa kata, 2010

Mkoa	Wilaya	Jimbo	Kata	Wapiga Kura Wapya		
				Jumla	Me	Ke
Tanga	Korogwe	Korogwe Vijijini	Mashewa	1,092	550	542
			Mazinde	2,186	1,158	1,028
			Mkalamo	1,474	759	715
			Mkomazi	690	387	303
			Mnyuzi	2,451	1,346	1,105
			Mombo	2,081	1,093	988
			Vugiri	1,986	1,090	896
			Jumla	24,420	13,015	11,405
	Muheza	Mkinga	Daluni	645	298	347
			Moa	966	471	495
			Mtimbwani	506	259	247
			Kigongoi	661	330	331
			Mhinduro	1474	799	675
			Duga	1594	741	853
			Gombero	1369	670	699
			Kwale	541	296	245
			Manza	724	322	402
			Maramba	3242	1,711	1,531
			Mkinga	906	426	480
			Mwakijembe	689	365	324
			Jumla	13,317	6,688	6,629
	Muheza	Muheza	Lusanga	1,071	579	492
			Bwembwera	417	231	186
			Kisiwani	1,579	909	670
			Songa	1,046	584	462
			Kicheba	586	328	258
			Kigombe	780	399	381
			Kilulu	807	443	364
			Kwafungo	1,024	561	463
			Magoroto	609	326	283
			Misalai	1,546	869	677
			Mtindiro	1,241	724	517
			Potwe	583	337	246
			Magila	746	418	328
			Majengo	1,563	816	747
			Masuguru	1,374	757	617
			Mbaramo	862	466	396

Jedwali Na10:Makadirio ya Idadi ya Wapiga Kura Wapya kwa kata, 2010

Mkoa	Wilaya	Jimbo	Kata	Wapiga Kura Wapya		
				Jumla	Me	Ke
Tanga	Muheza	Muheza	Misozwe	550	294	256
			Mkuzi	892	474	418
			Ngomeni	858	453	405
			Nkumba	1,225	677	548
			Pande	829	426	403
			Tingeni	669	371	298
			Zirai	1,010	599	411
			Jumla	21,867	12,041	9,826
	Tanga	Tanga Mjini	Mzizima	1,333	743	590
			Msambweni	1,904	953	951
			Ngamiani Kask.	830	443	387
			Ngamiani Kati	1,184	663	521
			Nguvumali	3,405	1,887	1,518
			Makorora	3,205	1,661	1,544
			Marungu	279	133	146
			Tangasisi	1,645	849	796
			Kiomoni	816	430	386
			Pongwe	1,522	855	667
			Chumbageni	2,998	1,583	1,415
			Majengo	1,738	899	839
			Mabokweni	571	316	255
			Chongoleani	563	270	293
			Duga	2,300	1,203	1,097
			Mwanzange	1,343	702	641
			Usagara	2,316	1,227	1,089
			Mzingani	4,276	2,335	1,941
			Mabawa	4,846	2,610	2,236
			Tongoni	579	312	267
			Maweni	1,556	907	649
			Kirare	532	299	233
			Central	1,572	965	607
			Ngamiani Kusini	1,779	943	836
Jumla			43,092	23,188	19,904	

Jedwali Na10:Makadirio ya Idadi ya Wapiga Kura Wapya kwa kata, 2010

Mkoa	Wilaya	Jimbo	Kata	Wapiga Kura Wapya		
				Jumla	Me	Ke
Tanga	Pangani	Pangani	Bweni	177	109	68
			Bushiri	554	278	276
			Ubangaa	350	185	165
			Kipumbwi	653	335	318
			Madanga	416	251	165
			Kimang'a	411	249	162
			Pangani Mash.	725	409	316
			Pangani Magh.	768	410	358
			Mwera Ward	596	324	272
			Tungamaa	255	129	126
			Mikinguni	478	250	228
			Mkwaja	555	303	252
			Mkalamo	531	266	265
			Jumla	6,469	3,498	2,971
	Handeni	Handeni	Chanika	4,361	2,259	2,102
			Kabuku	1,349	674	675
			Kang'ata	1,181	608	573
			Kiva	889	443	446
			Komkonga	1,418	667	751
			Kwaluguru	1,259	620	639
			Kwamatuku	935	525	410
			Kwamsisi	1,189	610	579
			Kwankonje	2,165	1,086	1,079
			Kwasunga	799	348	451
			Kwedizinga	1,459	800	659
			Mazingira	1,518	758	760
			Mgambo	1,925	1,072	853
			Misima	1,728	766	962
			Mkata	2,933	1,351	1,582
			Ndolwa	2,296	1,071	1,225
			Segera	1,879	940	939
			Sindeni	1,581	816	765
			Vibaoni	2,708	1,468	1,240
			Jumla	33,572	16,882	16,690

Jedwali Na10:Makadirio ya Idadi ya Wapiga Kura Wapya kwa kata, 2010

Mkoa	Wilaya	Jimbo	Kata	Wapiga Kura Wapya		
				Jumla	Me	Ke
Tanga	Kilindi	Kilindi	Pagwi	1,239	655	584
			Kwediboma	1,855	982	873
			Kimbe	953	491	462
			Negero	898	430	468
			Kikunde	1,603	811	792
			Lwande	1,326	673	653
			Masagalu	1,187	588	599
			Kisangasa	811	395	416
			Saunyi	360	170	190
			Jaila	1,336	665	671
			Mkindi	944	418	526
			Songe	1,497	739	758
			Mvungwe	3,406	1,619	1,787
			Msanja	1,568	751	817
			Kilindi	1,073	545	528
			Jumla	20,056	9,932	10,124
Morogoro	Kilosa	Gairo	Chagongwe	834	410	424
			Chakwale	3,264	1,610	1,654
			Chanjale	1,470	735	735
			Gairo	4,392	2,160	2,232
			Iyogwe	1,889	979	910
			Kibedya	1,540	735	805
			Mandegwe	972	557	415
			Rubebo	2,163	1,033	1,130
			Jumla	16,524	8,219	8,305
	Kilosa	Kilosa	Berega	1,611	871	740
			Chanzuru	1,342	674	668
			Dumila	2,415	1,249	1,166
			Kasiki	789	453	336
			Kidete	1,156	611	545
			Kimamba'A'	597	267	330
			Kimamba'B'	595	301	294
			Lumbiji	690	361	329
			Lumuna	1,226	619	607
			Magole	1,922	986	936
			Magomeni	972	488	484
			Magubike	1,470	765	705

Jedwali Na10:Makadirio ya Idadi ya Wapiga Kura Wapya kwa kata, 2010

Mkoa	Wilaya	Jimbo	Kata	Wapiga Kura Wapya		
				Jumla	Me	Ke
Morogoro	Kilosa	Kilosa	Mamboya	2,365	1,203	1,162
			Mbumi	572	284	288
			Mkwatani	978	468	510
			Msowero	1,796	912	884
			Rudewa	1,421	696	725
			Jumla	21,917	11,208	10,709
	Kilosa	Mikumi	Kidodi	4,760	2,505	2,255
			Kilangali	783	380	403
			Kisanga	1,090	552	538
			Mabwerebwere	2,057	1,057	1,000
			Malolo	1,057	596	461
			Masanze	658	360	298
			Mikumi	1,958	972	986
			Ruhembe	1,681	854	827
			Ulaya	1,395	690	705
			Uleling'ombe	352	185	167
			Vidunda	1,070	587	483
			Zombo	954	496	458
			Jumla	17,815	9,234	8,581
	Morogoro	Morogoro Kusini	Bwakirajuu	529	205	324
			Kisaki	1436	656	780
			Singisa	1095	481	614
			Bwakira chini	1163	557	606
			Mnganzi	938	480	458
			Kasanga	869	389	480
			Kolero	791	365	426
			Mvuha	943	480	463
			Lundi	843	406	437
			Mtombozi	795	377	418
			Kisemu	1476	746	730
			KibungoJuu	546	262	284
			Kibogwa	664	315	349
			Selembala	531	285	246
			Tawa	1006	506	500
			Jumla	13,625	6,510	7,115

Jedwali Na10:Makadirio ya Idadi ya Wapiga Kura Wapya kwa kata, 2010

Mkoa	Wilaya	Jimbo	Kata	Wapiga Kura Wapya		
				Jumla	Me	Ke
Morogoro	Morogoro	Morogoro Kusini	Mkambalani/			
		Mashariki	Kingolwira	1,099	593	506
			Mikese	1,925	992	933
			Mkuyuni	1,972	914	1,058
			Kiroka	2,281	1,090	1,191
			Tegetero	635	299	336
			Ngerengere	1,768	935	833
			Kidugalo	990	517	473
			Tununguo	591	346	245
			Mkulazi	479	238	241
			Kinole	1,269	608	661
			Jumla	13,009	6,532	6,477
	Kilombero	Kilombero	Mlimba	4,165	1,981	2,184
			Utengule	668	335	333
			Uchindile	221	120	101
			Mchombe	3,251	1,740	1,511
			Mbingu	1,643	886	757
			Mofu	529	273	256
			Ifakara	6,367	3,209	3,158
			Lumemo	2,088	1,067	1,021
			Idete	1,663	871	792
			Kisawasawa	1,089	551	538
			Mkula	962	491	471
			Sanje	1,243	643	600
			Chisano	314	157	157
			Kibaoni	2,699	1,360	1,339
			Kiberege	2,121	1,070	1,051
			Kidatu	4,918	2,623	2,295
			Masagati	653	285	368
			Mang'ula	3,642	1,843	1,799
			Chita	1,933	997	936
			Jumla	40,169	20,502	19,667

Jedwali Na10:Makadirio ya Idadi ya Wapiga Kura Wapya kwa kata, 2010

Mkoa	Wilaya	Jimbo	Kata	Wapiga Kura Wapya		
				Jumla	Me	Ke
Morogoro	Ulanga	Ulanga Magharibi	Kichangani	569	317	252
			Lupiro	1392	706	686
			Mtimbira	1075	539	536
			Itete	1863	888	975
			Sofi	692	353	339
			Biro	482	266	216
			Malinyi	2893	1,472	1,421
			Ngoheranga	442	236	206
			Minepa	1443	782	661
			Usangule	1103	504	599
			K/Mpepo	284	139	145
			Iragua	750	392	358
			Jumla	12,988	6,594	6,394
	Ulanga	Ulanga Mashariki	Vigoi	1,329	699	630
			Msogezi	611	351	260
			Isongo	774	376	398
			Sali	344	171	173
			Euga	371	196	175
			Lukande	231	126	105
			Mbuga	680	341	339
			Mahenge	962	489	473
			C/Mbola	534	250	284
			Mwaya	751	354	397
			Ilonga	1,084	552	532
			Ruaha	858	439	419
			Jumla	8,529	4,344	4,185
	Morogoro Mjini	Morogoro Mjini	Bigwa	941	502	439
			Boma	1650	924	726
			Kichangani	2208	1,117	1,091
			Kihonda	1820	968	852
			Kilakala	2570	1,197	1,373
			Kingo	707	404	303
			Kingolwira	1488	778	710
			Mafiga	2735	1,361	1,374
			Mazimbu	8993	4,521	4,472

Jedwali Na10:Makadirio ya Idadi ya Wapiga Kura Wapya kwa kata, 2010

Mkoa	Wilaya	Jimbo	Kata	Wapiga Kura Wapya		
				Jumla	Me	Ke
Morogoro	Morogoro Mjini	Morogoro Mjini	Mbuyuni	1463	706	757
			MjiMkuu	1052	542	510
			MjiMpya	1757	826	931
			Mlimani	1249	613	636
			Mwembesongo	4892	2,464	2,428
			Mzinga	1113	562	551
			SabaSaba	515	266	249
			SultaniArea	577	293	284
			Uwanja wa Ndege	1943	928	1,015
			Uwanja wa Taifa	1311	619	692
			Jumla	38,984	19,591	19,393
	Mvomero	Mvomero	Kikeo	1,242	587	655
			Bunduki	547	277	270
			Tchenzema	848	411	437
			Mvomero	3,062	1,557	1,505
			Kanga	1,574	811	763
			Mtibwa	3,656	2,065	1,591
			Sungaji	1,629	830	799
			Diongoya	2,021	1,032	989
			Hembeti	2,043	1,058	985
			Kibati	2,121	977	1,144
			Doma	1,024	555	469
			Mzumbe	1,886	944	942
			Mlali	2,054	1,080	974
			Langali	812	404	408
			Mhonda	2,001	1,052	949
			Maskati	1,071	548	523
			Melela	1,125	516	609
			Jumla	28,716	14,704	14,012
Pwani	Bagamoyo	Bagamoyo	Dunda	1,948	972	976
			Magomeni	2,572	1,342	1,230
			Yombo	791	421	370
			Kiromo	615	337	278
			Zinga	1,931	1,064	867
			Vigwaza	1,604	826	778
			Jumla	9,461	4,962	4,499

Jedwali Na10:Makadirio ya Idadi ya Wapiga Kura Wapya kwa kata, 2010

Mkoa	Wilaya	Jimbo	Kata	Wapiga Kura Wapya		
				Jumla	Me	Ke
Pwani	Bagamoyo	Chalinze	Miono	2,210	1,089	1,121
			Mkange	1,154	582	572
			Chalinze	4,013	2,015	1,998
			Lugoba	1,943	1,005	938
			Mbwewe	2,055	1,031	1,024
			Kibindu	911	474	437
			Msata	1,008	525	483
			Ubenazomози	1,812	941	871
			Kiwangwa	1,866	979	887
			Talawanda	1,005	533	472
			Jumla	17,977	9,174	8,803
	Kibaha	Kibaha Mjini	Kibaha	4,722	2,411	2,311
			Mailimoja	3,032	1,626	1,406
			Tumbi	1,057	542	515
			Visiga	909	506	403
			Jumla	9,720	5,085	4,635
	Kibaha	Kibaha Vijijini	Kwala	1,353	716	637
			Magindu	712	375	337
			Mlandizi	4,370	2,265	2,105
			Ruvu	446	237	209
			Soga	1,969	1,018	951
			Jumla	8,850	4,611	4,239

Jedwali Na10:Makadirio ya Idadi ya Wapiga Kura Wapya kwa kata, 2010

Mkoa	Wilaya	Jimbo	Kata	Wapiga Kura Wapya		
				Jumla	Me	Ke
Pwani	Kisarawe	Kisarawe	Kisarawe	1,671	1,027	644
			Msimbu	893	461	432
			Masaki	554	289	265
			Kibuta	981	568	413
			Marumbo	649	337	312
			Maneromango	1,029	604	425
			Msanga	516	286	230
			Marui	423	232	191
			Cholesamvula	944	545	399
			Vikumbulu	384	210	174
			Mafinzi	628	333	295
			Kuruhi	265	155	110
			Mzena	595	320	275
			Vihingo	349	194	155
			Kiluvya	933	508	425
			Jumla	10,814	6,069	4,745
	Mkuranga	Mkuranga	Mkuranga	2,803	1,436	1,367
			Tambani	1,471	756	715
			Vikindu	2,531	1,286	1,245
			Mbezi	874	453	421
			Shungubweni	302	157	145
			Kisiju	1,692	944	748
			Magawa	1,010	537	473
			Kitomondo	1,156	538	618
			Lukanga	1,339	656	683
			Nyamato	1,290	675	615
			Kimanzichana	1,814	828	986
			Mkamba	1,365	638	727
			Panzuo	533	303	230
			Bupu	495	249	246
			Mwalusembe	1,174	559	615
			Jumla	19,849	10,015	9,834

Jedwali Na10:Makadirio ya Idadi ya Wapiga Kura Wapya kwa kata, 2010

Mkoa	Wilaya	Jimbo	Kata	Wapiga Kura Wapya		
				Jumla	Me	Ke
Pwani	Rufiji	Kibiti	Kibiti	3,299	1,658	1,641
			Mbuchi	747	351	396
			Bungu	2,645	1,215	1,430
			Mahege	1,077	527	550
			Maparoni	724	377	347
			Mtunda	818	393	425
			Ruaruke	823	394	429
			Kiongoroni	631	336	295
			Mchukwi	1,089	482	607
			Salale	1,071	618	453
			Jumla	12,924	6,351	6,573
	Rufiji	Rufiji	Mbwara	833	388	445
			Chumbi	1,297	627	670
			Ikwiriri	1,233	626	607
			Mkongo	554	282	272
			Mwaseni	640	310	330
			Ngorongo	1,231	632	599
			Utete	1,330	662	668
			Mgomba	646	311	335
			Umwe	877	421	456
			Jumla	8,641	4,259	4,382
	Mafia	Mafia	Kirongwe	567	273	294
			Kanga	389	204	185
			Baleni	1,053	543	510
			Miburani	487	235	252
			Kiegeani	424	246	178
			Kilindoni	1,730	914	816
			Jibondo	489	272	217
			Jumla	5,139	2,687	2,452

Jedwali Na10: Makadirio ya Idadi ya Wapiga Kura Wapya kwa kata, 2010

Mkoa	Wilaya	Jimbo	Kata	Wapiga Kura Wapya		
				Jumla	Me	Ke
D'Salaam	Kinondoni	Kawe	Bunju	1,804	876	928
			Kawe	10,293	4,984	5,309
			Kunduchi	7,535	3,864	3,671
			Mbweni	273	150	123
			Mikocheni	2,851	1,310	1,541
			Msasani	4,550	2,132	2,418
			Jumla	27,306	13,316	13,990
	Kinondoni	Kinondoni	Hananasif	3,425	1,616	1,809
			Kigogo	3,814	1,856	1,958
			Kijitonyama	5,277	2,372	2,905
			Kinondoni	2,351	1,117	1,234
			Magomeni	2,419	1,139	1,280
			Makumbusho	5,659	2,727	2,932
			Mwananyamala	4,671	2,149	2,522
			Mzimuni	2,711	1,302	1,409
			Ndugumbi	3,828	1,836	1,992
			Tandale	4,693	2,367	2,326
			Jumla	38,848	18,481	20,367
	Kinondoni	Ubungo	Goba	599	323	276
			Kibamba	1,611	798	813
			Kimara	7,037	3,266	3,771
			Mabibo	7,647	3,640	4,007
			Makuburi	4,139	1,991	2,148
			Makurumla	5,613	2,799	2,814
			Manzese	7,110	3,490	3,620
			Mbezi	3,069	1,472	1,597
			Mburahati	2,237	1,065	1,172
			Sinza	4,409	1,820	2,589
			Ubungo	4,887	2,252	2,635
			Jumla	48,358	22,916	25,442

Jedwali Na10:Makadirio ya Idadi ya Wapiga Kura Wapya kwa kata, 2010

Mkoa	Wilaya	Jimbo	Kata	Wapiga Kura Wapya		
				Jumla	Me	Ke
D'Salaam	Temeke	Kigamboni	Chamazi	667	319	348
			Charambe	7,769	3,602	4,167
			Kibada	239	109	130
			Kigamboni	3,657	1,923	1,734
			Kimbiji	274	165	109
			Kisarawe Ii	299	151	148
			Mbagala	6,743	3,316	3,427
			Mbagala Kuu	6,752	3,269	3,483
			Mjimwema	804	423	381
			Pemba Mnazi	379	193	186
			Somangila	803	420	383
			Toangoma	1,120	534	586
			Vijibweni	407	189	218
			Jumla	29,913	14,613	15,300
	Temeke	Temeke	Azimio	5,786	2,800	2,986
			Chang'ombe	2,150	1,037	1,113
			Keko	3,363	1,735	1,628
			Kurasini	3,568	1,704	1,864
			Makangarawe	3,710	1,791	1,919
			Miburani	4,054	1,917	2,137
			Mtoni	4,875	2,413	2,462
			Sandali	3,951	1,975	1,976
			Tandika	4,114	2,009	2,105
			Temeke	2,707	1,318	1,389
			Yombo Vituka	5,772	2,826	2,946
			Jumla	44,050	21,525	22,525
	Ilala	Ilala	Gerezani	578	275	303
			Ilala	3,513	1,564	1,949
			Jangwani	1,941	1,117	824
			Kariakoo	984	495	489
			Kisutu	428	183	245
			Kivukoni	460	182	278
			Mchafukoge	540	246	294
			Mchikichini	2,185	1,127	1,058
			Upanga Magharibi	1,018	414	604
			Upanga Mashariki	660	262	398
			Jumla	12,307	5,865	6,442

Jedwali Na10:Makadirio ya Idadi ya Wapiga Kura Wapya kwa kata, 2010

Mkoa	Wilaya	Jimbo	Kata	Wapiga Kura Wapya		
				Jumla	Me	Ke
D'Salaam	Ilala	Ukonga	Buguruni	6,718	3,192	3,526
			Chanika	1,729	829	900
			Kinyerezi	445	230	215
			Kipawa	5,205	2,515	2,690
			Kitunda	2,089	1,042	1,047
			Kiwalani	6,189	2,978	3,211
			Msongola	520	253	267
			Pugu	1,444	800	644
			Segerea	7,834	3,704	4,130
			Tabata	4,815	2,211	2,604
			Ukonga	7,625	3,777	3,848
			Vingunguti	6,748	3,256	3,492
			Jumla	51,361	24,787	26,574
Lindi	Kilwa	Kilwa Kaskazini	Chumo	7,788	3,406	4,382
			Kandawale	2,283	1,111	1,172
			Kinjumbi	6,698	3,151	3,547
			Kipatimu	11,056	5,153	5,903
			Miguruwe	1,395	666	729
			Mingumbi	5,238	2,317	2,921
			Miteja	2,573	1,168	1,405
			Mitole	1,696	808	888
			Njinjo	2,794	1,215	1,579
			Tingi	3,047	1,509	1,538
			Jumla	44,568	20,504	24,064
	Kilwa	Kilwa Kusini	Kikole	2,103	1,001	1,102
			Kiranjeranje	4,014	1,837	2,177
			Kivinje/Singino	7,994	3,900	4,094
			Lihimalyao	4,137	1,830	2,307
			Likawage	1,874	925	949
			Mandawa	5,564	2,534	3,030
			Masoko	1,549	835	714
			Najirinji	583	295	288
			Pande Mikoma	1,149	581	568
			Songosongo	1,856	1,169	687
			Jumla	30,823	14,907	15,916

Jedwali Na10:Makadirio ya Idadi ya Wapiga Kura Wapya kwa kata, 2010

Mkoa	Wilaya	Jimbo	Kata	Wapiga Kura Wapya		
				Jumla	Me	Ke
Lindi	Lindi Vijijini	Mchinga	Chikonji	628	311	317
			Kilolambwani	700	388	312
			Kitomanga	409	210	199
			Kiwawa	319	160	159
			Matimba	516	259	257
			Mbanja	382	199	183
			Mchinga	1,178	573	605
			Milola	1,076	547	529
			Mipingo	650	340	310
			Nangaru	546	280	266
			Ng'apa	764	392	372
			Rutamba	1,196	583	613
			Tandangongoro	359	194	165
			Jumla	8,723	4,436	4,287
	Lindi Vijijini	Mtama	Chiponda	522	287	235
			Kiwalala	1,241	640	601
			Mandwanga	840	411	429
			Mingoyo	1,063	527	536
			Mnara	937	482	455
			Mnolela	1,071	517	554
			Mtama	1,158	598	560
			Mtua	705	357	348
			Nachunyu	1,228	609	619
			Nahukahuka	414	230	184
			Namupa	615	378	237
			Nyangamara	618	294	324
			Nyangao	1,682	866	816
			Nyengedi	658	333	325
			Sudi	1,031	484	547
			Jumla	13,783	7,013	6,770

Jedwali Na10:Makadirio ya Idadi ya Wapiga Kura Wapya kwa kata, 2010

Mkoa	Wilaya	Jimbo	Kata	Wapiga Kura Wapya		
				Jumla	Me	Ke
Lindi	Nachingwea	Nachingwea	Chiola	453	253	200
			Kiegei	387	188	199
			Kilimanihewa	437	239	198
			Kilimarondo	739	445	294
			Kipara	456	220	236
			Lionja	790	425	365
			Marambo	932	479	453
			Matekwe	413	222	191
			Mbondo	620	298	322
			Mkoka	571	309	262
			Mkotokuyana	352	182	170
			Mnerongongo	477	233	244
			Mnero Miembeni	761	364	397
			Mpiruka	618	298	320
			Mtua	632	364	268
			Naipanga	1,006	494	512
			Namapwia	432	202	230
			Namatula	458	240	218
			Nambambo	1,993	1,058	935
			Namikango	375	187	188
			Nangowe	1,022	565	457
			Nditi	345	152	193
			Ndomoni	524	290	234
			Ruponda	564	293	271
			Stesheni	971	500	471
			Naipingo	971	500	471
			Jumla	17,299	9,000	8,299
	Liwale	Liwale	Barikiwa	2,860	1,403	1,457
			Kiangara	325	145	180
			Kimambi	404	227	177
			Kibutuka	316	161	155
			Liwale 'B'	3,724	1,805	1,919
			Liwale Mjini	2,691	1,438	1,253
			Makata	3,023	1,380	1,643
			Mangirikiti	3,021	1,431	1,590
			Mbaya	4,503	2,131	2,372
			Mihumo	2,223	1,035	1,188
			Mirui	2,240	1,125	1,115

Jedwali Na10:Makadirio ya Idadi ya Wapiga Kura Wapya kwa kata, 2010

Mkoa	Wilaya	Jimbo	Kata	Wapiga Kura Wapya		
				Jumla	Me	Ke
Lindi	Liwale	Liwale	Mkutano	951	475	476
			Mlembwe	1,216	571	645
			Mpigamiti	1,025	483	542
			Nangano	1,173	551	622
			Ngongowe	3,765	1,974	1,791
			Jumla	33,460	16,335	17,125
	Ruangwa	Ruangwa	Chienjele	851	396	455
			Chunyu	638	341	297
			Likunja	813	438	375
			Luchelegwa	1,316	683	633
			Makanjiro	278	146	132
			Malolo	1,454	775	679
			Mandarawe	372	179	193
			Mandawa	959	492	467
			Mbekenjera	1,227	606	621
			Mnacho	1,499	787	712
			Nambilanje	595	312	283
			Namichiga	982	479	503
			Narung'ombe	729	353	376
			Nkowe	607	344	263
			Ruangwa	1,295	642	653
			Jumla	13,615	6,973	6,642
	Lindi Mjini	Lindi Mjini	Jamhuri	990	602	388
			Makonde	239	137	102
			Matopeni	651	343	308
			Mikumbi	437	229	208
			Mitandi	411	202	209
			Msinjahili	778	391	387
			Mtanda	1,078	601	477
			Mwenge	423	203	220
			Nachingwea	466	224	242
			Ndoro	359	170	189
			Rahaleo	411	202	209
			Rasbura	698	333	365
			Wailes	492	232	260
			Jumla	7,433	3,869	3,564

Jedwali Na10:Makadirio ya Idadi ya Wapiga Kura Wapya kwa kata, 2010

Mkoa	Wilaya	Jimbo	Kata	Wapiga Kura Wapya		
				Jumla	Me	Ke
Mtwara	Mtwara Vijijini	Mtwara Vijijini	Chawi	605	277	328
			Dihimba	761	353	408
			Kiromba	860	398	462
			Kitaya	844	400	444
			Kitere	1,351	690	661
			Madimba	1,230	616	614
			Mahurunga	1,309	633	676
			Mayanga	874	445	429
			Mnima	1,052	529	523
			Mtiniko	1,213	606	607
			Namtumbuka	1,409	680	729
			Nanguruwe	1,140	531	609
			Nanyamba	1,956	940	1,016
			Naumbu	889	400	489
			Ndumbwe	956	484	472
			Nitekela	946	430	516
			Njengwa	810	394	416
			Ziwani	1,890	982	908
			Jumla	20,095	9,788	10,307
	Newala	Newala	Chilangala	904	437	467
			Chitekete	670	312	358
			Chiwonga/Nandwahi	1,134	578	556
			Kitangari	1,129	568	561
			Luchingu	2,883	1,515	1,368
			Makote	689	329	360
			Makukwe	1,001	485	516
			Malatu	515	270	245
			Maputi	682	352	330
			Mchemo	1,034	536	498
			Mdimba Mpelepele	1,034	536	498
			Mcholi (I)	1,070	519	551
			Mcholi (Ii)	533	264	269
			Mkoma (Ii)	803	410	393
			Mkunya	572	269	303
			Mkwedu	543	258	285
			Mnekachi	1,125	516	609
			Mnyambe	1,363	713	650
			Mtopwa	684	303	381

Jedwali Na10:Makadirio ya Idadi ya Wapiga Kura Wapya kwa kata, 2010

Mkoa	Wilaya	Jimbo	Kata	Wapiga Kura Wapya		
				Jumla	Me	Ke
Mtwara	Newala	Newala	Namiyonga	533	249	284
			Nanguruwe	586	284	302
			Jumla	19,487	9,703	9,784
	Masasi	Nanyumbu	Chipuputa	1,007	498	509
			Likokona	1,645	814	831
			Lumesule	719	373	346
			Maratani	1,396	706	690
			Masuguru	405	208	197
			Mikangaula	1,473	756	717
			Mkonona	662	374	288
			Nandete	1,258	696	562
			Nangomba	2,505	1,285	1,220
			Nanyumbu	883	433	450
			Napacho	860	442	418
			Sengenya	1,171	568	603
			Jumla	13,984	7,153	6,831
	Masasi	Lulindi	Chiungutwa	7,485	3458	4027
			Chiwata	2,492	1178	1314
			Lipumburu	4,050	2075	1975
			Lulindi	5,057	2285	2772
			Marika	6,520	3093	3427
			Mbuyuni	4,569	2061	2508
			Mchauru	5,891	2859	3032
			Mkululu	4,101	1890	2211
			Mkundi	2,894	1362	1532
			Mnavira	9,463	4422	5041
			Mpindimbi	6,779	3189	3590
			Namalenga	7,218	3359	3859
			Nanjota	4,644	2137	2507
			Sindano	3,128	1529	1599
			Jumla	74,291	34,897	39,394

Jedwali Na10: Makadirio ya Idadi ya Wapiga Kura Wapya kwa kata, 2010

Mkoa	Wilaya	Jimbo	Kata	Wapiga Kura Wapya		
				Jumla	Me	Ke
Mtwara	Masasi	Masasi	Chigugu	9,990	4652	5338
			Lisekese	19,035	8964	10071
			Lukuledi	17,825	8715	9110
			Masasi	4,647	2,505	2,142
			Mwena	18,635	8999	9636
			Namajani	14,198	6869	7329
			Namatutwe	6,265	3071	3194
			Nanganga	11,029	5295	5734
			Jumla	101,624	49,070	52,554
	Tandahimba	Tandahimba	Chaume	5,665	2,528	3,137
			Chingungwe	5,005	2,137	2,868
			Kitama	10,960	4,847	6,113
			Luagala	7,542	3,357	4,185
			Lukokoda	3,255	1,360	1,895
			Lyenje	5,961	2,695	3,266
			Mahuta	9,597	4,239	5,358
			Maundo	5,936	2,680	3,256
			Mdimba/Mnyoma	1,501	696	805
			Michenjele	3,618	1,585	2,033
			Mihambwe	6,054	2,632	3,422
			Milongodi	2,642	1,198	1,444
			Mkonjowano	417	210	207
			Mkoreha	5,415	2,403	3,012
			Mkundi	5,368	2,360	3,008
			Mkwiti	2,955	1,333	1,622
			Mnyawa	8,484	3,622	4,862
			Namikupa	7,986	3,564	4,422
			Nahnyanga	1,372	627	745
			Naputa	4,088	1,805	2,283
			Ngunja	5,379	2,278	3,101
			Tandahimba	1,885	966	919
			Jumla	111,085	49,122	61,963

Jedwali Na10:Makadirio ya Idadi ya Wapiga Kura Wapya kwa kata, 2010

Mkoa	Wilaya	Jimbo	Kata	Wapiga Kura Wapya		
				Jumla	Me	Ke
Mtwara	Mtwara	Mjini	Chikongola	2,423	1,206	1,217
			Chuno	1,174	587	587
			Jangwani	578	293	285
			Kisungule	197	103	94
			Likombe	2,148	1,053	1,095
			Magengeni	251	148	103
			Majengo	468	219	249
			Mitengo	182	104	78
			Mtonya	262	142	120
			Reli	463	232	231
			Shangani	2,685	1,485	1,200
			Ufukoni	2,734	1,415	1,319
			Vigaeni	744	361	383
			Jumla	14,309	7,348	6,961
Ruvuma	Tunduru	Tunduru	Kidodoma	857	410	447
			Ligoma	1,070	543	527
			Lukumbule	889	466	423
			Mlingoti Magharibi	3,147	1,546	1,601
			Mlingoti Mashariki	2,346	1,186	1,160
			Matemanga	1,051	501	550
			Mchesi	891	401	490
			Mbesa	1,793	864	929
			Mindu	1,070	510	560
			Muhuwesi	1,660	782	878
			Namasakata	1,215	585	630
			Nandembo	815	397	418
			Marumba	1,748	835	913
			Ligunga	893	408	485
			Misechela	841	412	429
			Mchoteka	1,271	547	724
			Mtina	1,736	868	868
			Kalulu	649	285	364
			Namwinyu	996	469	527
			Nampungu	483	258	225
			Nalasi	1,425	632	793
			Ngapa	595	312	283
			Nakapanya	1,389	694	695
			Tuwemacho	922	453	469
			Jumla	29,752	14,365	15,387

Jedwali Na10:Makadirio ya Idadi ya Wapiga Kura Wapya kwa kata, 2010

Mkoa	Wilaya	Jimbo	Kata	Wapiga Kura Wapya		
				Jumla	Me	Ke
Ruvuma	Songea Vijijini	Peramiho	Gumbiro	1,535	778	757
			Ifinga	252	149	103
			Kilagano	948	452	496
			Lilambo	1,025	492	533
			Litisha	1,123	530	593
			Magagura	1,762	880	882
			Mahanje	1,660	859	801
			Maposeni	1,833	864	969
			Matimira	1,147	589	558
			Mpitimbi	1,293	634	659
			Muhukuru	1,454	689	765
			Ndongosi	560	295	265
			Tanga	1,254	672	582
			Wino	998	487	511
			Jumla	16,844	8,370	8,474
	Mbinga	Mbinga Magharibi	Chiwanda	620	274	346
			Kihagara	1,010	465	545
			Kilosa	686	314	372
			Kingerikiti	2,004	991	1,013
			Liparamba	1,027	551	476
			Lipingo	947	496	451
			Lituhi	871	367	504
			Liuli	1,455	705	750
			Mbaha	562	228	334
			Mbamba Bay	1,062	477	585
			Mtipwili	606	279	327
			Ngumbo	734	333	401
			Tingi	2,177	1,149	1,028
			Jumla	13,761	6,629	7,132

Jedwali Na10:Makadirio ya Idadi ya Wapiga Kura Wapya kwa kata, 2010

Mkoa	Wilaya	Jimbo	Kata	Wapiga Kura Wapya		
				Jumla	Me	Ke
Ruvuma	Mbinga	Mbinga Mashariki	Mbinga			
			Kigonsera	2,687	1,593	1,094
			Kihangi Mahuka	1,235	648	587
			Kilimani	1,120	579	541
			Kitura	690	348	342
			Langiro	1,856	955	901
			Linda	1,229	625	604
			Litebo	1,259	617	642
			Litumbandyosi	895	518	377
			Maguu	2,746	1,371	1,375
			Matiri	1,990	988	1,002
			Mbangamao	1,732	905	827
			Mbinga Mjini	3,487	1,797	1,690
			Mbuji	1,069	569	500
	Mbinga	Mbinga Mashariki	Mikalanga	1,725	799	926
			Mkumbi	1,188	629	559
			Mpapa	959	497	462
			Mpepai	1,512	795	717
			Myangayanga	1,844	923	921
			Namswea	468	251	217
			Ngima	1,030	506	524
			Nyoni	1,167	584	583
			Ruanda	712	417	295
			Ukata	921	473	448
			Utiri	1,688	836	852
			Jumla	35,209	18,223	16,986
	Songea Mjini	Songea Mjini	Matogoro	1,788	877	911
			Bombambili	3,416	1,688	1,728
			Mshangano	1,757	926	831
			Subira	862	439	423
			Mletele	1,158	563	595
			Mjini	1,421	644	777
			Lizaboni	2,712	1,282	1,430
			Msufini	798	393	405
			Ruhuwiko	804	417	387
			Majengo	1,256	574	682
			Ruvuma	2,336	1,184	1,152
			Mfaranyaki	1,599	728	871
			Matarawe	937	456	481
			Jumla	20,845	10,171	10,674

Jedwali Na10:Makadirio ya Idadi ya Wapiga Kura Wapya kwa kata, 2010

Mkoa	Wilaya	Jimbo	Kata	Wapiga Kura Wapya		
				Jumla	Me	Ke
Ruvuma	Namtumbo	Namtumbo	Mkongo	1,543	876	667
			Luchili	1,912	989	923
			Lusewa	2,181	1,098	1,083
			Magazini	961	433	528
			Msindo	1,921	988	933
			Kitanda	2,740	1,347	1,393
			Luegu	1,875	869	1,006
			Ligera	1,243	636	607
			Namabengo	1,179	642	537
			Namtumbo	2,957	1,517	1,440
			Rwinda	281	154	127
			Mgombari	2,702	1,367	1,335
			Jumla	21,495	10,917	10,578
Iringa	Iringa Vijijini	Ismani	Idodi	1,257	669	588
			Ilolo Mpya	478	248	230
			Itunundu	1,987	944	1,043
			Izazi	2,649	1,579	1,070
			Kihogorota	2,028	1,035	993
			M/Makali	980	463	517
			Mahuninga	418	223	195
			Mlowa	1,065	554	511
			Nduli	1,168	630	538
			Jumla	12,030	6,345	5,685
	Iringa Vijijini	Kalenga	Ifunda	2,089	1,372	717
			Kalenga	2,116	1,480	636
			Kiwere	1,118	576	542
			Lumuli	800	358	442
			Maboga	1,335	719	616
			Magulilwa	2,725	1,494	1,231
			Mgama	2,311	1,313	998
			Mseke	1,493	783	710
			Nzihi	1,649	786	863
			Ulanda	890	442	448
			Wasa	896	478	418
			Jumla	17,422	9,801	7,621

Jedwali Na10:Makadirio ya Idadi ya Wapiga Kura Wapya kwa kata, 2010

Mkoa	Wilaya	Jimbo	Kata	Wapiga Kura Wapya		
				Jumla	Me	Ke
Iringa	Mufindi	Kaskazini	Ifwagi	1,924	944	980
			Igombavanu	602	326	276
			Ihalimba	1,014	440	574
			Ihanu	969	493	476
			Ikweha	853	429	424
			Isalavanu	570	241	329
			Kibengu	1,783	847	936
			Mafinga	6,597	3,660	2,937
			Mapanda	1,179	522	657
			Mdabulo	1,019	546	473
			Mpangatazara	127	83	44
			Rungemba	495	247	248
			Sadani	865	492	373
			Jumla	17,997	9,270	8,727
	Mufindi	Kusini	Bumilayinga	596	307	289
			Idunda	604	273	331
			Igowole	1,535	734	801
			Ihowanza	1,144	552	592
			Itandula	1,126	559	567
			Kasanga	904	432	472
			Kiyowela	746	378	368
			Luhunga	1,174	599	575
			Makungu	1,332	696	636
			Malangali	1,101	716	385
			Mbalamaziwa	765	391	374
			Mninga	1,891	855	1,036
			Mtambula	978	429	549
			Mtwango	2,659	1,266	1,393
			Nyololo	1,162	531	631
			Jumla	17,717	8,718	8,999
	Makete	Makete	Bulongwa	623	277	346
			Ikuwo	819	362	457
			Iniho	529	259	270
			Ipelele	612	285	327
			Ipepo	535	212	323
			Iwawa	1,554	699	855
			Kigulu	129	52	77
			Kipagalo	435	158	277
			Kitulo	823	387	436
			Lupalilo	971	442	529

Jedwali Na10:Makadirio ya Idadi ya Wapiga Kura Wapya kwa kata, 2010

Mkoa	Wilaya	Jimbo	Kata	Wapiga Kura Wapya		
				Jumla	Me	Ke
Iringa	Makete	Makete	Lupila	598	303	295
			Mango'to	437	189	248
			Matamba	1,332	598	734
			Mbalatse	368	168	200
			Mfumbi	678	320	358
			Mlondwe	1,184	599	585
			Ukwama	466	192	274
			Jumla	12,093	5,502	6,591
	Njombe	Njombe Kaskazini	Idamba	846	419	427
			Igongolo	2,275	1,108	1,167
			Ikondo	1,072	558	514
			Ikuna	1,715	800	915
			Kidegembye	852	431	421
			Lupembe	1,987	973	1,014
			Mahongole	1,583	797	786
			Makambako	9,706	4,308	5,398
			Mtwango	2,685	1,291	1,394
			Jumla	22,721	10,685	12,036
	Njombe	Njombe Kusini	Iwungilo	882	482	400
			Kifanya	1,678	911	767
			Luponde	1,869	916	953
			Matola	2,073	926	1,147
			Njombe Mjini	8,684	4,207	4,477
			Uwemba	2,454	1,402	1,052
			Yakobi	684	328	356
			Jumla	18,324	9,172	9,152
	Njombe	Njombe Magharibi	Igosi	2,957	1,393	1,564
			Ilembula	2,187	1,064	1,123
			Imalinyi	2,930	1,372	1,558
			Luduga	1,480	773	707
			Mdandu	3,453	1,694	1,759
			Saja	1,143	511	632
			Usuka	2,003	978	1,025
			Wangama	425	181	244
			Wanging'ombe	2,203	1,105	1,098
			Jumla	18,781	9,071	9,710

Jedwali Na10:Makadirio ya Idadi ya Wapiga Kura Wapya kwa kata, 2010

Mkoa	Wilaya	Jimbo	Kata	Wapiga Kura Wapya		
				Jumla	Me	Ke
Iringa	Ludewa	Ludewa	Ibumi	146	69	77
			Iwela	129	50	79
			Kilondo	169	69	100
			Luana	415	208	207
			Ludende	701	321	380
			Ludewa	1,476	787	689
			Lugarawa	1,479	682	797
			Luilo	409	170	239
			Lumbila	114	54	60
			Lupanga	741	372	369
			Lupingu	453	206	247
			Madilu	983	463	520
			Madope	624	301	323
			Makonde	567	243	324
			Manda	1,009	477	532
			Masasi	264	117	147
			Mavanga	868	467	401
			Mawengi	1,001	489	512
			Milo	831	376	455
			Mlangali	1,802	839	963
			Mundindi	835	412	423
			Nkomang'ombe	340	167	173
			Jumla	15,356	7,339	8,017
	Iringa Mjini	Iringa Mjini	Gangilonga	1,770	805	965
			Ilala	855	366	489
			Kihesa	2,544	1,158	1,386
			Kitanzini	821	413	408
			Kitwiru	1,332	572	760
			Kwakilosa	1,507	677	830
			Makorongoni	1,749	832	917
			Mivinjeni	1,265	578	687
			Mkwawa	3,631	1,899	1,732
			Mlandege	987	420	567
			Mshindo	475	222	253
			Mtwivila	2,652	1,301	1,351
			Mwangata	2,382	1,166	1,216
			Ruaha	2,169	1,062	1,107
			Jumla	24,139	11,471	12,668

Jedwali Na10:Makadirio ya Idadi ya Wapiga Kura Wapya kwa kata, 2010

Mkoa	Wilaya	Jimbo	Kata	Wapiga Kura Wapya		
				Jumla	Me	Ke
	Kilolo	Kilolo	Boma la Ng'ombe	2,256	1,163	1,093
			Dabaga	1,126	592	534
			Idete	1,500	732	768
			Ilula	4,055	2,166	1,889
			Image	1,394	755	639
			Irole	2,516	1,310	1,206
			Mahenge	2,615	1,337	1,278
			Mtitu	2,165	1,156	1,009
			Udekwa	687	336	351
			Uhambingeto	1,354	737	617
			Ukumbi	3,582	2,158	1,424
			Ukwega	1,084	563	521
			Jumla	24,334	13,005	11,329

Jedwali Na10:Makadirio ya Idadi ya Wapiga Kura Wapya kwa kata, 2010

Mkoa	Wilaya	Jimbo	Kata	Wapiga Kura Wapya		
				Jumla	Me	Ke
Mbeya	Chunya	Lupa	Chalangwa	1,053	508	545
			Chokaa	1,426	703	723
			Ifumbo	605	288	317
			Itewe	732	368	364
			Kambikatoto	194	101	93
			Lualaje	376	205	171
			Lupatingatinga	1,414	803	611
			Mafyeko	413	234	179
			Makongolosi	2,576	1,235	1,341
			Mamba	1,214	641	573
			Matwiga	655	369	286
			Mbugani	730	399	331
			Mtanila	702	347	355
			Jumla	12,090	6,201	5,889
	Chunya	Songwe	Galula	1,622	785	837
			Gua	705	414	291
			Kanga	1,843	933	910
			Kapalala	785	405	380
			Mbangala	440	242	198
			Mbuyuni	1,806	903	903
			Mkwajuni	2,503	1,188	1,315
			Namkukwe	1,071	540	531
			Ngwala	314	169	145
			Totowe	1,022	508	514
			Jumla	12,111	6,087	6,024
	Mbeya Vijijini	Mbeya Vijijini	Bonde La Songwe	1,792	859	933
			Igale	2,033	939	1,094
			Ihango	1,278	570	708
			Ijombe	981	478	503
			Ikukwa	593	307	286
			Ilembo	2,832	1,398	1,434
			Ilungu	1,339	639	700
			Inyala	1,223	605	618
			Isuto	2,531	1,201	1,330
			Iwiji	1,501	684	817

Jedwali Na10: Makadirio ya Idadi ya Wapiga Kura Wapya kwa kata, 2010

Mkoa	Wilaya	Jimbo	Kata	Wapiga Kura Wapya		
				Jumla	Me	Ke
Mbeya	Mbeya Vijijini	Mbeya Vijijini	Iwindi	1,805	885	920
			Iyunga Mapinduzi	686	345	341
			Mshewe	1,142	559	583
			Santilya	1,952	912	1,040
			Tembela	1,357	619	738
			Ulenje	1,200	545	655
			Utengule Usongwe	5,977	3,062	2,915
			Jumla	30,222	14,607	15,615
	Kyela	Kyela	Bujonde	861	460	401
			Busale	1,578	781	797
			Ikama	1,079	554	525
			Ikolo	1,455	763	692
			Ipande	1,189	570	619
			Ipinda	2,092	983	1,109
			Kajunjumele	863	448	415
			Katumbasongwe	1,645	844	801
			Kyela	4,500	2,203	2,297
			Lusungu	686	344	342
			Makwale	1,848	892	956
			Matema	1,345	605	740
			Mwaya	1,183	614	569
			Ngana	924	487	437
			Ngonga	851	449	402
			Jumla	22,099	10,997	11,102
	Rungwe	Rungwe Magharibi	Bagamoyo	1,182	570	612
			Bujela	699	361	338
			Bulyaga	1,091	565	526
			Ikuti	1,207	566	641
			Ilima	825	411	414
			Isongole	1,293	653	640
			Katumba	1,344	659	685
			Kinyala	2,430	1,227	1,203
			Kisiba	616	297	319
			Kisondela	1,925	943	982
			Kiwira	2,463	1,290	1,173
			Kyimo	1,396	743	653

Jedwali Na10:Makadirio ya Idadi ya Wapiga Kura Wapya kwa kata, 2010

Mkoa	Wilaya	Jimbo	Kata	Wapiga Kura Wapya		
				Jumla	Me	Ke
Mbeya	Rungwe	Rungwe Magharibi	Lufingo	1,869	936	933
			Malindo	1,408	772	636
			Masoko	896	476	420
			Masukulu	1,005	524	481
			Mpuguso	1,434	696	738
			Nkunga	1,541	768	773
			Suma	1,192	599	593
			Jumla	25,816	13,056	12,760
		Rungwe Mashariki	Isange	894	454	440
			Itete	901	443	458
			Kabula	1,109	547	562
			Kambasegela	1,124	555	569
			Kandete	1,114	589	525
			Kisegese	437	202	235
			Lufilyo	498	269	229
			Lupata	769	409	360
			Luteba	963	539	424
			Lwangwa	607	295	312
			Mpombo	880	479	401
			Jumla	9,296	4,781	4,515
	Ileje	Ileje	Bupigu	709	345	364
			Chitete	805	363	442
			Ibaba	854	414	440
			Ikinga	693	321	372
			Isongole	818	412	406
			Itale	864	455	409
			Itumba	1,521	799	722
			Kafule	716	327	389
			Lubanda	923	451	472
			Luswisi	477	246	231
			Malangali	1,040	460	580
			Mbebe	722	323	399
			Ndola	805	414	391
			Ngulilo	466	244	222
			Ngulugulu	538	294	244
			Sange	396	194	202
			Jumla	12,347	6,062	6,285

Jedwali Na10:Makadirio ya Idadi ya Wapiga Kura Wapya kwa kata, 2010

Mkoa	Wilaya	Jimbo	Kata	Wapiga Kura Wapya		
				Jumla	Me	Ke
Mbeya	Mbozi	Magharibi	Mbozi			
			Chilulumo	1,526	709	817
			Chitete	1,712	767	945
			Chiwezi	1,542	712	830
			Halungu	2,728	1,385	1,343
			Igamba	3,810	2,047	1,763
			Ihanda	2,901	1,362	1,539
			Isandula	1,559	733	826
			Isansa	4,297	2,012	2,285
			Itaka	4,125	2,042	2,083
			Ivuna	2,655	1,162	1,493
			Iyula	2,876	1,430	1,446
			Kamsamba	1,790	886	904
			Kapele	1,027	493	534
			Jumla	32,548	15,740	16,808
	Mbozi	Mashariki	Mbozi			
			Mlangali	1,915	1,020	895
			Mlowo	2,157	988	1,169
			Msangano	1,509	718	791
			Msia	3,002	1,535	1,467
			Myovizi	1,517	769	748
			Myunga	1,883	815	1,068
			Nambinzo	2,294	1,120	1,174
			Ndalambo	1,054	499	555
			Nkangamo	1,014	495	519
			Nyimbili	2,623	1,302	1,321
			Ruanda	1,714	872	842
			Tunduma	5,193	2,410	2,783
			Vwawa	4,819	2,360	2,459
			Jumla	30,694	14,903	15,791
	Mbarali	Mbarali	Mbarali			
			Chimala	2,656	1,369	1,287
			Igurusi	2,674	1,317	1,357
			Madibira	3,473	1,820	1,653
			Mahongole	1,637	851	786
			Mapogoro	1,955	1,022	933
			Mawindi	3,065	1,517	1,548
			Msangaji	759	373	386
			Ruiwa	1,208	627	581
			Rujewa	3,523	1,869	1,654
			Ubaruku	4,199	2,236	1,963
			Utengule/Usangu	2,937	1,301	1,636
			Jumla	28,086	14,302	13,784

Jedwali Na10: Makadirio ya Idadi ya Wapiga Kura Wapya kwa kata, 2010

Mkoa	Wilaya	Jimbo	Kata	Wapiga Kura Wapya		
				Jumla	Me	Ke
Mbeya	Mbeya Mjini	Mbeya Mjini	Forest	1,473	785	688
			Ghana	628	269	359
			Iduda	507	266	241
			Iganjo	725	353	372
			Iganzo	1,114	590	524
			Igawilo	1,667	733	934
			Ilemi	2,514	1,173	1,341
			Ilomba	3,379	1,528	1,851
			Isanga	1,479	794	685
			Isyesye	430	197	233
			Itagano	168	75	93
			Itende	325	174	151
			Itezi	1,141	519	622
			Itiji	621	312	309
			Iwambi	1,716	1,055	661
			Iyela	3,625	1,757	1,868
			Iyunga	1,491	839	652
			Iziwa	380	175	205
			Kalobe	1,419	727	692
			Maanga	1,339	638	701
			Mabatini	1,065	509	556
			Maendeleo	518	232	286
			Majengo	573	289	284
			Mbalizi Road	1,660	964	696
			Mwakibete	2,101	983	1,118
			Mwansanga	60	40	20
			Mwansekwa	163	81	82
			Nonde	315	148	167
			Nsalaga	1,262	576	686
			Nsoho	211	117	94
			Nzovwe	2,292	1,197	1,095
			Ruanda	3,557	1,608	1,949
			Sinde	1,029	571	458
			Sisimba	812	422	390
			Tembela	114	42	72
			Uyole	867	392	475
			Jumla	42,740	21,130	21,610

Jedwali Na10:Makadirio ya Idadi ya Wapiga Kura Wapya kwa kata, 2010

Mkoa	Wilaya	Jimbo	Kata	Wapiga Kura Wapya		
				Jumla	Me	Ke
Singida	Iramba	Iramba Magharibi	Kaselya	2,092	1,066	1,026
			Kidaru	1,435	704	731
			Kinampanda	1,447	773	674
			Kiomboi	2,734	1,399	1,335
			Kisiriri	1,122	601	521
			Kyengege	779	415	364
			Mbelekese	1,355	682	673
			Mtekente	2,382	1,143	1,239
			Mtoa	2,273	1,094	1,179
			Ndago	1,692	891	801
			Ntwike	1,681	857	824
			Shelui	3,274	1,603	1,671
			Tulya	747	390	357
			Ulemo	1,803	968	835
			Urughu	1,691	767	924
			Jumla	26,507	13,353	13,154
	Iramba	Iramba Mashariki	Gumanga	1,208	636	572
			Ibaga	1,202	617	585
			Iguguno	2,724	1,363	1,361
			Ilunda	2,228	1,163	1,065
			Kinyangiri	2,354	1,190	1,164
			Mpambala	1,458	678	780
			Msingi	715	368	347
			Mwanga	2,705	1,335	1,370
			Mwangeza	1,561	809	752
			Nduguti	1,830	895	935
			Nkinto	1,526	771	755
			Jumla	19,511	9,825	9,686

Jedwali Na10:Makadirio ya Idadi ya Wapiga Kura Wapya kwa kata, 2010

Mkoa	Wilaya	Jimbo	Kata	Wapiga Kura Wapya		
				Jumla	Me	Ke
Singida	Singida Vijijini	Singida Kaskazini	Ikhanoda	2,385	1,280	1,105
			Ilongero	1,974	1,054	920
			Kinyeto	2,127	1,104	1,023
			Maghojoa	2,160	1,042	1,118
			Makuro	2,010	1,100	910
			Merya	1,777	883	894
			Mgori	1,254	691	563
			Msisi	779	415	364
			Mtinko	3,194	1,704	1,490
			Mudida	1,477	758	719
			Ngimu	1,627	861	766
			Ughandi	1,707	930	777
			Jumla	22,471	11,822	10,649
	Singida Vijijini	Singida Kusini	Dung'unyi	1,187	689	498
			Ihanja	1,388	729	659
			Ikungi	2,235	1,243	992
			Irisya	614	308	306
			Issuna	1,303	705	598
			Mang'onyi	1,224	658	566
			Mgungira	1,211	523	688
			Minyughe	1,496	752	744
			Misughaa	947	494	453
			Muhintiri	2,448	1,188	1,260
			Mungaa	2,143	1,154	989
			Mwaru	2,468	1,172	1,296
			Ntuntu	1,504	756	748
			Puma	1,878	1,036	842
			Sepuka	3,140	1,618	1,522
			Siuyu	908	488	420
			Jumla	26,094	13,513	12,581
	Manyoni	Manyoni Magharibi	Aghondi	542	299	243
			Idodyandole	941	464	477
			Ipande	918	485	433
			Itigi	2,745	1,409	1,336
			Mgandu	3,585	1,804	1,781
			Rungwa	535	272	263
			Sanjaranda	861	528	333
			Jumla	10,127	5,261	4,866

Jedwali Na10:Makadirio ya Idadi ya Wapiga Kura Wapya kwa kata, 2010

Mkoa	Wilaya	Jimbo	Kata	Wapiga Kura Wapya		
				Jumla	Me	Ke
Singida	Manyoni	Manyoni Mashariki	Chikola	1,071	545	526
			Chikuyu	1,398	736	662
			Heka Azimio	1,893	917	976
			Isseke	1,206	593	613
			Kintinku	1,057	498	559
			Majiri	1,334	638	696
			Makanda	950	450	500
			Makuru	1,583	850	733
			Manyoni Mjini	3,753	1,806	1,947
			Mvumi	1,041	538	503
			Nkonko	1,204	541	663
			Sanza	1,258	605	653
			Sasajila	882	451	431
			Solya	928	497	431
			Jumla	19,558	9,665	9,893
	Singida Mjini	Singida Mjini	Ipembe	592	285	307
			Kindai	1,820	947	873
			Majengo	3,966	1,999	1,967
			Mandewa	2,483	1,298	1,185
			Mitunduruni	2,072	1,009	1,063
			Mtamaa	970	493	477
			Mtipa	997	536	461
			Mughanga	2,590	1,266	1,324
			Mungumaji	592	342	250
			Mwankoko	1,238	607	631
			Unyambwa	1,000	504	496
			Unyamikumbi	1,472	782	690
			Utemini	1,711	920	791
			Jumla	21,503	10,988	10,515

Jedwali Na10:Makadirio ya Idadi ya Wapiga Kura Wapya kwa kata, 2010

Mkoa	Wilaya	Jimbo	Kata	Wapiga Kura Wapya		
				Jumla	Me	Ke
Tabora	Nzega	Bukene	Bukene	764	376	388
			Igusule	1,599	835	764
			Ikindwa	1,021	494	527
			Isagenhe	929	458	471
			Itobo	964	529	435
			Kahama			
			Yanhalanga	1,191	572	619
			Karitu	791	398	393
			Kasela	958	501	457
			Mambali	2,839	1,430	1,409
			Mogwa	1,244	610	634
			Mwamala	1,755	926	829
			Mwangoye	1,338	716	622
			Semembela	1,478	706	772
			Shigamba	547	274	273
			Sigili	1,081	555	526
			Uduka	503	275	228
			Jumla	19,002	9,655	9,347
	Nzega	Nzega	Budushi	498	229	269
			Ijanija	926	479	447
			Isanzu	1,254	653	601
			Itilo	1,316	695	621
			Lusu	2,096	1,033	1,063
			Magengati	1,183	611	572
			Mbogwe	653	323	330
			Miguwa	1,484	750	734
			Milambo Itobo	1,001	491	510
			Mizibaziba	1,092	536	556
			Muhugi	1,313	678	635
			Mwakashanhala	2,823	1,390	1,433
			Nata	1,539	796	743
			Ndala	1,386	707	679
			Nkiniziwa	1,743	879	864
			Nzega Mjini	3,577	1,764	1,813
			Nzegandogo	814	405	409
			Puge	1,324	686	638
			Tongi	1,522	770	752
			Utwigu	2,164	1,087	1,077
			Wela	673	334	339
			Jumla	30,381	15,296	15,085

Jedwali Na10: Makadirio ya Idadi ya Wapiga Kura Wapya kwa kata, 2010

Mkoa	Wilaya	Jimbo	Kata	Wapiga Kura Wapya		
				Jumla	Me	Ke
Tabora	Igunga	Igunga	Bukoko	1,961	965	996
			Chabutwa	503	249	254
			Choma	1,559	785	774
			Igoweko	2,325	1,136	1,189
			Igunga	4,022	2,094	1,928
			Igurubi	1,059	562	497
			Isakamaliwa	841	395	446
			Itumba	1,732	808	924
			Itunduru	1,104	537	567
			Kining'nila	1,027	522	505
			Kinungu	1,200	630	570
			Mbutu	1,795	921	874
			Mwamashiga	839	437	402
			Mwamashimba	1,396	684	712
			Mwashiku	1,461	733	728
			Mwisi	976	494	482
			Nanga	1,706	908	798
			Ndembezi	1,369	769	600
			Ngulu	799	423	376
			Nguvumoja	1,201	577	624
			Nkinga	1,993	990	1,003
			Ntobo	967	473	494
			Nyandekwa	1,117	664	453
			Simbo	1,680	934	746
			Sungwizi	1,484	748	736
			Ziba	1,640	848	792
			Jumla	37,756	19,286	18,470
	Uyui	Igalula	Goweko	2,246	1,040	1,206
			Igalula	2,900	1,442	1,458
			Kizengi	1,582	797	785
			Loya	1,946	934	1,012
			Lutende	3,309	1,572	1,737
			Jumla	11,983	5,785	6,198

Jedwali Na10:Makadirio ya Idadi ya Wapiga Kura Wapya kwa kata, 2010

Mkoa	Wilaya	Jimbo	Kata	Wapiga Kura Wapya		
				Jumla	Me	Ke
Tabora	Uyui	Kaskazini	Tabora			
			Bukumbi	2,671	1,331	1,340
			Ibiri	1,379	751	628
			Ikongolo	1,363	710	653
			Ilolangulu	1,308	648	660
			Isikizya	2,837	1,525	1,312
			Mabama	1,544	797	747
			Magiri	2,277	1,168	1,109
			Ndono	790	397	393
			Shitage	1,035	513	522
			Ufuluma	1,743	828	915
			Upuge	659	323	336
			Usagari	821	387	434
			Jumla	18,427	9,378	9,049
	Urambo	Magharibi	Urambo			
			Ichemba	899	477	422
			Igagala	1,545	724	821
			Kaliua	1,314	649	665
			Kashishi	5,383	2,648	2,735
			Kazaroho	2,617	1,351	1,266
			Mwongozo	1,013	577	436
			Ugunga	773	370	403
			Ukumbisiganga	1,963	942	1,021
			Ushokola	1,177	535	642
			Usinge	1,502	729	773
			Uyowa	2,235	1,148	1,087
			Jumla	20,421	10,150	10,271
	Urambo	Mashariki	Urambo			
			Imalamakoye	1,142	580	562
			Itundu	1,148	518	630
			Kapilula	416	196	220
			Kiloleni	760	380	380
			Muungano	1,211	618	593
			Songambele	2,196	1,129	1,067
			Ukondamoyo	937	446	491
			Urambo	2,810	1,426	1,384
			Usisya	1,102	514	588
			Ussoke	727	357	370
			Uyumbu	1,604	811	793
			Vumilia	909	454	455
			Jumla	14,962	7,429	7,533

Jedwali Na10:Makadirio ya Idadi ya Wapiga Kura Wapya kwa kata, 2010

Mkoa	Wilaya	Jimbo	Kata	Wapiga Kura Wapya		
				Jumla	Me	Ke
Tabora	Sikonge	Sikonge	Chabutwa	633	310	323
			Igigwa	2,100	1,075	1,025
			Ipole	1,307	657	650
			Kiloleli	874	459	415
			Kiloli	412	226	186
			Kipanga	1,518	787	731
			Kipili	1,393	667	726
			Kitunda	984	532	452
			Pangale	1,318	655	663
			Sikonge	3,113	1,589	1,524
			Tutuo	2,105	1,081	1,024
			Jumla	15,757	8,038	7,719
	Tabora Mjini	Tabora Mjini	Chemchem	2,938	1,623	1,315
			Cheyo	2,154	1,182	972
			Gongoni	2,329	1,213	1,116
			Ipuli	2,723	1,453	1,270
			Isevyia	2,334	1,170	1,164
			Itetemia	1,349	749	600
			Itonjanda	1,015	537	478
			Kakola	1,443	854	589
			Kalunde	875	506	369
			Kanyenye	2,277	1,182	1,095
			Kiloleni	3,009	1,545	1,464
			Kitete	2,035	1,124	911
			Malolo	284	145	139
			Mbugani	3,005	1,513	1,492
			Misha	1,771	996	775
			Mtendeni	528	277	251
			Ndevelwa	1,570	839	731
			Ng'ambo	3,842	1,965	1,877
			Tambukareli	2,025	1,092	933
			Tumbi	919	447	472
			Uyui	1,078	586	492
			Jumla	39,503	20,998	18,505

Jedwali Na10:Makadirio ya Idadi ya Wapiga Kura Wapya kwa kata, 2010

Mkoa	Wilaya	Jimbo	Kata	Wapiga Kura Wapya		
				Jumla	Me	Ke
Rukwa	Sumbawanga Mjini	Sumbawanga Mjini	Kasense	1,230	609	621
			Matanga	979	505	474
			Ntendo	1,319	695	624
			Milanzi	1,343	678	665
			Sumbawanga	1,450	724	726
			Izia	2,233	1,167	1,066
			Katandala	3,676	1,830	1,846
			Kizwite	2,763	1,356	1,407
			Malangali	540	312	228
			Mazwi	1,312	615	697
			Mollo	1,580	791	789
			Pito	1,642	873	769
			Senga	1,054	540	514
			Jumla	21,121	10,695	10,426
	Nkasi	Nkasi	Mkwamba	818	423	395
			Ninde	1,238	640	598
			Wampembe	1,331	659	672
			Isale	1,498	729	769
			Kate	2,036	1,034	1,002
			Kipande	1,652	838	814
			Kirando	3,866	1,913	1,953
			Mtenga	2,128	1,059	1,069
			Namanyere	3,065	1,498	1,567
			Sintali	814	407	407
			Chala	2,519	1,283	1,236
			Kabwe	3,779	1,825	1,954
			Kala	1,149	548	601
			Jumla	25,893	12,856	13,037
	Mpanda	Mpanda Kati	Ilembo	263	129	134
			Kashaulili	3,845	1,822	2,023
			Kawajense	775	359	416
			Misunkumilo	210	112	98
			Nsemulwa	913	440	473
			Shanwe	389	191	198
			Jumla	6,395	3,053	3,342

Jedwali Na10: Makadirio ya Idadi ya Wapiga Kura Wapya kwa kata, 2010

Mkoa	Wilaya	Jimbo	Kata	Wapiga Kura Wapya		
				Jumla	Me	Ke
Rukwa	Mpanda	Mpanda Magharibi	Ikola	1,782	926	856
			Kabungu	2,292	1,244	1,048
			Karema	1,363	735	628
			Katuma	766	379	387
			Katumba	11,586	5,186	6,400
			Mishamo	6,833	3,410	3,423
			Mpanda Ndogo	1,351	671	680
			Mwese	660	359	301
			Jumla	26,633	12,910	13,723
		Mpanda Mashariki	Ilala	432	215	217
			Ilunde	325	185	140
			Inyonga	1,384	719	665
			Kasokola	502	272	230
			Kibaoni	956	455	501
			Machimboni	1,285	689	596
			Magamba	326	171	155
			Mamba	3,581	1,869	1,712
			Mbede	2,807	1,423	1,384
			Mtapenda	783	391	392
			Nsimbo	1,105	564	541
			Sitalike	844	408	436
			Ugalla	266	137	129
			Urwira	411	203	208
			Usevya	2,005	976	1,029
			Utende	539	259	280
			Jumla	17,551	8,936	8,615
	Nkasi	Nkasi	Mkwamba	818	423	395
			Ninde	1,238	640	598
			Wampembe	1,331	659	672
			Isale	1,498	729	769
			Kate	2,036	1,034	1,002
			Kipande	1,652	838	814
			Kirando	3,866	1,913	1,953
			Mtenga	2,128	1,059	1,069
			Namanyere	3,065	1,498	1,567
			Sintali	814	407	407
			Chala	2,519	1,283	1,236
			Kabwe	3,779	1,825	1,954
			Kala	1,149	548	601
			Jumla	25,893	12,856	13,037

Jedwali Na10:Makadirio ya Idadi ya Wapiga Kura Wapya kwa kata, 2010

Mkoa	Wilaya	Jimbo	Kata	Wapiga Kura Wapya		
				Jumla	Me	Ke
Rukwa	Sumbawanga Vijijini	Kwela	Kaengesa	3,083	1,601	1,482
			Kalambazite	2,149	1,044	1,105
			Kaoze	2,126	1,000	1,126
			Kipeta	2,017	1,026	991
			Laela	2,320	1,157	1,163
			Lusaka	1,342	652	690
			Miangalua	1,428	678	750
			Milepa	3,604	1,783	1,821
			Mpui	1,386	680	706
			Mtowisa	2,203	1,150	1,053
			Muze	3,432	1,775	1,657
			Sandulula	2,718	1,409	1,309
			Jumla	27,808	13,955	13,853
	Sumbawanga Vijijini	Kalambo	Kasanga	3,371	1,549	1,822
			Katazi	1,494	740	754
			Legezamwendo	797	339	458
			Mambwekenya	1,186	532	654
			Mambwenkoswe	762	344	418
			Matai	2,931	1,530	1,401
			Mkowe	1,076	565	511
			Msanzi	1,510	772	738
			Mwazye	1,702	931	771
			Mwimbi	2,957	1,478	1,479
			Sopa	2,246	1,114	1,132
			Jumla	20,032	9,894	10,138
Kigoma	Kibondo	Buyungu	Kakonko	1,653	802	851
			Muhange	1,248	578	670
			Kasuga	851	385	466
			Rugenge	622	315	307
			Kasanda	9,080	4,597	4,483
			Nyabibuye	490	241	249
			Nyamtukuza	618	298	320
			Gwanumpu	1,616	760	856
			Mugunzu	717	302	415
Jumla	16,895	8,278	8,617			

Jedwali Na10:Makadirio ya Idadi ya Wapiga Kura Wapya kwa kata, 2010

Mkoa	Wilaya	Jimbo	Kata	Wapiga Kura Wapya		
				Jumla	Me	Ke
Kigoma	Kibondo	Muhambwe	Bunyambo	717	321	396
			Itaba	1,030	470	560
			Rugongwe	2,207	1,059	1,148
			Mabamba	1,059	470	589
			Kibondo Mjini	2,508	1,298	1,210
			Kumsenga	1,341	625	716
			Kizazi	1,060	511	549
			Kitahana	1,277	567	710
			Misezero	1,006	504	502
			Busagara	1,728	815	913
			Murungu	4,555	2,413	2,142
			Jumla	18,488	9,053	9,435
	Kasulu	Kasulu Magharibi	Buhigwe	1,461	560	901
			Kajana	941	438	503
			Munanila	3,211	1,416	1,795
			Nyamugali	1,159	456	703
			Muhinda	1,851	784	1,067
			Muyama	1,221	609	612
			Rusaba	1,343	569	774
			Janda	1,707	810	897
			Kilelema	1,658	762	896
			Muhunga	1,826	741	1,085
			Munyegera	1,941	909	1,032
			Jumla	18,319	8,054	10,265
	Kasulu	Kasulu Mashariki	Rusesa	1,158	512	646
			Kasulu Mjini	4,200	2,302	1,898
			Kagera Nkanda	617	325	292
			Kitanga	1,391	719	672
			Murufiti	1,409	680	729
			Nyamidaho	1,575	789	786
			Kwaga	1,212	526	686
			Ruhita	1,906	949	957
			Buhoro	1,087	498	589
			Heru Ushingo	6,230	3,487	2,743
			Kigondo	875	408	467
			Kitagata	1,261	630	631
			Munzeze	1,208	527	681
			Musambara	1,676	797	879
			Muzye	2,475	1,021	1,454
			Nyakitonto	6,200	3,282	2,918

Jedwali Na10:Makadirio ya Idadi ya Wapiga Kura Wapya kwa kata, 2010

Mkoa	Wilaya	Jimbo	Kata	Wapiga Kura Wapya		
				Jumla	Me	Ke
Kigoma	Kasulu	Mashariki	Kasulu			
			Nyamunyusi	1,566	745	821
			Rungwe Mpya	1,614	768	846
			Titye	957	449	508
			Jumla	38,617	19,414	19,203
	Kigoma Vijijini	Kigoma Kaskazini	Kagunga	1,318	609	709
			Mwandiga	1,590	841	749
			Mungonya	921	508	413
			Mwamgongo	1,405	678	727
			Kalinzi	1,494	726	768
			Mkigo	954	494	460
			Kagongo	1,728	829	899
			Bitale	2,682	1,183	1,499
			Mahembe	1,492	676	816
			Matendo	1,344	642	702
			Jumla	14,928	7,186	7,742
	Kigoma Vijijini	Kigoma Kusini	Kalya	1,315	666	649
			Mtegowanoti	909	444	465
			Kandaga	3,075	1,456	1,619
			Sigunga	1,348	703	645
			Mganza	1,166	559	607
			Igalula	1,459	716	743
			Nguruka	2,955	1,449	1,506
			Uvinza	11,335	6,046	5,289
			Simbo	2,017	1,009	1,008
			Ilagala	2,140	1,024	1,116
			Sunuka	2,120	1,053	1,067
			Buhingu	1,092	537	555
			Jumla	30,931	15,662	15,269

Jedwali Na10:Makadirio ya Idadi ya Wapiga Kura Wapya kwa kata, 2010

Mkoa	Wilaya	Jimbo	Kata	Wapiga Kura Wapya		
				Jumla	Me	Ke
Kigoma	Kigoma Mjini	Kigoma Mjini	Gungu	6,847	3,416	3,431
			Kagera	1,178	613	565
			Mwanga			
			Kaskazini	8,745	4,677	4,068
			Mwanga Kusini	2,464	1,336	1,128
			Kigoma Bangwe	3,222	1,714	1,508
			Rusimbi	4,217	2,268	1,949
			Buhanda Businde	995	535	460
			Majengo	806	403	403
			Rubuga	441	242	199
			Machinjioni	468	243	225
			Kitongoni	2,221	1,165	1,056
			Kasimbu	620	295	325
			Kasingirima	575	324	251
			Jumla	32,799	17,231	15,568
Shinyanga	Bariadi	Bariadi Magharibi	Sapiwi	4,163	2,097	2,066
			Mwaubingi	2,772	1,313	1,459
			Mhango	2,517	1,214	1,303
			Dutwa	3,267	1,594	1,673
			Bariadi	4,373	2,219	2,154
			Somanda	3,902	1,898	2,004
			Sakwe	2,756	1,217	1,539
			Kasoli	2,570	1,307	1,263
			Gambosi	1,503	778	725
			Bunamhala	2,900	1,343	1,557
			Nyakabindi	1,955	995	960
			Ikungulyabashashi	2,098	1,024	1,074
			Nkololo	4,429	2,060	2,369
			Mwadobana	2,513	1,177	1,336
			Jumla	41,718	20,236	21,482

Jedwali Na10: Makadirio ya Idadi ya Wapiga Kura Wapya kwa kata, 2010

Mkoa	Wilaya	Jimbo	Kata	Wapiga Kura Wapya		
				Jumla	Me	Ke
Shinyanga	Bariadi	Mashariki	Bariadi			
			Chinamili	2,896	1,278	1,618
			Mbita	2,449	1,177	1,272
			Nkoma	3,682	1,711	1,971
			Mwamapalala	3,062	1,491	1,571
			Luguru	3,303	1,591	1,712
			Zagayu	1,415	686	729
			Kinang'weli	1,388	672	716
			Bumera	2,612	1,195	1,417
			Mwaswale	2,028	841	1,187
			Sagata	2,560	1,114	1,446
			Mhunze	3,006	1,291	1,715
			Lagangabilili	2,236	979	1,257
			Jumla	30,637	14,026	16,611
	Maswa	Maswa	Sukuma	2,243	1,163	1,080
			Shishiyu	2,691	1,291	1,400
			Budekwa	1,365	642	723
			Dakama	1,740	829	911
			Busilili	1,656	802	854
			Lalago	2,430	1,158	1,272
			Nguliguli	1,786	831	955
			Mpindo	2,793	1,324	1,469
			Buchambi	2,875	1,364	1,511
			Nyalikungu	3,188	1,661	1,527
			Isanga	1,701	812	889
			Masela	2,277	1,087	1,190
			Badi	1,699	833	866
			Kadoto	1,399	669	730
			Kulimi	1,526	728	798
			Nyabubinza	2,124	1,053	1,071
			Malampaka	2,012	1,026	986
			Ipililo	2,059	959	1,100
			Jumla	37,564	18,232	19,332

Jedwali Na10:Makadirio ya Idadi ya Wapiga Kura Wapya kwa kata, 2010

Mkoa	Wilaya	Jimbo	Kata	Wapiga Kura Wapya		
				Jumla	Me	Ke
Shinyanga	Shinyanga Vijijini	Solwa	Itwangi	1,692	912	780
			Tinde	2,477	1,283	1,194
			Salawe	3,070	1,662	1,408
			Didia	1,799	1,012	787
			Usanda	1,540	773	767
			Ilola	1,041	531	510
			Iselamagazi	4,506	2,187	2,319
			Mwakitolyo	1,370	691	679
			Mwantini	2,067	994	1,073
			Pandagichiza	1,807	890	917
			Solwa	1,868	914	954
			Lyabukande	4,385	2,185	2,200
			Samuye	2,735	1,405	1,330
			Mwamala	1,000	528	472
			Usule	1,426	729	697
			Imesela	844	412	432
			Jumla	33,627	17,108	16,519
	Kahama	Kahama	Chona	2,086	1,008	1,078
			Malunga	1,315	689	626
			Nyandekwa	1,309	658	651
			Mpunze	2,520	1,231	1,289
			Kisuke	2,679	1,326	1,353
			Bulungwa	5,789	2,831	2,958
			Mwendakulima	1,122	569	553
			Ushetu	1,721	851	870
			KahamaMjini	6,296	3,445	2,851
			Nyihogo	2,274	1,263	1,011
			Zongomera	1,143	636	507
			Kilago	2,046	1,029	1,017
			Chambo	1,647	795	852
			Igwamanoni	1,938	998	940
			Idahina	2,361	1,223	1,138
			Uyogo	1,592	736	856
			Ulowa	3,561	1,951	1,610
			Mhongolo	1,160	689	471
			Ukune	1,867	877	990
			Kinamapula	1,627	787	840
			Jumla	46,053	23,592	22,461

Jedwali Na10:Makadirio ya Idadi ya Wapiga Kura Wapya kwa kata, 2010

Mkoa	Wilaya	Jimbo	Kata	Wapiga Kura Wapya		
				Jumla	Me	Ke
Shinyanga	Kahama	Msalala	Ngogwa	1,724	888	836
			Lunguya	1,882	911	971
			Bugarama	4,441	2,177	2,264
			Ngaya	1,453	714	739
			Kinaga	3,540	1,657	1,883
			Segese	4,288	2,142	2,146
			Mwalugulu	2,198	1,082	1,116
			Ntobo	1,106	572	534
			Chella	2,217	1,070	1,147
			Busangi	1,263	624	639
			Bulige	2,248	1,095	1,153
			Jana	1,882	920	962
			Isagehe	4,255	2,167	2,088
			Isaka	2,602	1,328	1,274
			Jumla	35,099	17,347	17,752
	Bukombe	Bukombe	Ilolangulu	3,829	1,921	1,908
			Bukombe	2,364	1,211	1,153
			Iyogelo	1,970	970	1,000
			Mbogwe	2,155	1,093	1,062
			Ushirombo	11,197	5,478	5,719
			Lugunga	2,254	1,178	1,076
			Uyovu	7,164	3,802	3,362
			Bukandwe	2,404	1,250	1,154
			Ikunguigazi	2,767	1,320	1,447
			Iponya	1,574	792	782
			Masumbwe	4,382	2,152	2,230
			Nyasato	1,205	589	616
			Runzewe	4,543	2,232	2,311
			Ushirika	2,425	1,178	1,247
			Jumla	50,233	25,166	25,067

Jedwali Na10:Makadirio ya Idadi ya Wapiga Kura Wapya kwa kata, 2010

Mkoa	Wilaya	Jimbo	Kata	Wapiga Kura Wapya		
				Jumla	Me	Ke
Shinyanga	Meatu	Kisesa	Mwandoya	2,980	1,435	1,545
			Mwabuma	1,234	538	696
			Sakasaka	2,579	1,169	1,410
			Itinje	1,636	809	827
			Lubiga	1,950	967	983
			Lingeka	1,860	832	1,028
			Kisesa	1,907	863	1,044
			Mwabusalu	1,601	718	883
			Jumla	15,747	7,331	8,416
	Meatu	Meatu	Bukundi	890	375	515
			Nkoma	1,036	552	484
			Imalaseko	767	369	398
			Ng'hoboko	1,328	663	665
			Mwamalole	1,533	803	730
			Mwamishali	1,463	745	718
			Mwamanongu	813	369	444
			Mwabuzo	1,371	673	698
			Kimali	1,375	711	664
			Mwanhuji	3,402	1,820	1,582
			Mwanjoro	1,143	537	606
			Jumla	15,121	7,617	7,504
	Shinyanga Mjini	Shinyanga Mjini	Chamaguha	935	518	417
			Chibe	2,102	1,041	1,061
			Ibadakuli	1,379	728	651
			Ibinzamata	878	461	417
			Kambarage	3,775	1,935	1,840
			Kitangili	662	330	332
			Kizumbi	1,440	765	675
			Kolandoto	1,417	707	710
			Mjini	1,288	623	665
			Mwamalili	836	437	399
			Mwawaza	777	369	408
			Ndala	2,025	1,039	986
			Ngokolo	4,997	2,616	2,381
			Jumla	22,511	11,569	10,942

Jedwali Na10:Makadirio ya Idadi ya Wapiga Kura Wapya kwa kata, 2010

Mkoa	Wilaya	Jimbo	Kata	Wapiga Kura Wapya		
				Jumla	Me	Ke
Shinyanga	Kishapu	Kishapu	Shagihilu	1,318	671	647
			Mondo	1,567	789	778
			Lagana	1,153	662	491
			Talaga	1,046	563	483
			Mwakipoya	1,046	539	507
			Bubiki	1,995	1,038	957
			SekeBugoro	1,691	882	809
			Mwamasehele	858	467	391
			Ngofila	1,006	603	403
			Itilima	1,314	689	625
			Uchunga	1,755	945	810
			Somagedi	713	365	348
			Masanga	1,727	929	798
			Mwamalasa	1,506	723	783
			Ukenyenge	2,197	1,282	915
			Kiloleli	588	322	266
			Kishapu	1,786	941	845
			Bunambiyu	1,245	619	626
			Songwa	3,254	2,112	1,142
			Mwadui Lohumbo	3,401	1,835	1,566
	Jumla	31,166	16,976	14,190		
Kagera	Karagwe	Karagwe	Bugene	1,570	844	726
			Bweranyange	1,611	785	826
			Igurwa	2,030	1,060	970
			Ihanda	1,579	781	798
			Ihembe	790	418	372
			Kayanga	1,513	764	749
			Kibondo	933	478	455
			Kihanga	1,365	763	602
			Kiruruma	2,449	1,153	1,296
			Kituntu	2,319	1,149	1,170
			Ndama	1,333	683	650
			Nyabiyonza	891	471	420
			Nyaishozi	1,153	644	509
			Nyakahanga	1,736	933	803
			Nyakakika	2,576	1,288	1,288
			Nyakasimbi	995	515	480
			Rugu	882	470	412
	Jumla	25,725	13,199	12,526		

Jedwali Na10:Makadirio ya Idadi ya Wapiga Kura Wapya kwa kata, 2010

Mkoa	Wilaya	Jimbo	Kata	Wapiga Kura Wapya		
				Jumla	Me	Ke
Kagera	Karagwe	Kyerwa	Bugomora	2,009	964	1,045
			Isingiro	1,650	888	762
			Kaisho	1,693	870	823
			Kamuli	2,516	1,248	1,268
			Kibingo	1,431	719	712
			Kimuli	2,269	1,116	1,153
			Kyerwa	1,436	642	794
			Mabira	3,205	1,649	1,556
			Murongo	1,159	568	591
			Nkwenda	4,987	2,398	2,589
			Rwabwere	1,685	813	872
			Jumla	24,040	11,875	12,165
	Bukoba Vijijini	Bukoba Vijijini	Buhendangabo	1,422	654	768
			Bujugo	707	339	368
			Butelankuzi	948	469	479
			Ibwera	787	424	363
			Izimbya	608	290	318
			Kaagya	854	388	466
			Kaibanja	1,159	509	650
			Kanyengereko	1,512	694	818
			Karabagaine	2,324	1,207	1,117
			Kasharu	832	378	454
			Katerero	684	350	334
			Katoma	1,062	488	574
			Katoro	1,857	856	1,001
			Kibirizi	1,723	783	940
			Kikomelo	1,646	875	771
			Kishanje	514	223	291
			Kyamulaile	894	428	466
			Maruku	691	335	356
			Mikoni	1,134	622	512
			Nyakato	1,228	618	610
			Nyakibimbili	1,315	615	700
			Rubafu	1,181	586	595
			Rubale	827	433	394
			Ruhunga	752	368	384
			Jumla	26,661	12,932	13,729

Jedwali Na10:Makadirio ya Idadi ya Wapiga Kura Wapya kwa kata, 2010

Mkoa	Wilaya	Jimbo	Kata	Wapiga Kura Wapya		
				Jumla	Me	Ke
Kagera	Mishenyi	Nkenge	Bugandika	863	392	471
			Bugorora	578	291	287
			Buyango	692	324	368
			Bwanjai	731	384	347
			Gera	415	221	194
			Ishozi	696	363	333
			Ishunju	291	148	143
			Kakunyu	1,673	851	822
			Kanyigo	1,028	537	491
			Kasambya	1,986	1,041	945
			Kashenye	406	223	183
			Kilimilile	1,388	671	717
			Kitobo	762	396	366
			Kyaka	1,364	695	669
			Minziro	854	426	428
			Nsunga	2,318	1,202	1,116
			Ruzinga	248	116	132
			Jumla	16,293	8,281	8,012
	Muleba	Muleba Kaskazini	Bulyakashaju	794	385	409
			Bumbire	1,814	1,326	488
			Goziba	457	323	134
			Ibuga	1,200	589	611
			Izigo	2,031	1,066	965
			Kagoma	1,517	695	822
			Kamachumu	1,656	854	802
			Mayondwe	1,814	1,326	488
			Muhutwe	1,060	560	500
			Ngenge	2,408	1,163	1,245
			Ruhanga	1,144	557	587
			Rushwa	1,273	541	732
			Jumla	17,168	9,385	7,783
	Muleba	Muleba Kusini	Biiirabo	1,659	804	855
			Buganguzi	928	456	472
			Bureza	667	359	308
			Burungura	1,159	561	598
			Ijumbi	1,266	654	612
			Ikondo	3,321	2,493	828
			Kabirizi	942	402	540
			Karambi	1,513	823	690
			Kasharunga	2,361	1,145	1,216

Jedwali Na10:Makadirio ya Idadi ya Wapiga Kura Wapya kwa kata, 2010

Mkoa	Wilaya	Jimbo	Kata	Wapiga Kura Wapya		
				Jumla	Me	Ke
Kagera	Muleba	Muleba				
		Kusini	Kashasha	945	474	471
			Kibanga	769	304	465
			Kimwani	2,448	1,393	1,055
			Kishanda	1,517	755	762
			Kyebitembe	1,862	905	957
			Magata/Karutanga	1,846	848	998
			Mazinga	3,321	2,493	828
			Mubunda	2,355	1,047	1,308
			Muleba	1,742	886	856
			Nshamba	2,201	1,131	1,070
			Jumla	32,822	17,933	14,889
	Biharamulo	Biharamulo				
		Magharibi	Biharamulo Mjini	3,909	2,066	1,843
			Kalenge	1,869	878	991
			Lusahunga	2,105	1,065	1,040
			Nyabusenzi	1,827	882	945
			Nyakahura	2,174	1,084	1,090
			Nyamigogo	1,327	705	622
			Nyarubungo	2,502	1,243	1,259
			Runazi	2,297	1,141	1,156
			Jumla	18,010	9,064	8,946
Chato	Chato	Biharamulo Mashariki				
			Bukome	5,612	2,612	3,000
			Buseresere	954	459	495
			Buziku	2,124	990	1,134
			Bwanga	2,378	1,097	1,281
			Bwera	906	446	460
			Chato	3,237	1,668	1,569
			Ichwankima	1,408	733	675
			Ilemela	1,973	962	1,011
			Kachwamba	2,023	894	1,129
			Katende	885	426	459
			Kigongo	1,286	633	653
			Makurugusi	3,267	1,741	1,526
			Muganza	2,347	1,254	1,093
			Nyamirembe	380	191	189
			Jumla	28,780	14,106	14,674

Jedwali Na10: Makadirio ya Idadi ya Wapiga Kura Wapya kwa kata, 2010

Mkoa	Wilaya	Jimbo	Kata	Wapiga Kura Wapya		
				Jumla	Me	Ke
Kagera	Ngara	Ngara	Bugarama	2,270	1,003	1,267
			Bukiriro	1,512	711	801
			Kabanga	2,078	990	1,088
			Kanazi	1,500	696	804
			Keza	638	294	344
			Kibimba	1,091	525	566
			Kirushya	976	430	546
			Mabawe	1,167	570	597
			Muganza	1,201	546	655
			Mugoma	1,093	546	547
			Murusagamba	1,397	617	780
			Ngara Mjini	2,240	1,135	1,105
			Ntobeye	1,387	644	743
			Nyakisasa	1,416	662	754
			Nyamiaga	1,855	901	954
			Rulenge	2,526	1,338	1,188
			Rusumo	14,876	7,104	7,772
			Jumla	39,223	18,712	20,511
	Bukoba Mjini	Bukoba Mjini	Bakoba	3,215	1,623	1,592
			Bilele	1,232	662	570
			Buhembe	656	340	316
			Hamugembe	2,782	1,493	1,289
			Ijuganyondo	402	237	165
			Kagondo	331	153	178
			Kahororo	711	416	295
			Kashai	4,948	2,549	2,399
			Kibeta	887	446	441
			Kitendaguro	744	375	369
			Miembeni	1,060	570	490
			Nshambya	1,122	533	589
			Nyanga	344	181	163
			Rwamishenye	2,156	1,095	1,061
			Jumla	20,590	10,673	9,917

Jedwali Na10:Makadirio ya Idadi ya Wapiga Kura Wapya kwa kata, 2010

Mkoa	Wilaya	Jimbo	Kata	Wapiga Kura Wapya		
				Jumla	Me	Ke
Mwanza	Ukerewe	Ukerewe	Bukanda	1,694	961	733
			Bukiko	857	469	388
			Bukindo	1,588	766	822
			Bukongo	501	254	247
			Bukungu	719	410	309
			Bwiro	2,323	1,303	1,020
			Bwiro	1,637	919	718
			Igalla	1,635	803	832
			Ilangala	3,850	2,059	1,791
			Irugwa	1,134	651	483
			Kagera	933	392	541
			Kagunguli	2,893	1,575	1,318
			Kakerege	261	132	129
			Mukituntu	1,676	821	855
			Muriti	2,338	1,107	1,231
			Murutunguru	1,623	788	835
			Nakatunguru	818	364	454
			Namagondo	1,162	568	594
			Namilembe	1,493	718	775
			Nansio	950	477	473
			Nduruma	1,608	758	850
			Ngoma	1,763	939	824
			Nkilizya	518	252	266
			Nyamanga	735	366	369
			Jumla	34,709	17,852	16,857
	Magu	Busega	Malili	1,483	722	761
			Igalukilo	1,186	559	627
			Kabita	2,297	1,062	1,235
			Mkula	2,978	1,505	1,473
			Kalemela	3,179	1,558	1,621
			Ngassamo	1,990	972	1,018
			Kiloleli	2,175	1,041	1,134
			Mwamanyili	1,825	884	941
			Shigala	1,194	579	615
			Badugu	1,197	609	588
			Nyaluhande	876	449	427
			Jumla	20,380	9,940	10,440

Jedwali Na10: Makadirio ya Idadi ya Wapiga Kura Wapya kwa kata, 2010

Mkoa	Wilaya	Jimbo	Kata	Wapiga Kura Wapya		
				Jumla	Me	Ke
Mwanza	Magu	Magu Mjini	Lubugu	1,362	618	744
			Nyanguge	1,140	551	589
			Lutale	2,914	1,561	1,353
			Mwamabanza	719	338	381
			Kisesa	3,409	1,648	1,761
			Bujashi	1,369	692	677
			Kongolo	1,347	650	697
			Mwamanga	1,225	578	647
			Kitongo Sima	1,405	686	719
			Nyigogo	2,321	1,264	1,057
			Sukuma	1,608	775	833
			Magu Mjini	2,605	1,307	1,298
			Shishani	2,724	1,348	1,376
			Ng'haya	1,871	917	954
			Kahangara	1,884	976	908
			Nkungulu	2,319	1,088	1,231
			Jumla	30,222	14,997	15,225
	Nyamagana	Nyamagana	Buhongwa	4,197	2,188	2,009
			Butimba	2,495	1,200	1,295
			Igogo	5,534	2,843	2,691
			Igoma	750	386	364
			Isamilo	1,779	865	914
			Mbugani	790	412	378
			Mirongo	3,188	1,614	1,574
			Mkolani	4,454	2,349	2,105
			Mkuyuni	3,856	1,879	1,977
			Nyamagana	2,107	1,166	941
			Pamba	1,035	518	517
			Jumla	30,185	15,420	14,765
	Kwimba	Kwimba	Mwamala	1,522	682	840
			Hungumalwa	2,448	1,238	1,210
			Igongwa	1,110	500	610
			Ngudu	2,768	1,368	1,400
			Kikubiji	1,810	833	977
			Bupamwa	1,629	756	873
			Fukalo	1,422	650	772
			Mhande	1,816	894	922
			Mwakilyambiti	1,445	677	768
			Mwang'halanga	1,079	540	539
			Ng'hundi	770	374	396
			Nyamilama	1,587	755	832
			Jumla	19,406	9,267	10,139

Jedwali Na10:Makadirio ya Idadi ya Wapiga Kura Wapya kwa kata, 2010

Mkoa	Wilaya	Jimbo	Kata	Wapiga Kura Wapya		
				Jumla	Me	Ke
Mwanza	Kwimba	Sumve	Bungulwa	939	443	496
			Iseni	1569	745	824
			Mantare	1060	516	544
			Walla	1673	800	873
			Ngula	1039	498	541
			Mwandu	1011	504	507
			Maligisu	1888	842	1,046
			Malya	1239	614	625
			Mwabomba	813	356	457
			Mwagi	1807	891	916
			Nyambiti	1379	716	663
			Sumve	1409	713	696
			Lyoma	1197	555	642
			Jumla	17,023	8,193	8,830
	Sengerema	Buchosa	Kazunzu	7,402	4,036	3,366
			Nyakaliro	2,740	1,341	1,399
			Katwe	2,470	1,223	1,247
			Kalebezo	1,725	881	844
			Nyanzenda	1,761	848	913
			Nyakasungwa	1,830	936	894
			Nyakasasa	2,692	1,594	1,098
			Lugata	2,855	1,519	1,336
			Nyehunge	2,972	1,486	1,486
			Kafunzo	1,147	591	556
			Maisome	2,737	1,780	957
			Bupandwa	3,573	1,803	1,770
			Jumla	33,904	18,038	15,866
	Sengerema	Sengerema	Buzilasoga	1,210	644	566
			Tabaruka	2,565	1,297	1,268
			Sengerema	7,156	3,591	3,565
			Chifunfu	4,501	2,462	2,039
			Kasungamile	1,295	631	664
			Nyamazugo	1,510	753	757
			Igalula	1,429	718	711
			Kagunga	1,630	809	821
			Busisi	1,373	642	731
			Sima	2,166	1,098	1,068
			Buyagu	1,286	651	635
			Nyamatongo	2,546	1,267	1,279
			Katunguru	2,368	1,316	1,052
			Jumla	31,035	15,879	15,156

Jedwali Na10:Makadirio ya Idadi ya Wapiga Kura Wapya kwa kata, 2010

Mkoa	Wilaya	Jimbo	Kata	Wapiga Kura Wapya		
				Jumla	Me	Ke
Mwanza	Geita	Busanda	Nyachiluluma	2,044	1,084	960
			Nyamalimbe	2,578	1,275	1,303
			Busanda	1,577	729	848
			Rwamgasa	3,172	1,553	1,619
			Nyarugusu	3,555	1,695	1,860
			Kamena	2,274	1,143	1,131
			Bukondo	1,453	792	661
			Nyakagomba	1,488	747	741
			Chigunga	1,893	964	929
			Kaseme	2,693	1,231	1,462
			Nyakamwaga	1,895	904	991
			Bukoli	3,084	1,603	1,481
			Katoro	5,492	2,459	3,033
			Jumla	33,198	16,179	17,019
	Geita	Geita	Nkome	4,315	2,197	2,118
			Mtakuja	1,588	750	838
			Ihanamilo	1,932	980	952
			Lubanga	2,144	996	1,148
			Bulela	1,372	657	715
			Kasamwa	3,031	1,455	1,576
			Kalangalala	8,161	4,059	4,102
			Kamhanga	2,963	1,491	1,472
			Senga	3,997	1,900	2,097
			Nzera	3,836	1,969	1,867
			Kagu	4,042	1,993	2,049
			Jumla	37,381	18,447	18,934
	Geita	Nyang'hwale	Mwingiro	1,476	739	737
			Shabaka	1,310	640	670
			Bukwimba	1,673	780	893
			Kharumwa	1,849	948	901
			Kakora	1,414	706	708
			Nyang'hwale	1,986	1,022	964
			Busolwa	1,499	793	706
			Kafita	1,113	541	572
			Nyugwa	1,105	508	597
			Jumla	13,425	6,677	6,748

Jedwali Na10: Makadirio ya Idadi ya Wapiga Kura Wapya kwa kata, 2010

Mkoa	Wilaya	Jimbo	Kata	Wapiga Kura Wapya		
				Jumla	Me	Ke
Mwanza	Misungwi	Misungwi	Ukiliguru	931	457	474
			Koromije	1808	878	930
			Buhingo	1153	581	572
			Misungwi	4108	2,035	2,073
			Bulemeji	945	508	437
			Ilujamate	1477	707	770
			Nhundulu	1571	803	768
			Busongo	1652	798	854
			Shilalo	1242	605	637
			Kijima	1081	542	539
			Misasi	1657	808	849
			Kasololo	1416	695	721
			Igokelo	1470	766	704
			Mwaniko	1557	760	797
			Usagara	1721	866	855
			Idetemya	1280	660	620
			Kanyelegele	1215	598	617
			Mbarika	1182	562	620
			Lubili	929	451	478
			Sumbugu	1336	685	651
			Jumla	29,731	14,765	14,966
	Ilemela	Ilemela	Bugogwa	3,610	1,772	1,838
			Buswelu	11,754	5,689	6,065
			Ilemela	946	484	462
			Kirumba	3,637	1,907	1,730
			Kitangiri	3,132	1,608	1,524
			Nyakato	1,267	621	646
			Nyamanoro	3,135	1,496	1,639
			Pasiansi	1,982	896	1,086
			Sangabuye	5,856	2,765	3,091
			Jumla	35,319	17,238	18,081

Jedwali Na10:Makadirio ya Idadi ya Wapiga Kura Wapya kwa kata, 2010

Mkoa	Wilaya	Jimbo	Kata	Wapiga Kura Wapya		
				Jumla	Me	Ke
Mara	Tarime	Rorya	Bukura	1,870	919	951
			Bukwe	1,004	468	536
			Goribe	1,276	629	647
			Ikoma	1,233	587	646
			Kigunga	1,402	624	778
			Kirogo	855	420	435
			Kisumwa	1,143	541	602
			Kitembe	1,150	542	608
			Komuge	1,117	500	617
			Koryo	832	457	375
			Kyang'ombe	2,196	1,125	1,071
			Mirare	1,261	566	695
			Mkoma	1,795	947	848
			Nyahongo	2,004	974	1,030
			Nyamagaro	1,798	902	896
			Nyamtinga	1,310	630	680
			Nyamunga	1,496	767	729
			Nyathorogo	1,424	642	782
			Rabour	1,233	586	647
			Roche	903	403	500
			Tai	1,749	896	853
			Jumla	29,051	14,125	14,926
	Tarime	Tarime	Binagi	2,184	1,063	1,121
			Bumera	1,104	478	626
			Gorong'a	1,243	622	621
			Kemambo	1,287	710	577
			Kibasuka	2,184	1,063	1,121
			Manga	1,279	656	623
			Matongo	1,468	737	731
			Muriba	2,347	1,211	1,136
			Mwema	1,201	595	606
			Nyakonga	1,498	735	763
			Nyamwaga	1,451	682	769
			Nyandoto	1,652	769	883
			Nyanungu	2,507	1,202	1,305
			Nyarero	1,383	680	703
			Nyarukoba	1,413	694	719
			Pemba	2,120	1,027	1,093
			Sirari	3,547	1,761	1,786
			Susuni	1,180	609	571
			Tarime Mjini	4,278	2,066	2,212
			Turwa	2,483	1,184	1,299
			Jumla	37,809	18,544	19,265

Jedwali Na10:Makadirio ya Idadi ya Wapiga Kura Wapya kwa kata, 2010

Mkoa	Wilaya	Jimbo	Kata	Wapiga Kura Wapya		
				Jumla	Me	Ke
Mara	Serengeti	Serengeti	Busawe	1,127	537	590
			Ikoma	499	269	230
			Issenye	804	416	388
			Kebanchabancha	1,508	675	833
			Kenyamonta	1,252	666	586
			Kisaka	891	375	516
			Kisangura	1,603	786	817
			Kyambahi	747	381	366
			Machochwe	1,930	925	1,005
			Manchira	1,425	742	683
			Mugumu Mjini	2,348	1,180	1,168
			Natta	806	404	402
			Nyamatare	1,480	759	721
			Nyambureti	1,132	534	598
			Nyamoko	1,323	578	745
			Rigicha	739	365	374
			Ring'wani	1,227	593	634
			Rung'abure	1,027	467	560
			Jumla	21,868	10,652	11,216
	Musoma	Musoma				
			Vijijini			
			Bugwema	745	390	355
			Buhemba	1,959	982	977
			Bukabwa	1,000	502	498
			Bukima	1,748	914	834
			Bukumi	1,349	745	604
			Buruma	1,506	720	786
			Buswahili	982	484	498
			Butiama	1,792	856	936
			Butuguri	1,335	657	678
			Bwasi	1,858	981	877
			Bwiregi	1,039	490	549
			Etaro	2,260	1,293	967
			Kiriba	2,168	1,314	854
			Kukirango	2,274	1,139	1,135
			Kyanyari	1,242	628	614
			Makojo	846	400	446
			Masaba	1,080	553	527
			Mugango	1,325	695	630
			Murangi	1,486	779	707
			Muriza	1,093	570	523
			Nyakatende	1,859	978	881
			Nyambono	1,452	791	661
			Nyamimange	1,250	612	638

Jedwali Na10: Makadirio ya Idadi ya Wapiga Kura Wapya kwa kata, 2010

Mkoa	Wilaya	Jimbo	Kata	Wapiga Kura Wapya		
				Jumla	Me	Ke
Mara	Musoma Vijijini	Musoma Vijijini	Nyamrandirira	1,274	699	575
			Nyankanga	1,737	826	911
			Suguti	1,037	500	537
			Tegeruka	1,246	601	645
			Jumla	38,942	20,099	18,843
	Bunda	Bunda	Bunda	6,601	3,052	3,549
			Guta	1,469	691	778
			Hunyari	1,431	679	752
			Kabasa	1,092	588	504
			Kunzugu	1,104	611	493
			Mcharo	842	431	411
			Mihingo	1,116	485	631
			Mugeta	1,307	632	675
			Nyamuswa	1,700	848	852
			Salama	1,294	612	682
			Sazira	937	467	470
			Wariku	920	461	459
			Jumla	19,813	9,557	10,256
	Bunda	Mwibara	Butimba	1,568	815	753
			Igundu	1,217	671	546
			Iramba	1,095	588	507
			Kibara	2,096	1,061	1,035
			Kisorya	2,143	1,091	1,052
			Namhula	1,198	634	564
			Nansimo	1,686	998	688
			Neruma	1,657	800	857
			Jumla	12,660	6,658	6,002

Jedwali Na10:Makadirio ya Idadi ya Wapiga Kura Wapya kwa kata, 2010

Mkoa	Wilaya	Jimbo	Kata	Wapiga Kura Wapya		
				Jumla	Me	Ke
Mara	Musoma Mjini	Musoma Mjini	Buhare	827	445	382
			Bweri	2,720	1,695	1,025
			Iringo	1,422	732	690
			Kamunyonge	1,173	648	525
			Kigera	2,748	1,398	1,350
			Kitaji	1,643	843	800
			Makoko	1,297	707	590
			Mukendo	724	493	231
			Mwigobero	731	388	343
			Mwisenge	2,430	1,192	1,238
			Nyakato	3,382	1,773	1,609
			Nyamatare	1,323	717	606
			Nyasho	1,830	960	870
			Jumla	22,250	11,991	10,259
Manyara	Babati	Babati Vijijini	Arri	1,184	654	530
			Bashnet	2,125	1,073	1,052
			Dabil	1,525	760	765
			Dareda	2,350	1,240	1,110
			Duru	1,005	541	464
			Gallapo	2,040	1,121	919
			Gidas	1,259	682	577
			Kiru	1,235	657	578
			Madunga	1,858	963	895
			Magara	969	535	434
			Magugu	2,680	1,352	1,328
			Mamire	2,118	1,144	974
			Mwada	1,595	892	703
			Qash	1,646	886	760
			Riroda	1,627	956	671
			Ufana	1,650	911	739
			Nkaiti	1,196	572	624
			Jumla	28,062	14,939	13,123
	Babati	Babati Mjini	Bagara	4,219	2,086	2,133
			Bonga	910	502	408
			Sigino	1,234	682	552
			Singe	837	464	373
			Jumla	7,200	3,734	3,466

Jedwali Na10:Makadirio ya Idadi ya Wapiga Kura Wapya kwa kata, 2010

Mkoa	Wilaya	Jimbo	Kata	Wapiga Kura Wapya		
				Jumla	Me	Ke
Manyara	Hanang	Hanang	Bassotu	2,128	1,072	1,056
			Gendabi	910	490	420
			Sirop	413	192	221
			Balangdalalu	1,480	717	763
			Gidahababieg	490	277	213
			Gitting	1,333	735	598
			Masakta	635	354	281
			Masqaroda	522	284	238
			Measkron	1,180	630	550
			Bassodesh	1,326	661	665
			Getanuwas	1,142	625	517
			Hirbadaw	782	407	375
			Laghanga	1,055	585	470
			Mogitu	1,810	941	869
			Katesh	614	262	352
			Nangwa	1,932	1,022	910
			Gisambalang	631	324	307
			Hidet	618	371	247
			Simbay	519	303	216
			Gehandu	1,220	617	603
			Ganana	785	329	456
			Jumla	23,190	12,070	11,120
	Mbulu	Mbulu	Yaeda Chini	573	308	265
			Gehandu	1,401	747	654
			Daudi	1,369	775	594
			MbuluMjini	1,736	713	1,023
			Bargish	918	449	469
			Murray	1,573	773	800
			Masieda	1,264	642	622
			Maretadu	2,492	1,322	1,170
			Haydom	3,164	1,520	1,644
			Dongobesh	2,142	1,070	1,072
			Maghang	2,499	1,266	1,233
			Sanu	1,234	652	582
			Kainam	1,471	775	696
			Tlawi	1,413	719	694
			Tumati	2,264	1,214	1,050
			Bashay	1,771	950	821
			Jumla	27,283	13,893	13,390

Jedwali Na10: Makadirio ya Idadi ya Wapiga Kura Wapya kwa kata, 2010

Mkoa	Wilaya	Jimbo	Kata	Wapiga Kura Wapya		
				Jumla	Me	Ke
Manyara	Simanjiro	Simanjiro	Emboreet	955	467	488
			Loibor-Siret	808	388	420
			Loiborsoit	648	381	267
			Mererani	11,959	7,154	4,805
			MsituWaTembo	1,140	535	605
			Naberera	1,472	778	694
			Ngorika	864	388	476
			OljoroN0.5	1,121	459	662
			Orkesumet	1,560	786	774
			RuvuRemit	393	176	217
			Shambarai	945	437	508
			Terrat	1,703	771	932
			Jumla	23,568	12,720	10,848
	Kiteto	Kiteto	Bwagamoyo	891	396	495
			Dongo	2,069	985	1,084
			Dosidosi	693	310	383
			Engusero	1,588	719	869
			Kibaya	695	331	364
			Kijungu	861	407	454
			Lengatei	994	437	557
			Makame	476	194	282
			Matui	2,501	1,172	1,329
			Ndedo	341	144	197
			Njoro	1,232	595	637
			Olboloti	476	194	282
			Partimbo	2,458	1,157	1,301
			Songambele	1,567	742	825
			Sunya	1,819	915	904
			Jumla	18,661	8,698	9,963

Ofisi ya Taifa ya Takwimu

Dira

Dira ya Ofisi ya Taifa ya Takwimu ni kuwa chanzo chenye kutoa taarifa zinazoaminika za Takwimu zinazohusu hali ya uchumi na jamii nchini, kuwa asasi inayoweza kutoa taarifa hizo kwa njia inayofaa zaidi, kuwa asasi ya mfano kwa mbinu na viwango vya Takwimu.

Dhamira

Dhamira ya Ofisi ya Taifa ya Takwimu ni kurahisisha mipango ya utoaji maamuzi ndani ya serikali na jamii ya wafanyabiashara, kuchochea utafiti na kutoa taarifa ya mjadala wa umma kupitia utoaji wa Takwimu muhimu, zinazoaminika kwa wakati na huduma za takwimu zenye ubora kwa ujumla.

Kwa Maelezo zaidi wasiliana na anuani zifuatazo:-

Mkurugenzi Mkuu, Ofisi ya Taifa ya Takwimu,

S.L.P. 796, Dar es Salaam.

Simu: +255 22 2122722/3/4,

Kinakilishi: +255 22 2130852,

Barua pepe: dg@nbs.go.tz, Tovuti: www.nbs.go.tz

