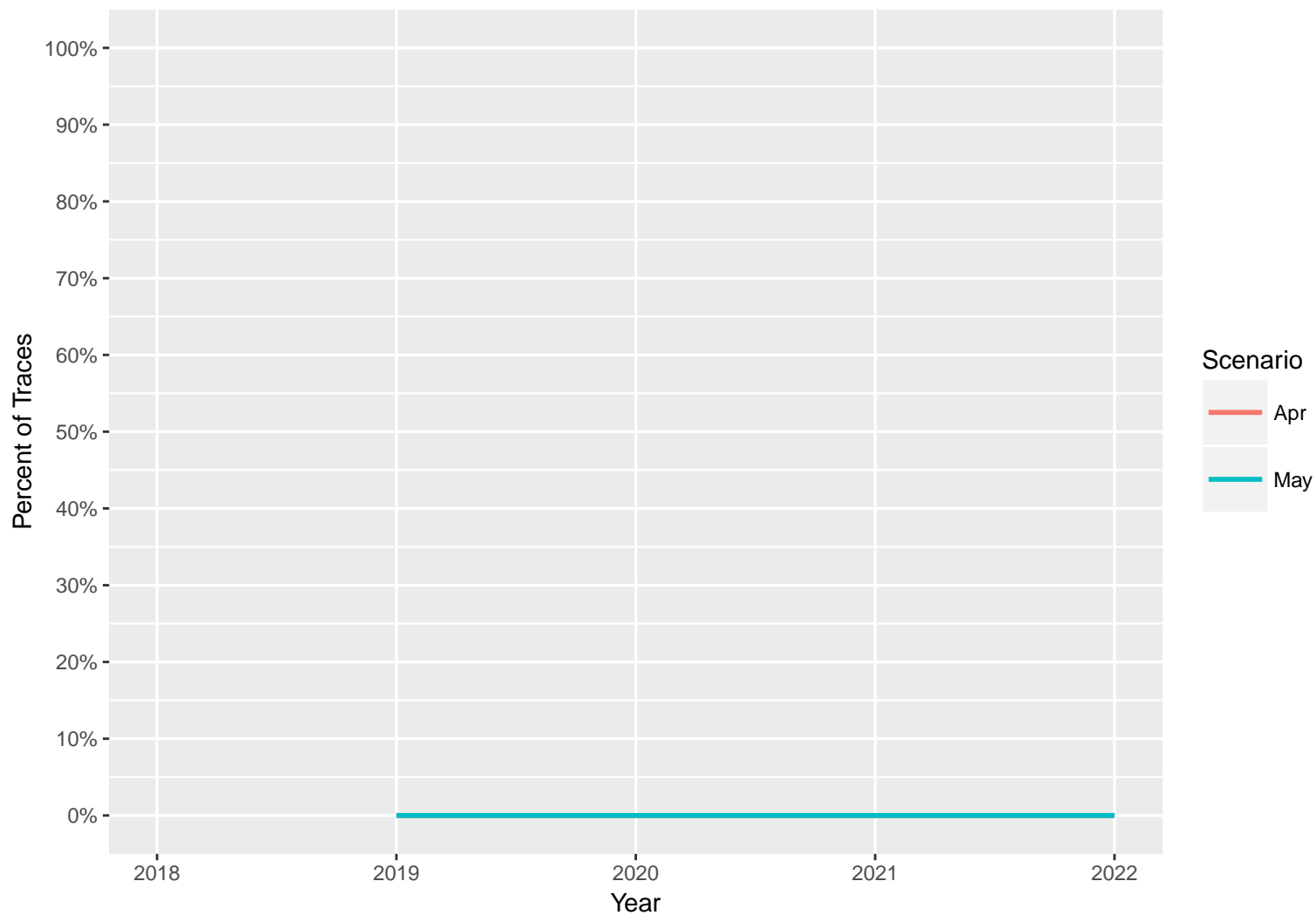
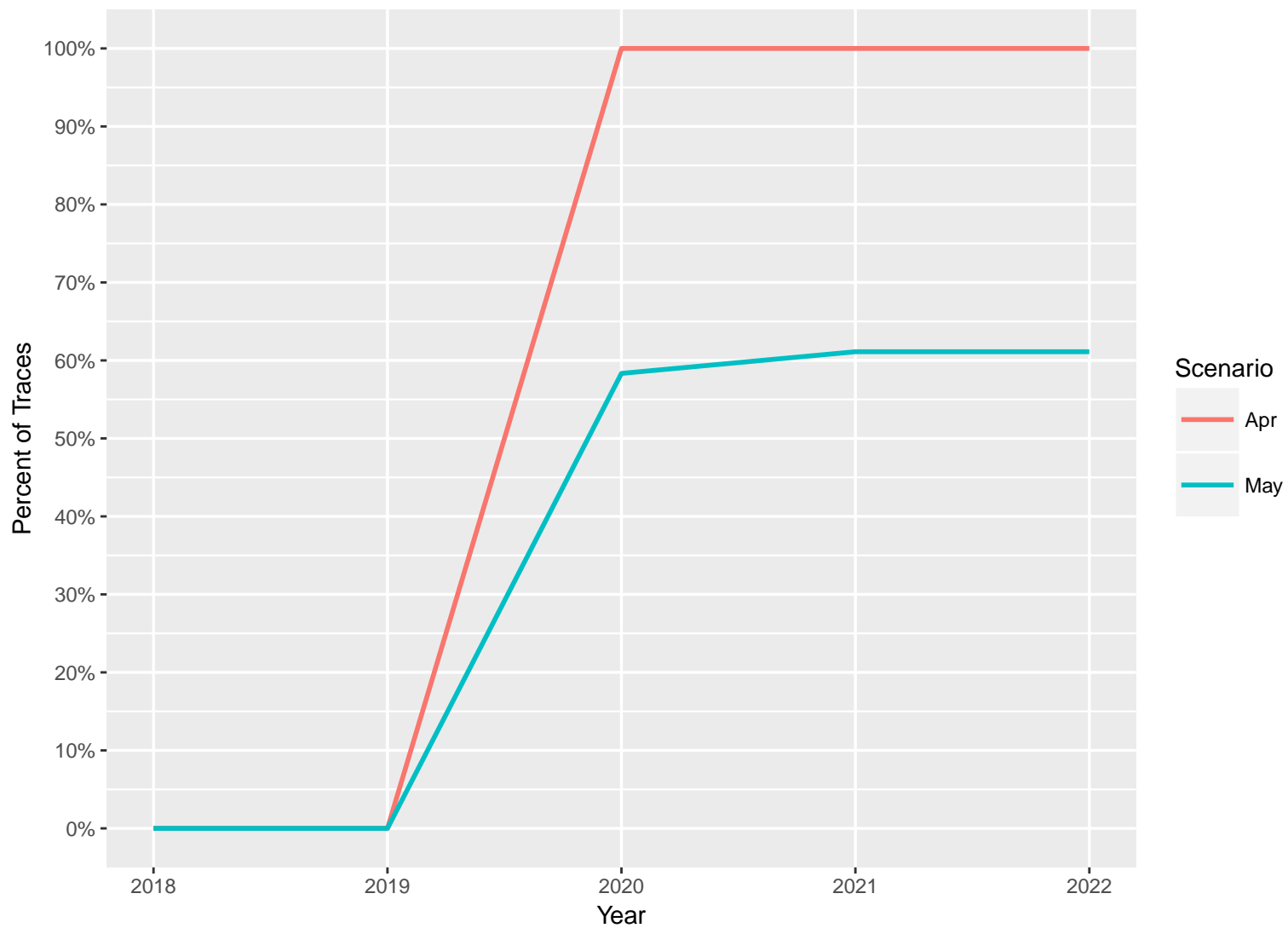


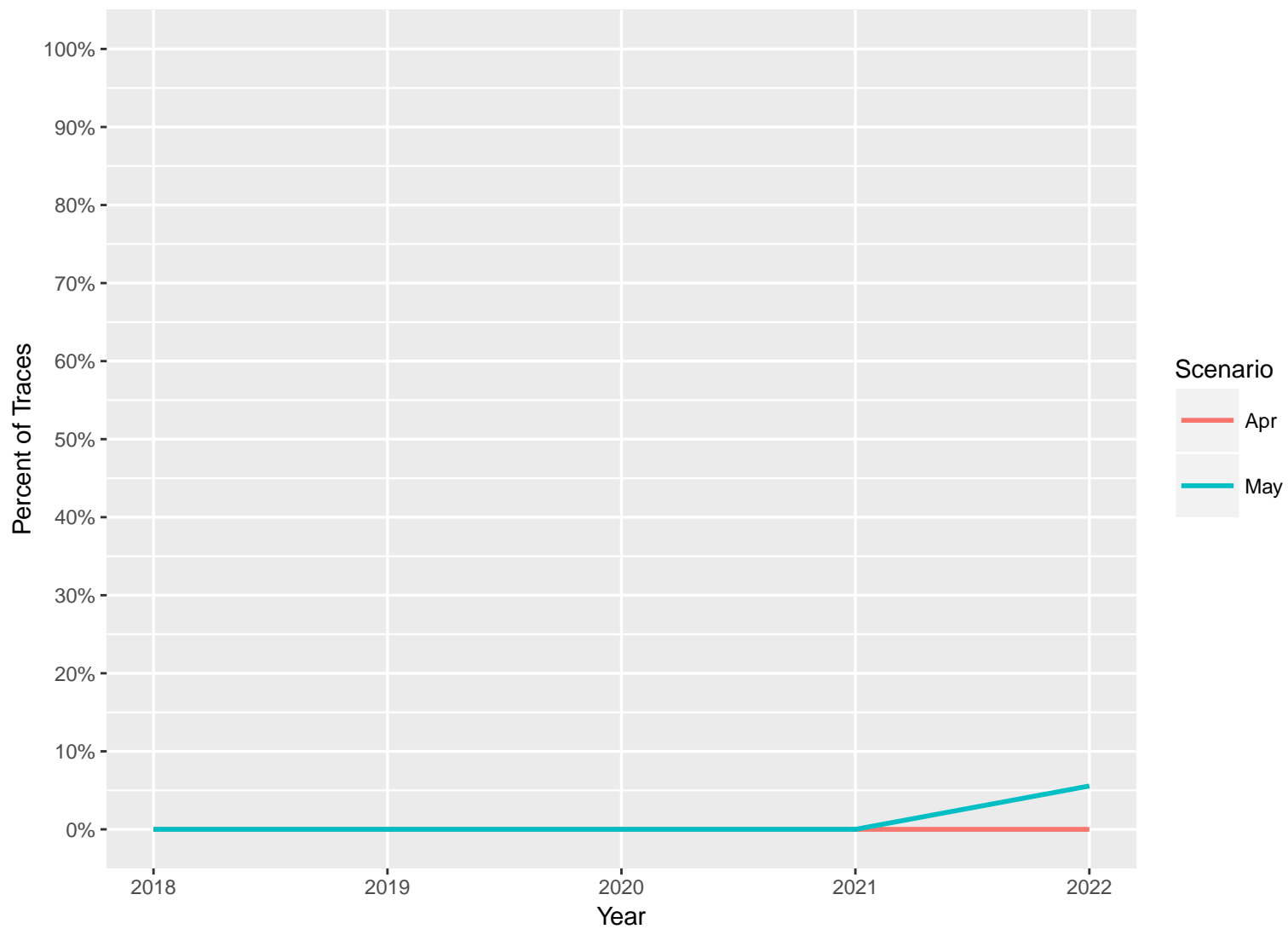
Powell: Percent of Traces Less than Power Pool  
(elevation 3,490') in Any Water Year

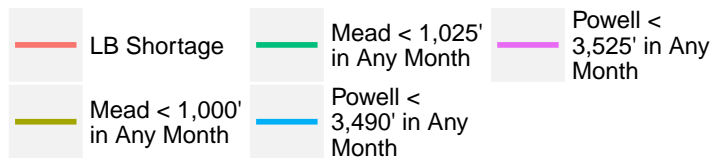
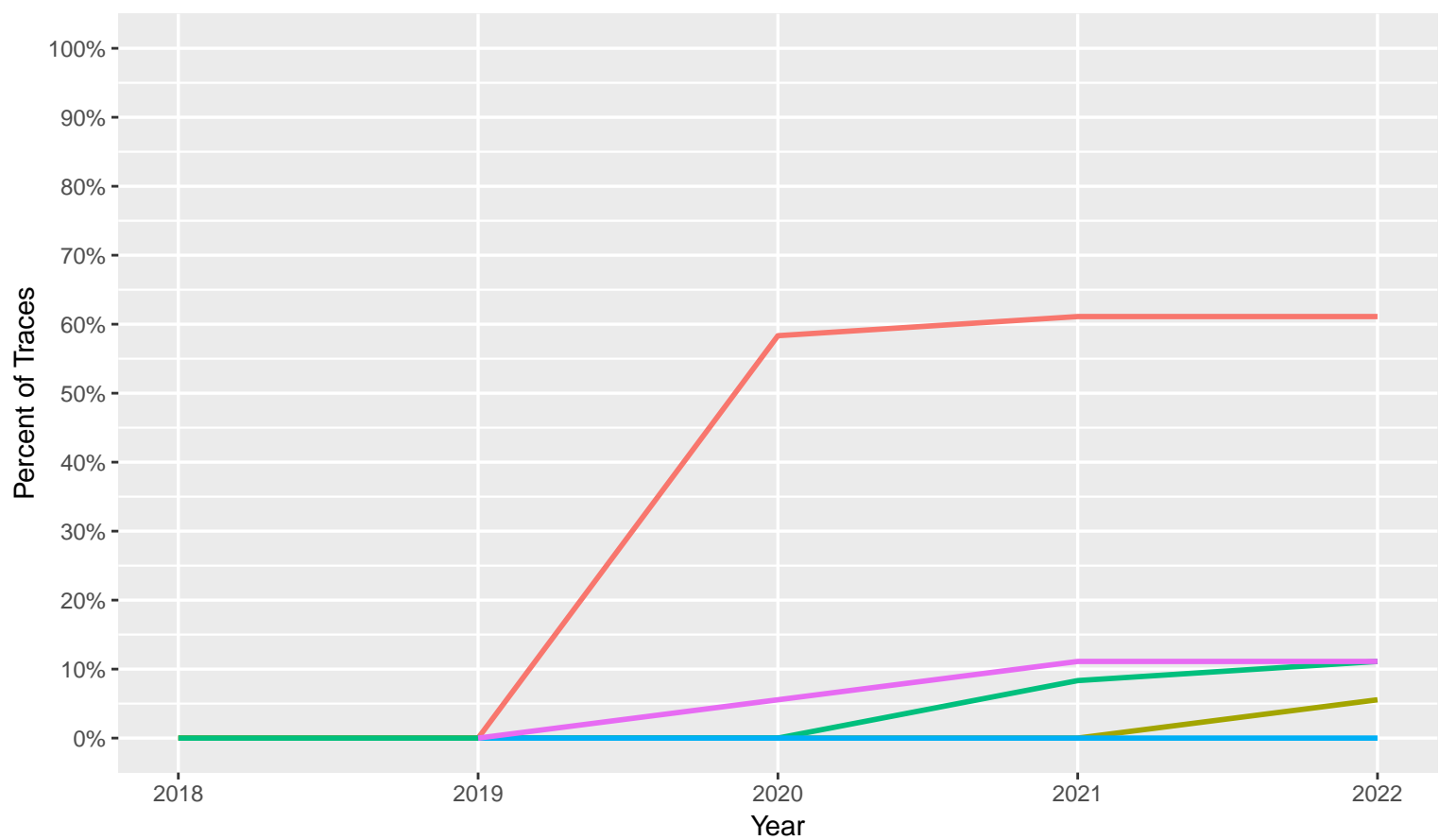


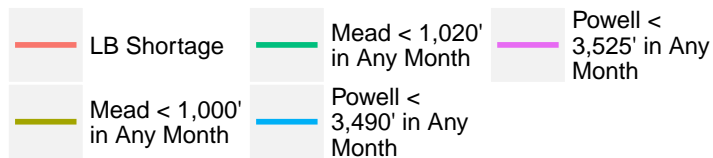
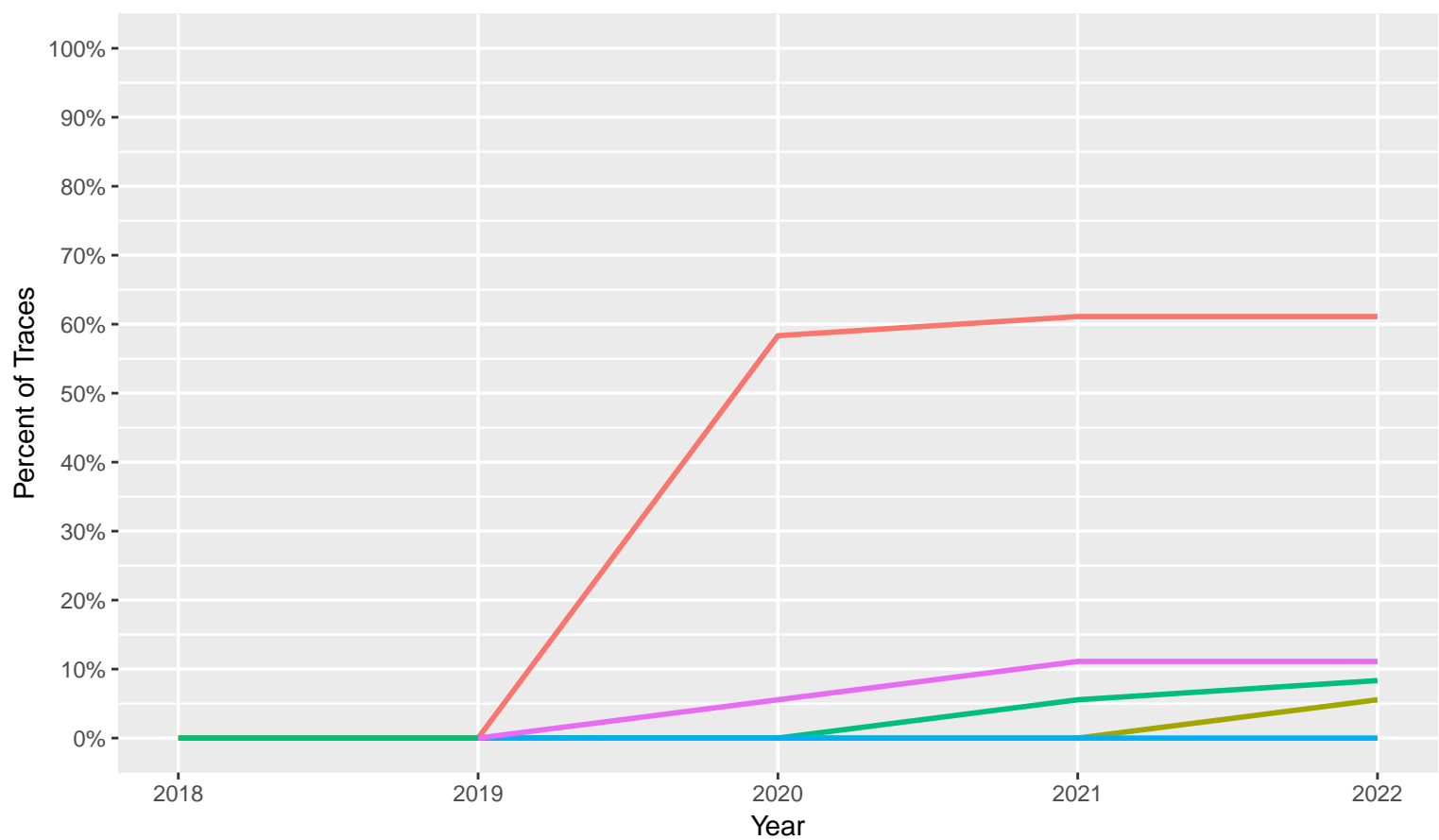
Lower Basin: Percent of Traces in Shortage Conditions



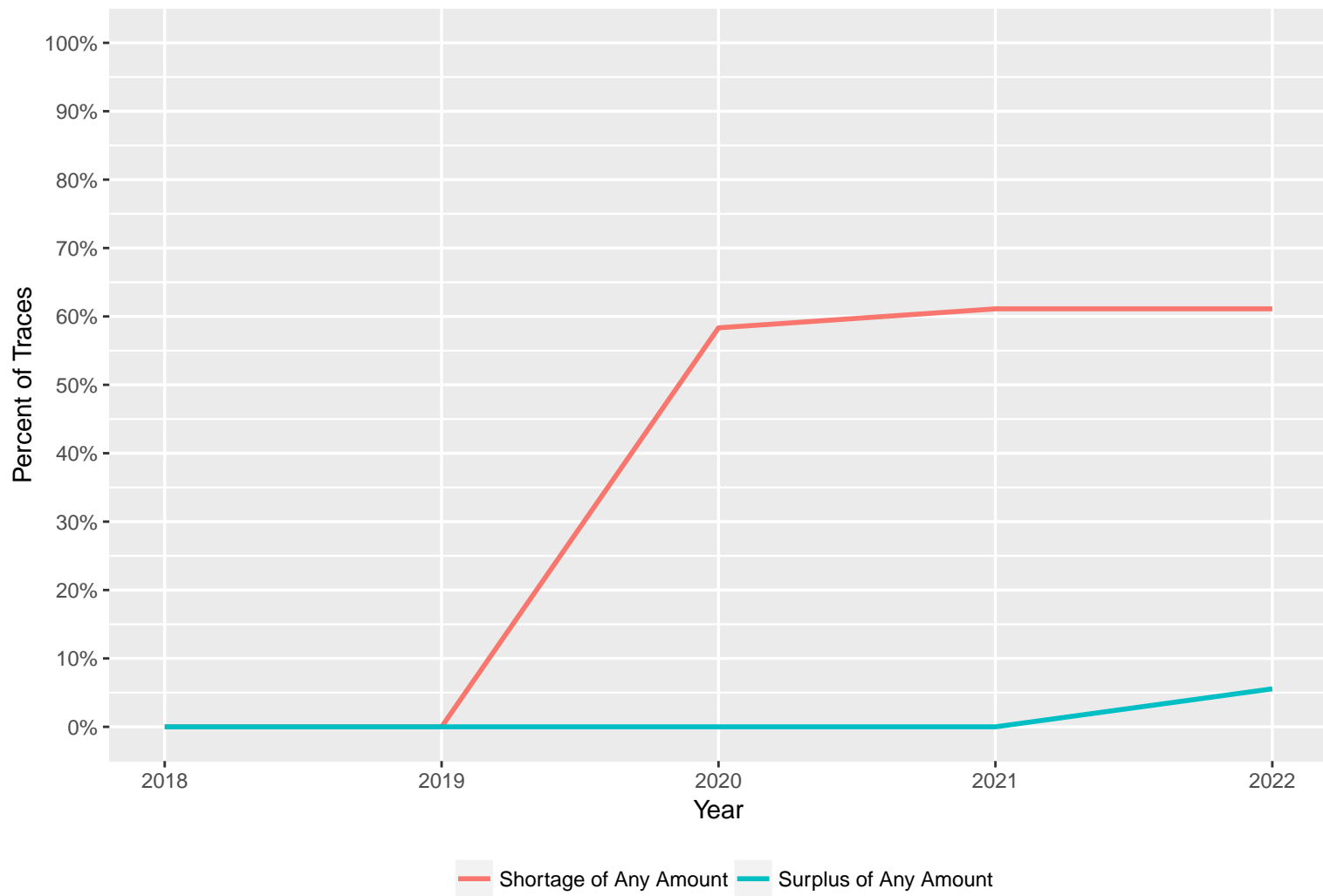
Lower Basin: Percent of Traces in Surplus Conditions



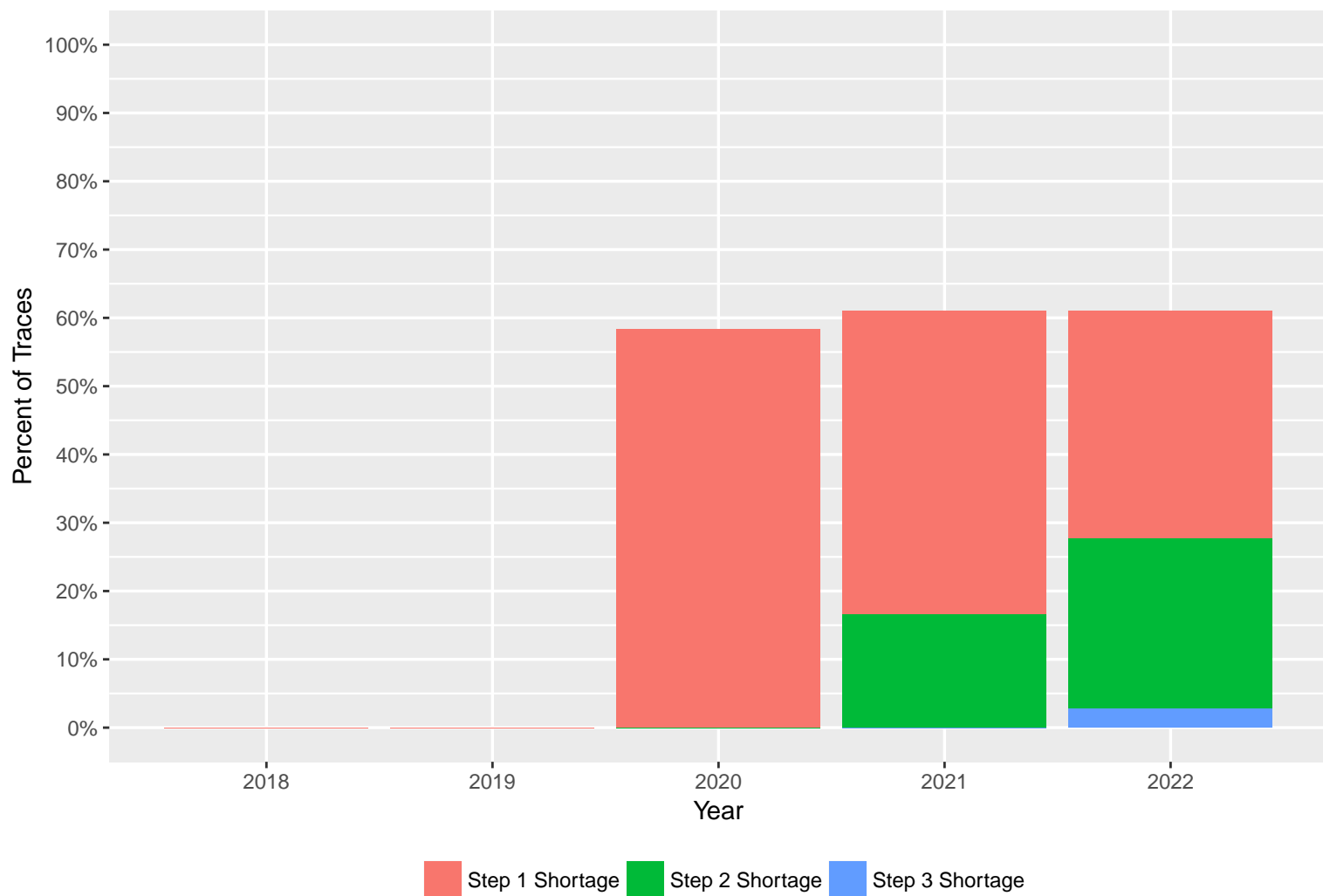




Percent of Traces with Lower Basin Surplus or Shortage  
Results from the May MTOM Run\*



## Lower Basin Shortages by Tier



Results from May 2018 MTOM Run