

UJCYCLUB CTF-Writeup

(LayanK)

JFK Challenge category: OSINT

JFK

50

Easy

The president of the United States (1961-1963) John F. Kennedy was assassinated in 1963 for unknown reasons. A memorial of the president was placed in this location. Now your job is to find the exact location shown in the picture. Good luck.

Flag should be the exact coordinates of the location. Example UJCYC{12.1234567, 12.1234567}

JFK.png

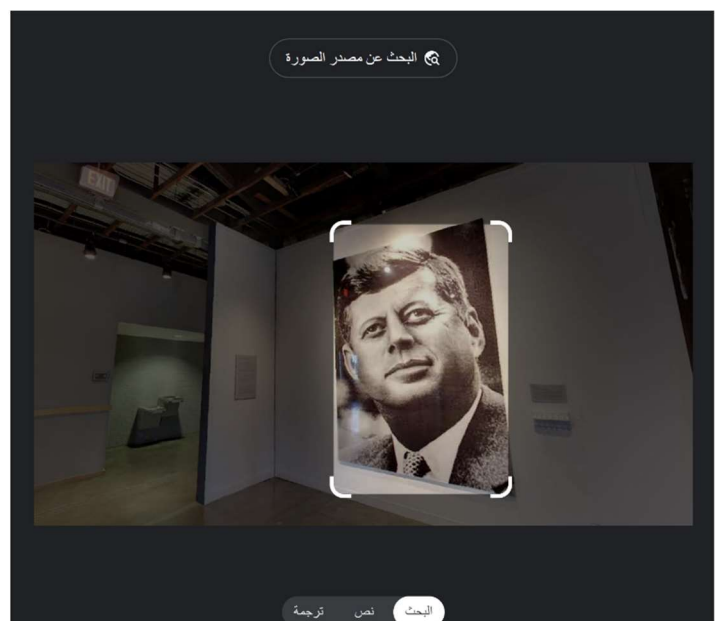
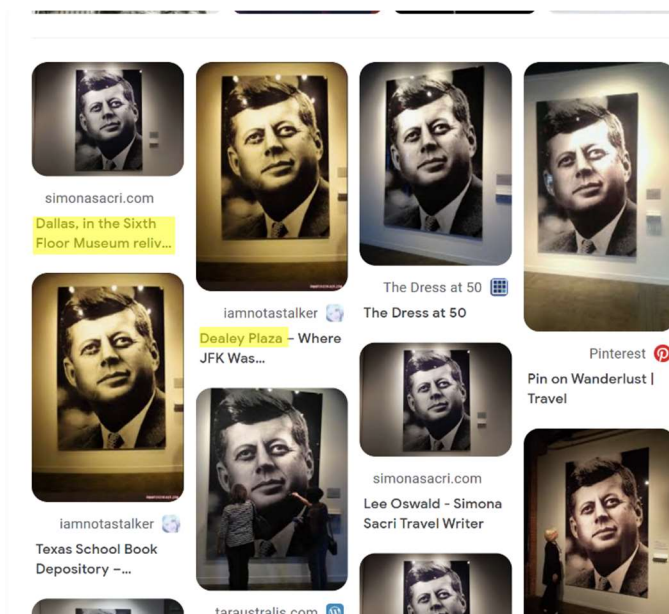
Flag

Submit

The image provided :



Solution: The first thing that occurs to my mind when I see an OSINT challenge like this is putting the picture in Google reverse image search.

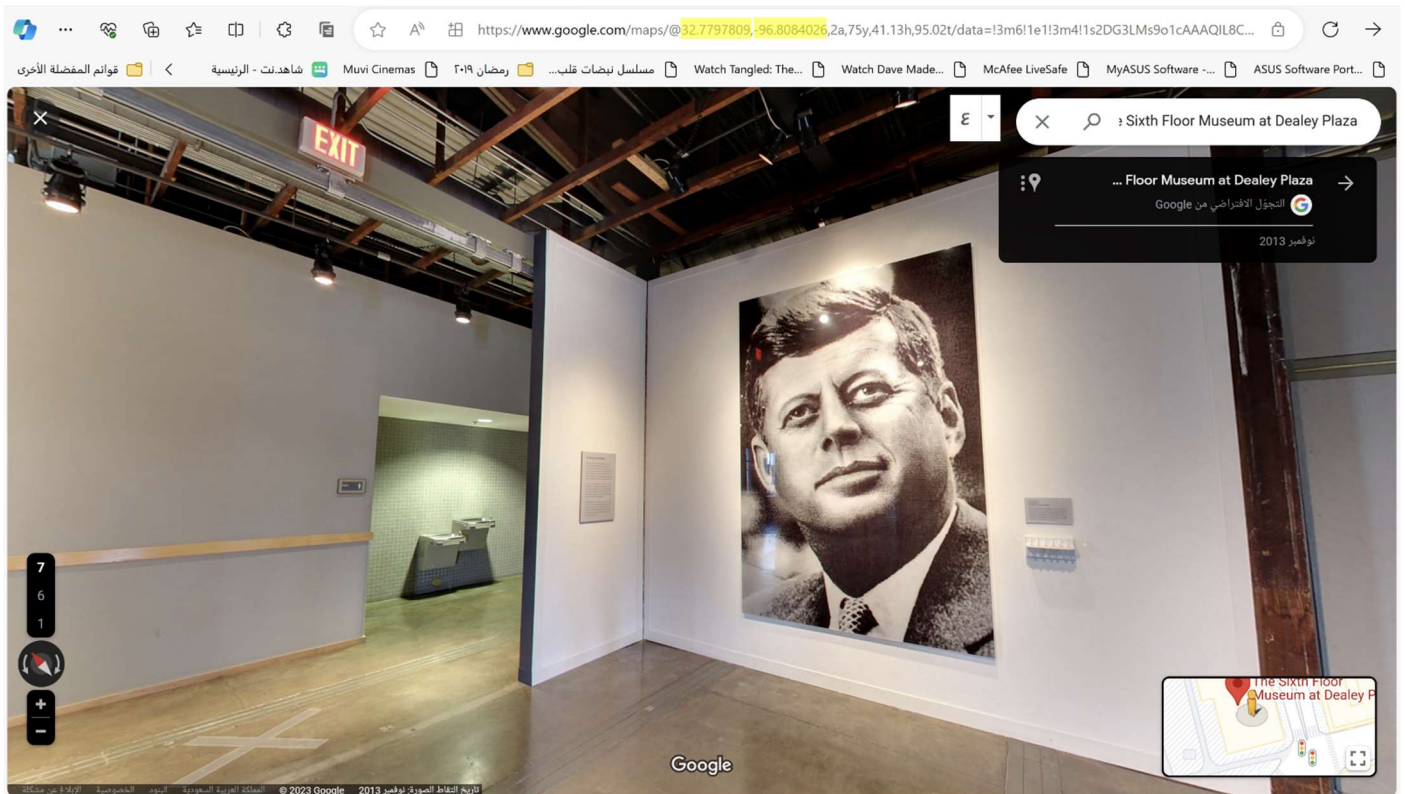
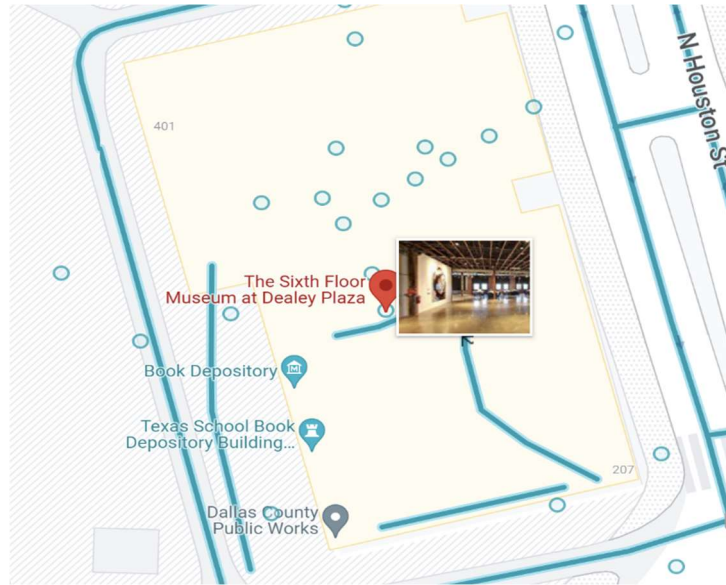


The search results showed that the picture is located at the sixth floor museum at Dealey Plaza Dallas on the seventh floor, so next we need to search for that location in Google Maps Street View or Google Earth to get the exact coordinates of the picture.



in Google Maps, click on the small yellow icon at the lower left corner

Of the screen to enable the street view.



After searching in the maps, you will find the exact place of the image
Get the coordinates from the URL at the top, and now you got the flag.

Flag : UJCYC{32.7797809, -96.8084026}