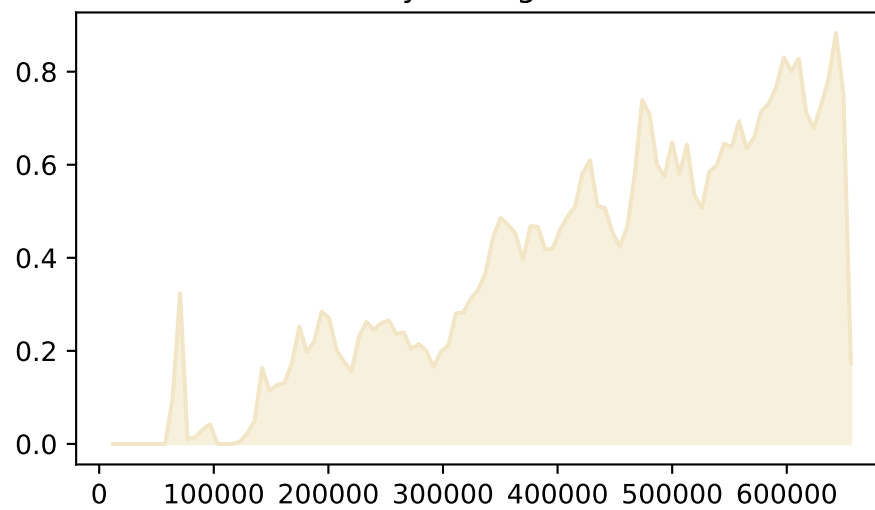
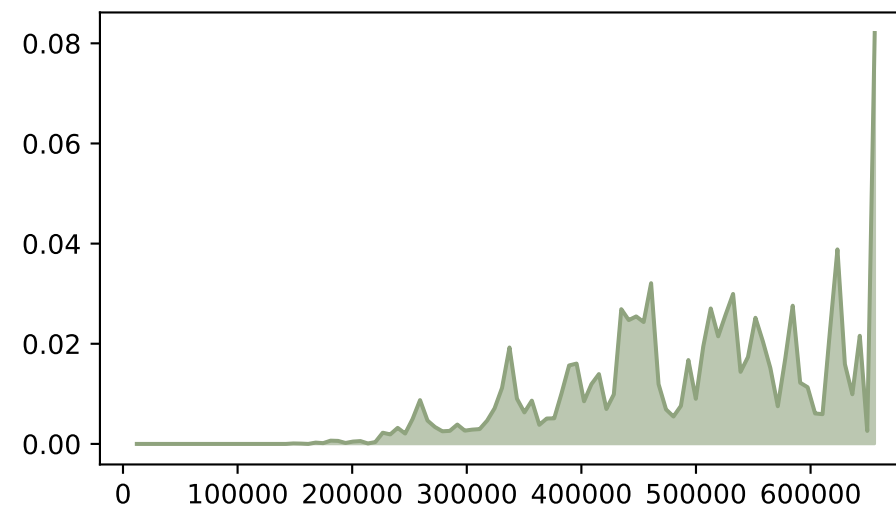


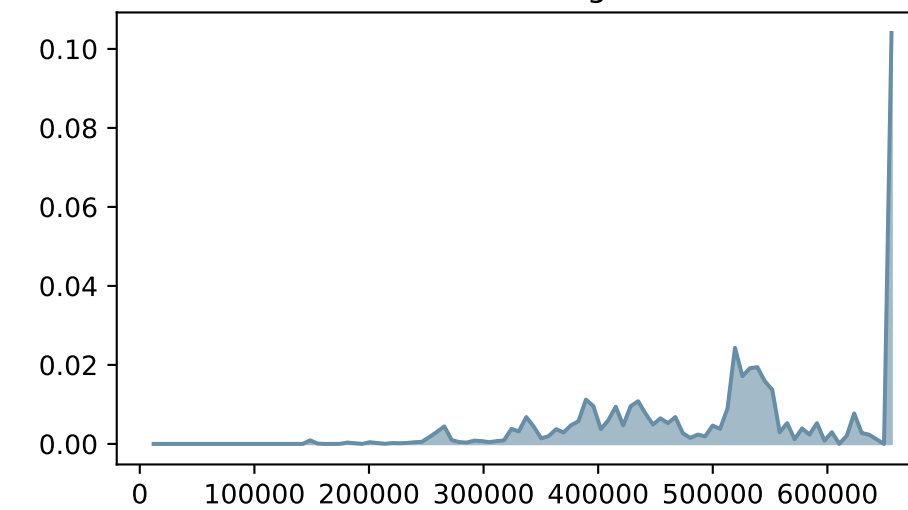
Countryside agriculture



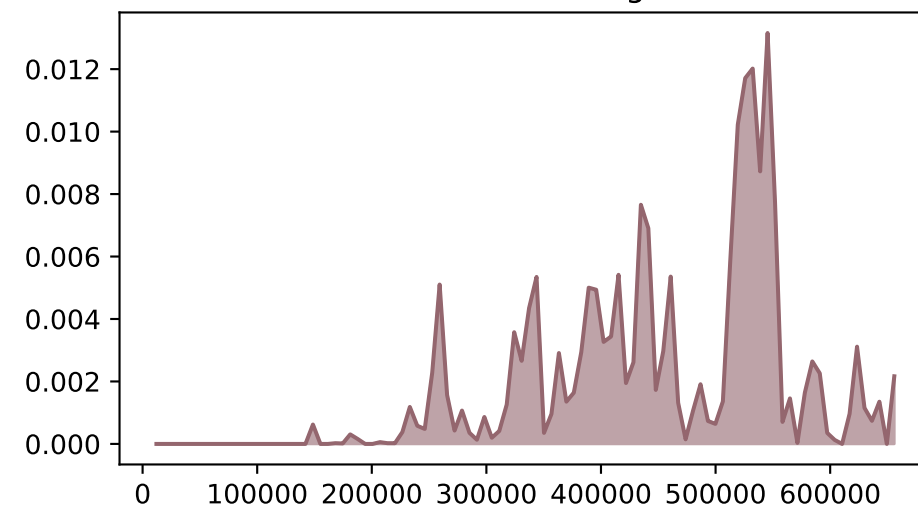
Accessible suburbia



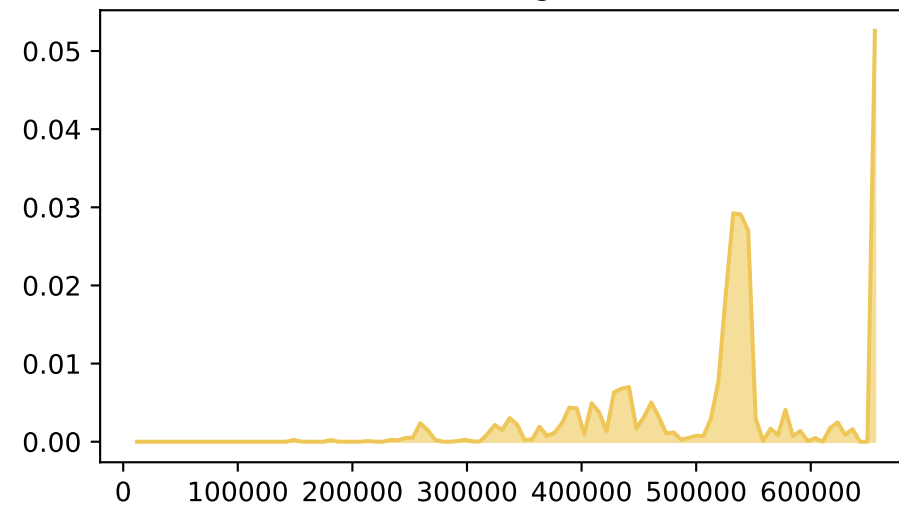
Dense residential neighbourhoods



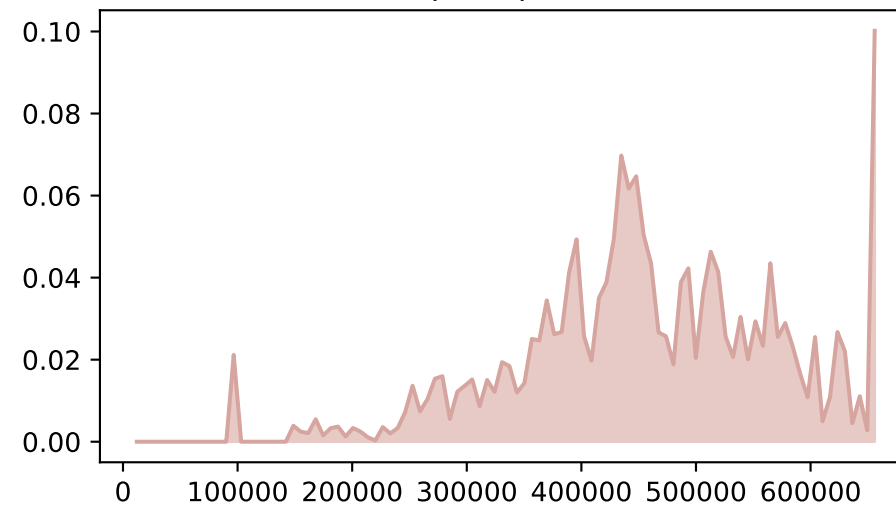
Connected residential neighbourhoods



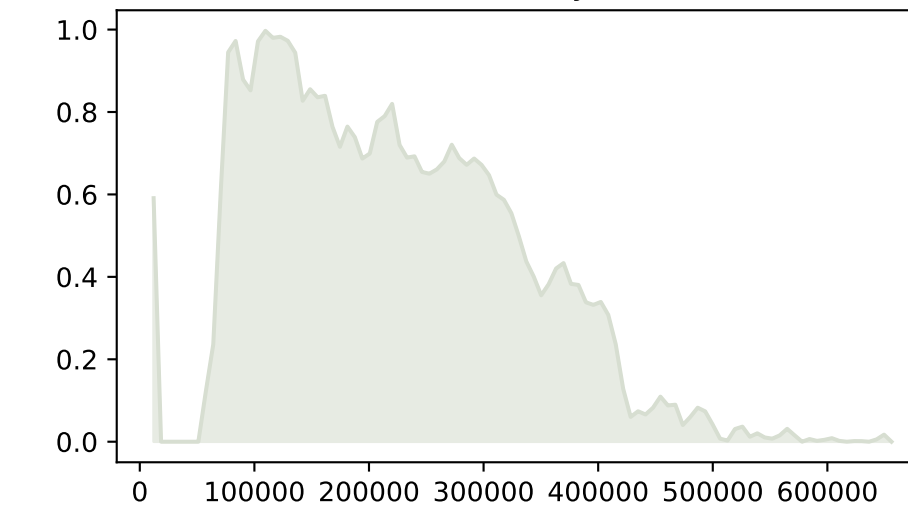
Dense urban neighbourhoods



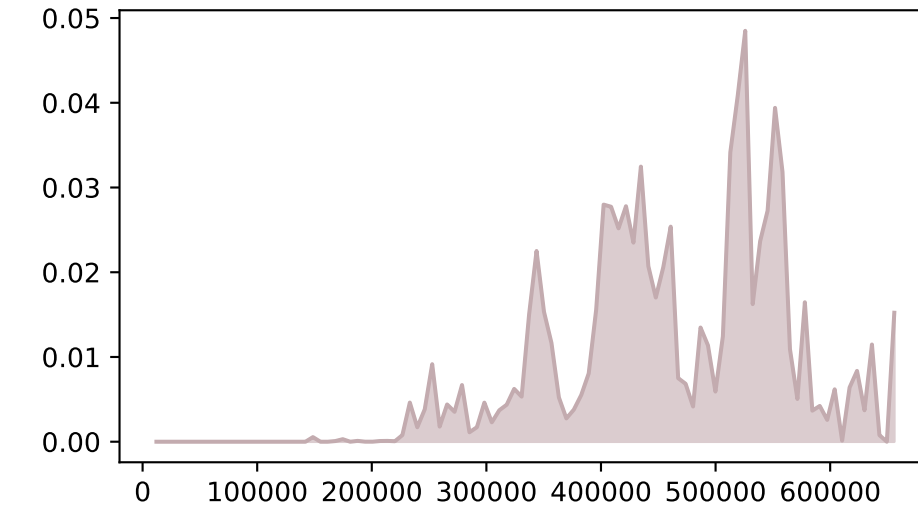
Open sprawl



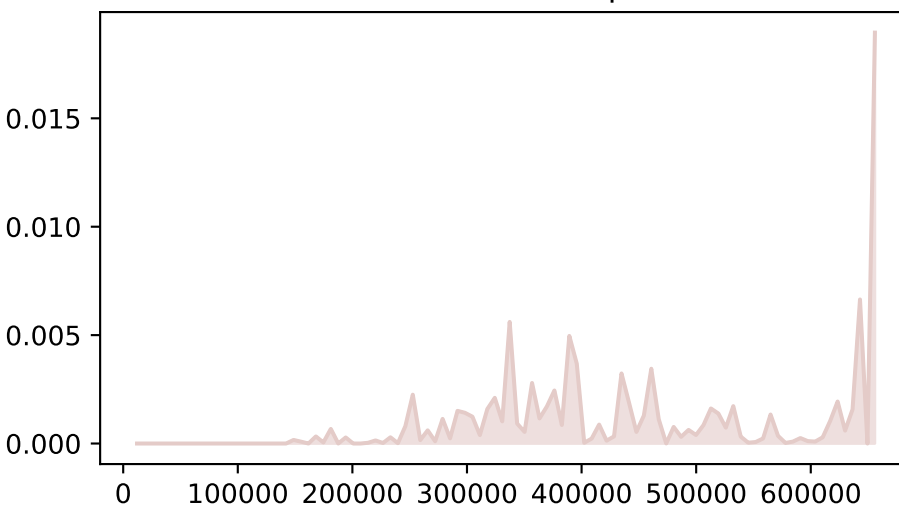
Wild countryside



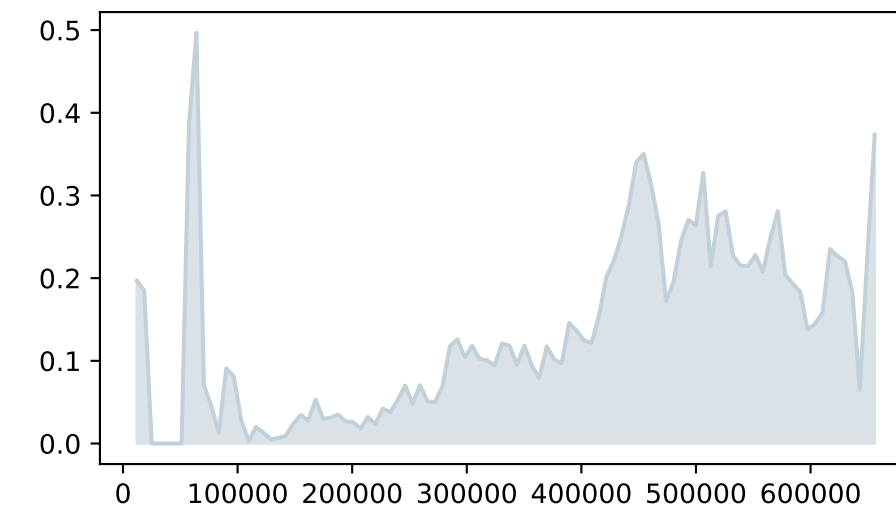
Warehouse/Park land



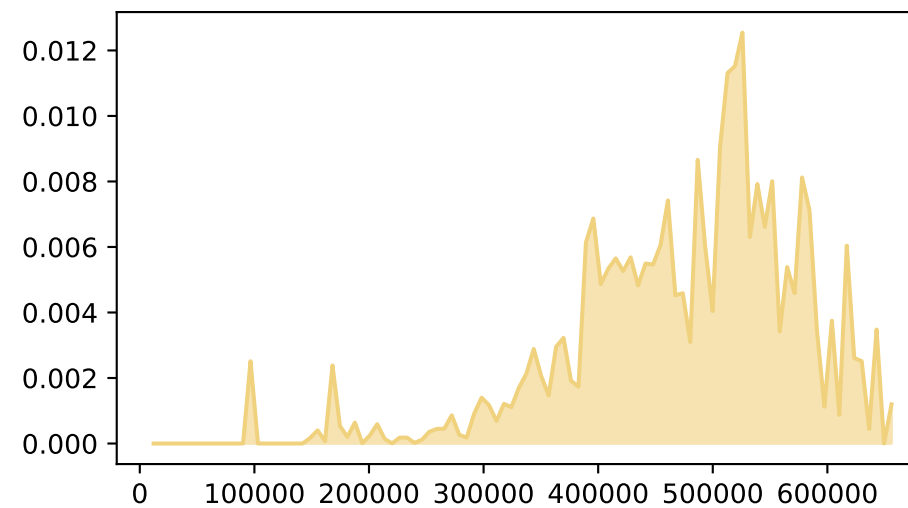
Gridded residential quarters



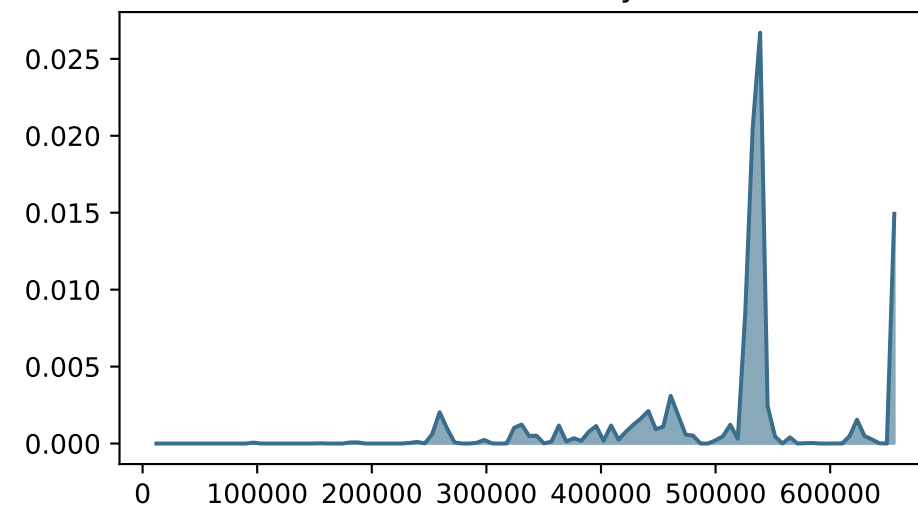
Urban buffer



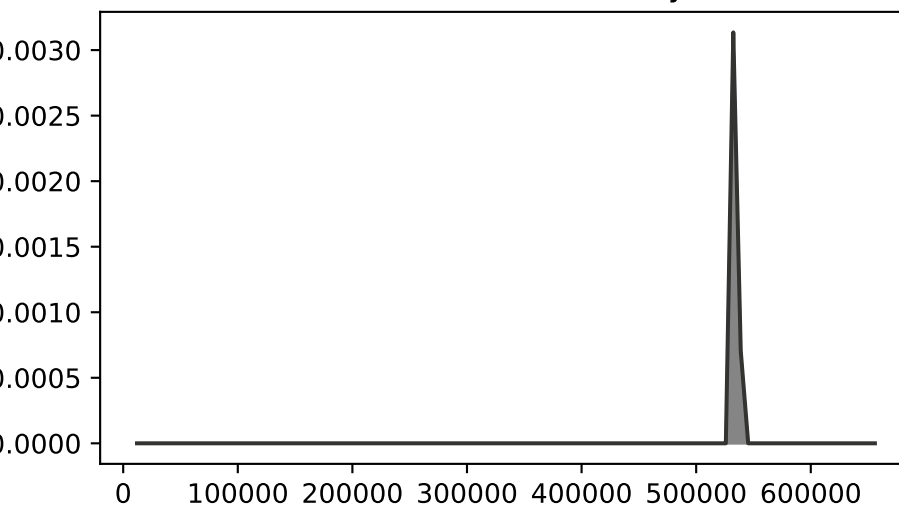
Disconnected suburbia



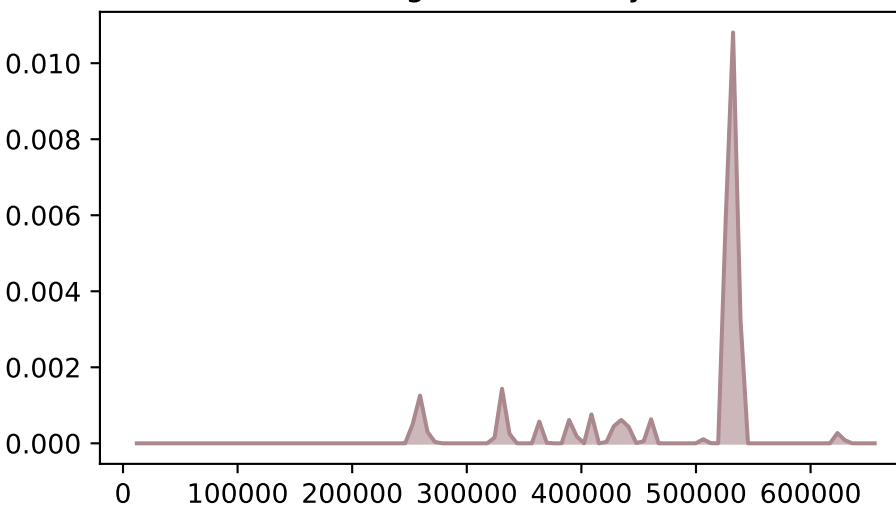
Local urbanity



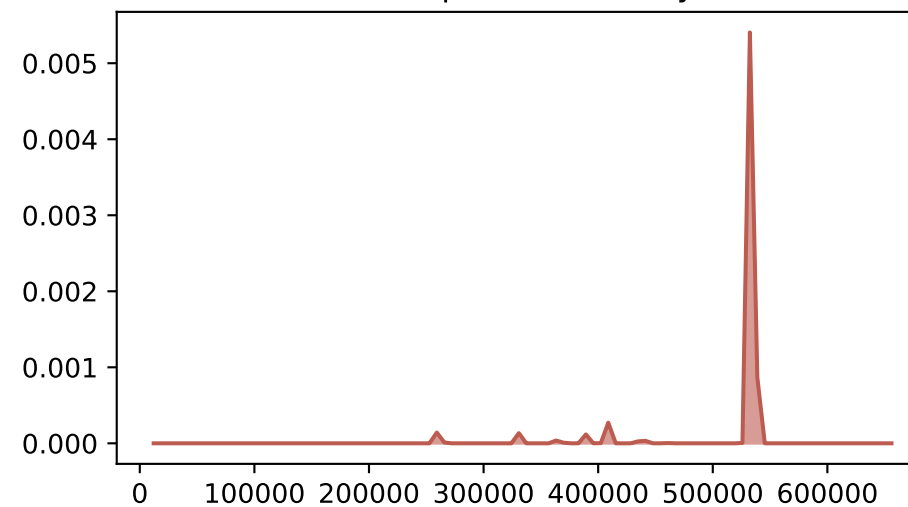
Concentrated urbanity



Regional urbanity



Metropolitan urbanity



Hyper concentrated urbanity

