



PNO_ONLINE_DIRECTORY	
.....	
[LOCATION ID]	
[SITE ID]	
[SITE NO]	
[PROVIDER ID]	
[ANCILLARY ID]	
[MEDICARE NO]	
[NPI]	
[CA LICENSE NUMBER]	
[FACILITY NPI]	
[FACILITY CA LICENSE NUMBER]	
.....	
[ADDRESS1]	
[ADDRESS2]	
[CITY]	
[COUNTY]	
[STATE]	
[ZIP CODE]	
[LONGITUDE]	
[LATITUDE]	

ONSUVCLAC_PROVI_DIR_DR1	
PK [LOCATION ID]	
[ADDRESS1]	
[ADDRESS2]	
[CITY]	
[COUNTY]	
[STATE]	
[ZIP CODE]	

ONSUVCLAC_TRANFORM_DATA_D2	
PK [ADDRESSID]	
[ADDRESS]	
[CITY]	
[COUNTY]	
[STATE]	
[ZIP CODE]	



PNO-R 274_0220	
[NUMBER]	
[PROVIDERNETWORKNAME]	
[USAGEINDICATOR]	
[PROVIDERGROUPNAME]	
[PROVIDERGROUPDBNAME]	
[GROUPNPI]	
[GROUPTAXIDNUMBER]	
[GROUPCONTRACTEFFECTIVEDATE]	
[GROUPCONTRACTEXPIRATIONDATE]	
[GROUPCONTRACTTERMINATIONREASON]	
[GROUPTAXONOMYCODE]	
[SITENAME]	
[SITENPI]	
[SITETAXIDNUMBER]	
.....	
[SITEADDRESSLINE1]	
[SITEADDRESSLINE2]	
[SITECITY]	
[SITESTATE]	
[SITEZIPCODE]	

ONSUVCLAC_274_DR1	
[SITEADDRESSLINE1]	
[SITEADDRESSLINE2]	
[SITECITY]	
[SITESTATE]	
[SITEZIPCODE]	

ONSUVCLAC_TRANFORM_DATA_D2	
PK [ADDRESSID]	
[ADDRESS]	
[CITY]	
[COUNTY]	
[STATE]	
[ZIP CODE]	



ONLINES	
.....	
[LOCATION ID]	
[SITE ID]	
[SITE NO]	
[PROVIDER ID]	
[ANCILLARY ID]	
[MEDICARE NO]	
[NPI]	
[CA LICENSE NUMBER]	
[FACILITY NPI]	
[FACILITY CA LICENSE NUMBER]	
.....	
[ADDRESS1]	
[ADDRESS2]	
[CITY]	
[COUNTY]	
[STATE]	
[ZIP CODE]	
[LONGITUDE]	
[LATITUDE]	

ONSUVCLAC_ONL5_DR1	
[ADDRESS1]	
[ADDRESS2]	
[CITY]	
[COUNTY]	
[STATE]	
[ZIP CODE]	

ONSUVCLAC_TRANFORM_DATA_D3	
PK [ADDRESSID]	
[ADDRESS]	
[CITY]	
[COUNTY]	
[STATE]	
[ZIP CODE]	



PNO_RBO_ALL	
[CIN]	
[SITE_ID]	
[SITE_EFFDATE]	
[SITE_TERMDATE]	
[RESP_PTY]	
[SEX]	
[ENR_EFFDATE]	
[ENR_TERMDATE]	
[RATECODE]	
[PLANID]	
[PLAN]	
[RESP_PARTY_ADD]	
[RESP_PTY_CITY]	
[RESP_PTY_STATE]	
[RESP_PTY_COUNTY]	
[RESP_ZIP]	
[MEMBER_ETHNICITY]	
[MEMBER_LANGUAGE]	
[MEMBER_DOB]	
[MEMBER_AGE]	
[AS_OF_DATE]	
[MPCP_ASSIGNMENT_EFFDATE]	
[MPCP_ASSIGNMENT_TERMDATE]	
[PHONE]	

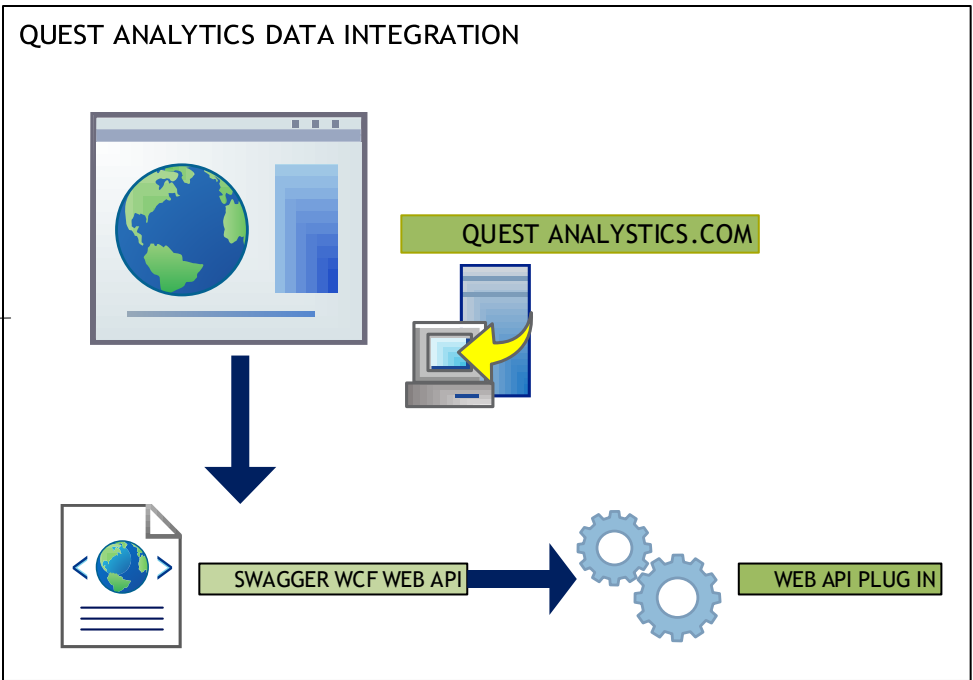
ONSUVCLAC_RBO_ALL_DR1	
[RESP_PARTY_ADD]	
[RESP_PTY_CITY]	
[RESP_PTY_STATE]	
[RESP_PTY_COUNTY]	
[RESP_ZIP]	

ONSUVCLAC_TRANFORM_DATA_D4	
PK [ADDRESSID]	
[ADDRESS]	
[CITY]	
[COUNTY]	
[STATE]	
[ZIP CODE]	



ONSUVCLAC_TRANFORM_DATA_D5	
PK [ADDRESSID]	
[ADDRESS]	
[CITY]	
[COUNTY]	
[STATE]	
[ZIP CODE]	
[ENTITY]	
[MASTER_UPDATE_DATE]	

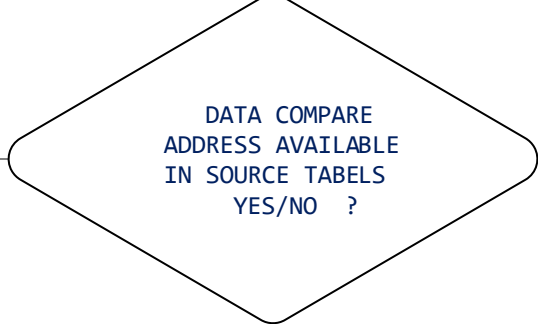
OUTBOUND XML - REQUEST API	
OUTBOUND XML FILE	
ONSUVCLAC_OUTBOUND_FILE	
PK [ADDRESSID]	
[ADDRESS]	
[CITY]	
[COUNTY]	
[STATE]	
[ZIP CODE]	



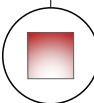
This is the Final Dynamic Append
Master Address Table

PNO_MASTER_ADDRESS	
[ADDRESS]	
[CITY]	
[ZIP]	
[ENTITY]	
[MASTER_UPDATE_DATE]	
[LATITUDE]	
[GEOINFO]	
[Q ADDRESS]	
[Q CITY]	
[Q STATE]	
[Q ZIP]	
[STANDARDZIP4]	
[COUNTYSSA]	
[Q COUNTY]	

NO



YES



This is the Initial Load Table

ONSUVCLAC_MASTER_ADDRESS	
PK [ADDRESSID]	
[ADDRESS]	
[CITY]	
[ZIP]	
[ENTITY]	
[MASTER_UPDATE_DATE]	
[LATITUDE]	
[GEOINFO]	
[Q ADDRESS]	
[Q CITY]	
[Q STATE]	
[Q ZIP]	
[STANDARDZIP4]	
[COUNTYSSA]	
[Q COUNTY]	

INBOUND XML - RESPONSE API	
OUTBOUND XML FILE	
ONSUVCLAC_OUTBOUND_FILE	
PK [ADDRESSID]	
[ADDRESS]	
[CITY]	
[ZIP]	
[ENTITY]	
[MASTER_UPDATE_DATE]	
[LATITUDE]	
[LONGITUDE]	
[GEOINFO]	
[Q ADDRESS]	
[Q CITY]	
[Q STATE]	
[Q ZIP]	
[STANDARDZIP4]	
[COUNTYSSA]	
[Q COUNTY]	