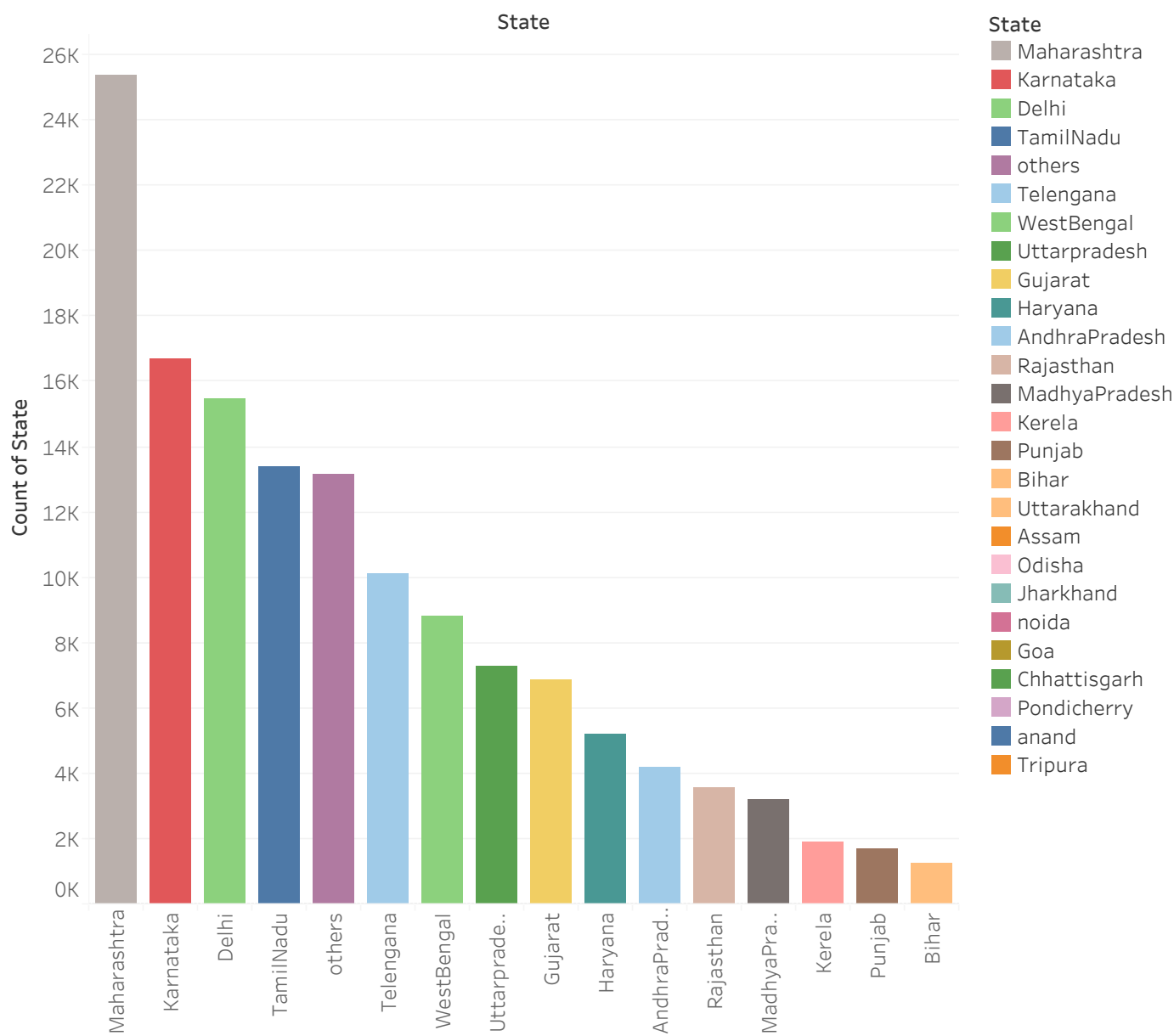
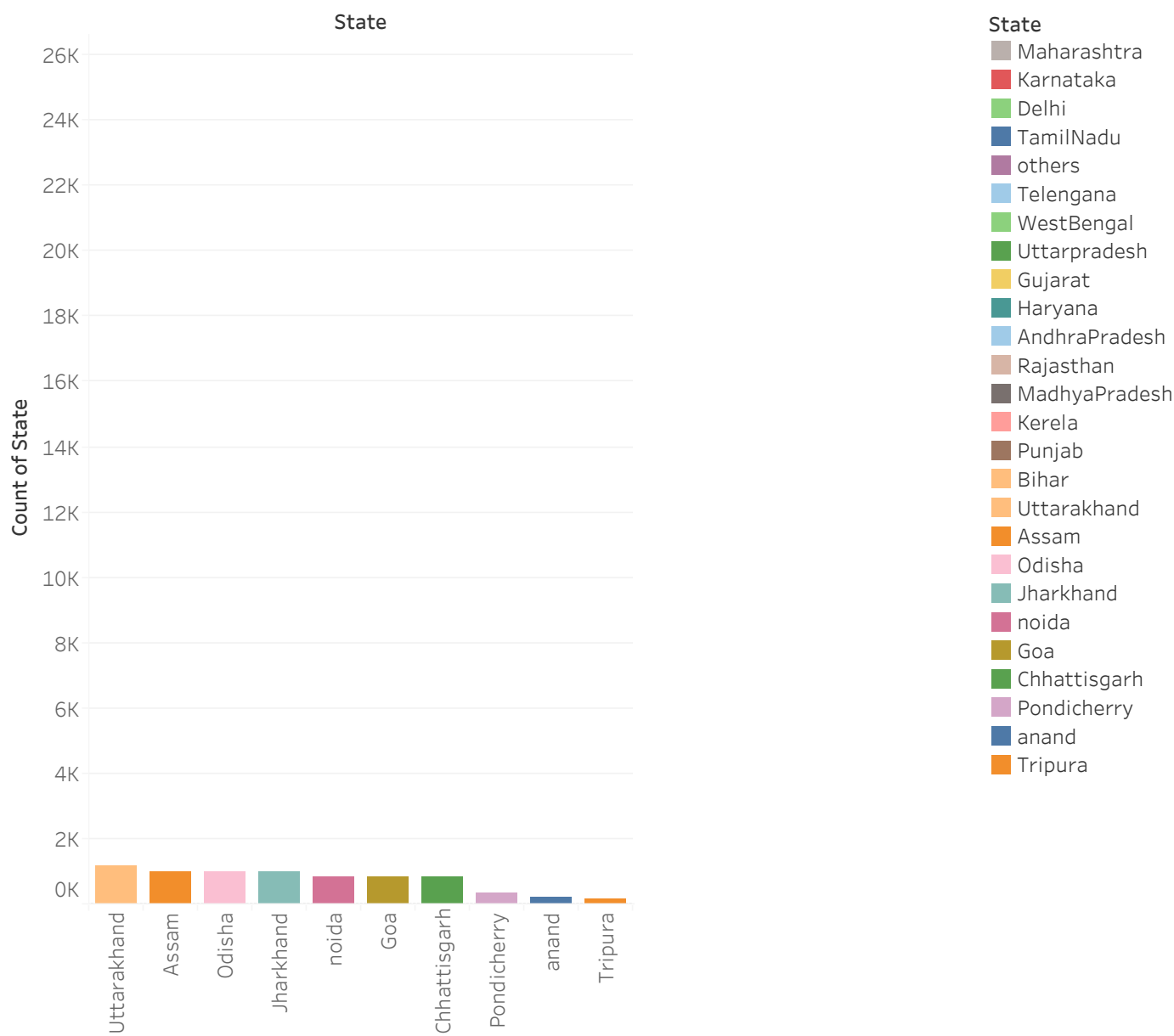


Bar graph

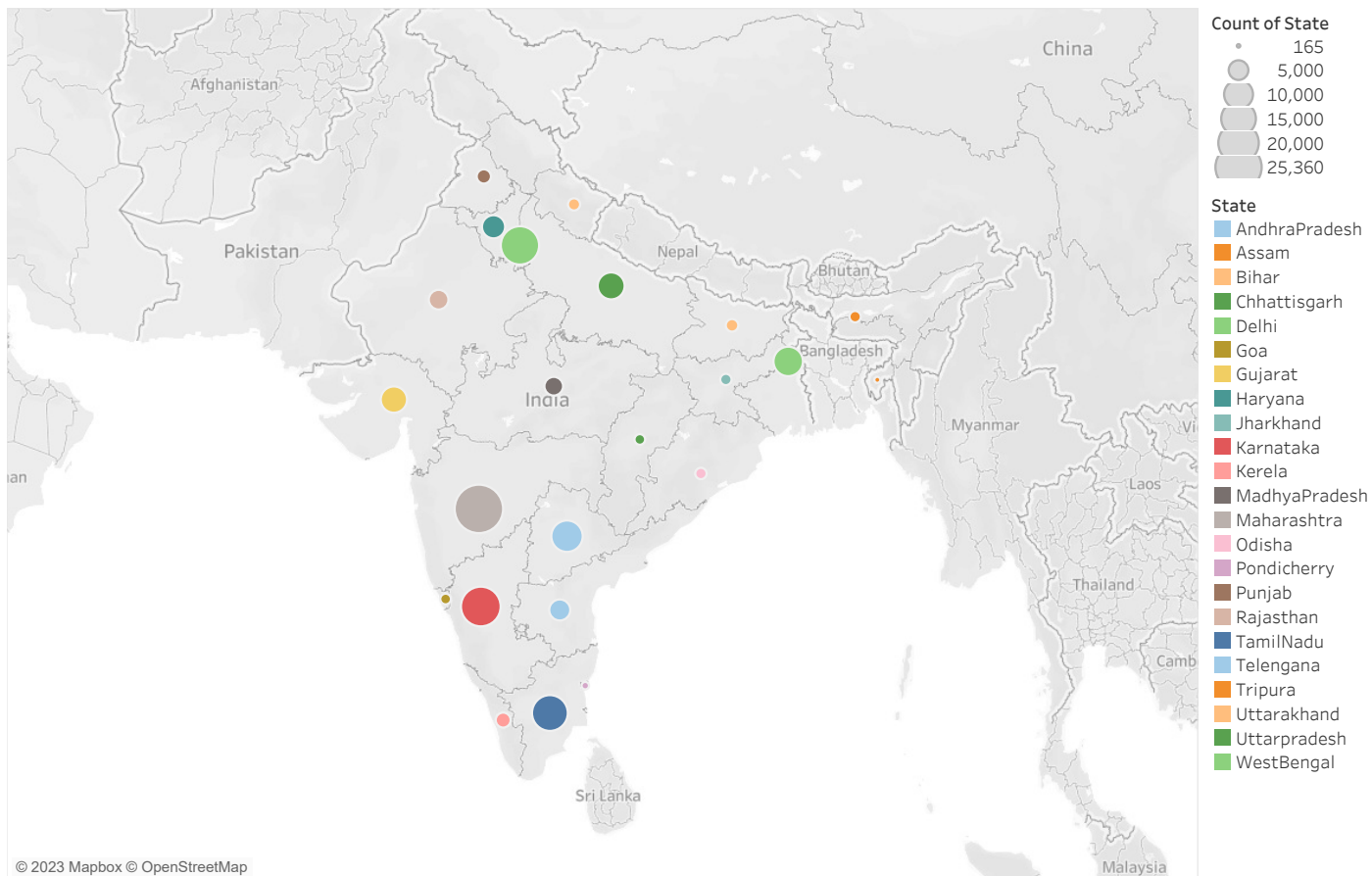


Count of State for each State. Color shows details about State. Details are shown for State.

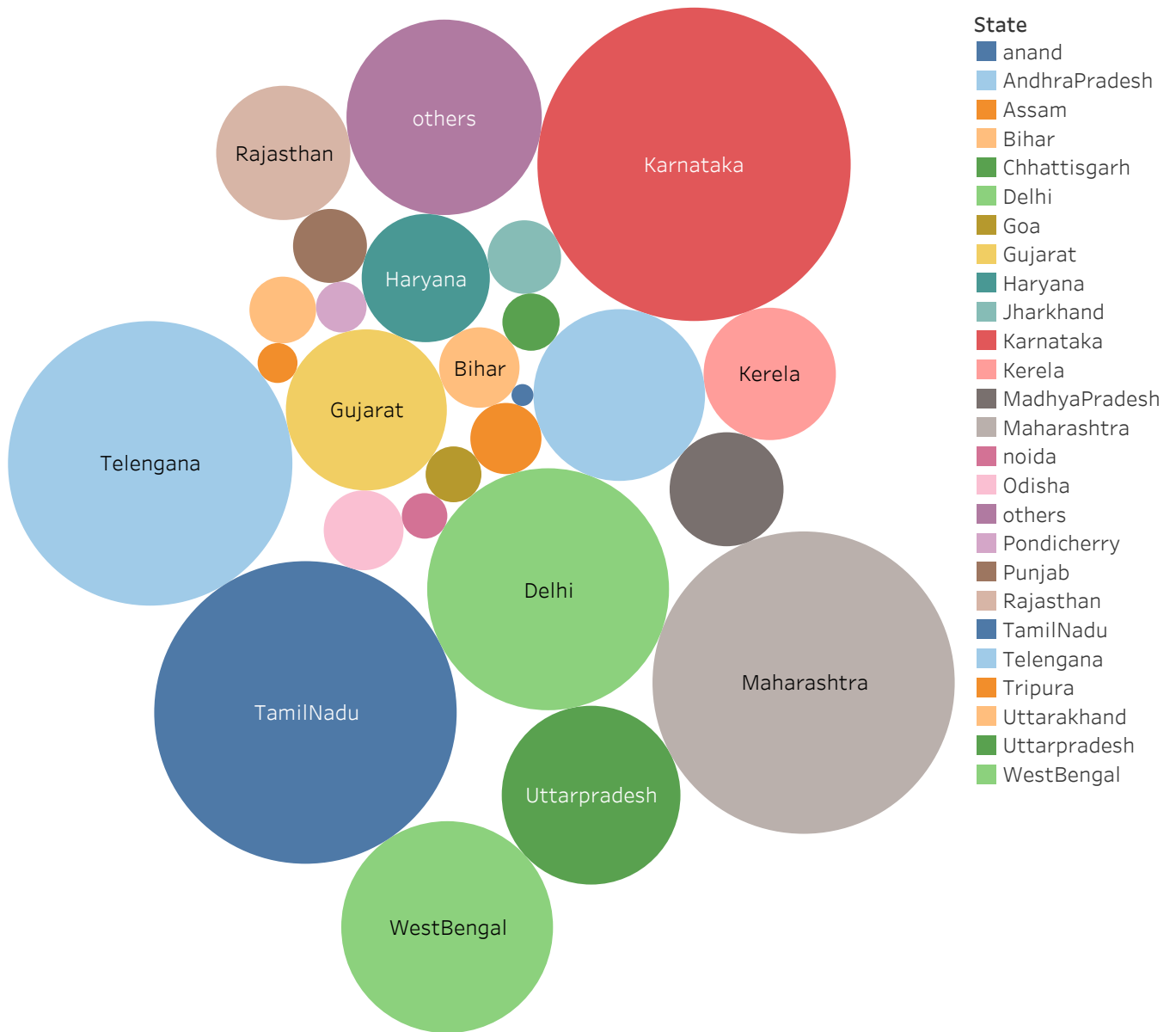
Bar graph



Count of State for each State. Color shows details about State. Details are shown for State.



Map based on Longitude (generated) and Latitude (generated). Color shows details about State. Size shows count of State. The view is filtered on State, Latitude (generated) and Longitude (generated). The State filter keeps 26 of 26 members. The Latitude (generated) filter keeps non-Null values only. The Longitude (generated) filter keeps non-Null values only.



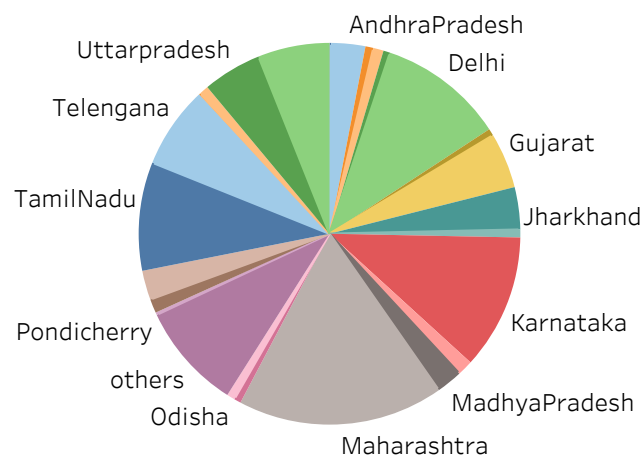
State. Color shows details about State. Size shows sum of Rating Count. The marks are labeled by State.



State. Color shows details about State. Size shows sum of Rating Count. The marks are labeled by State.

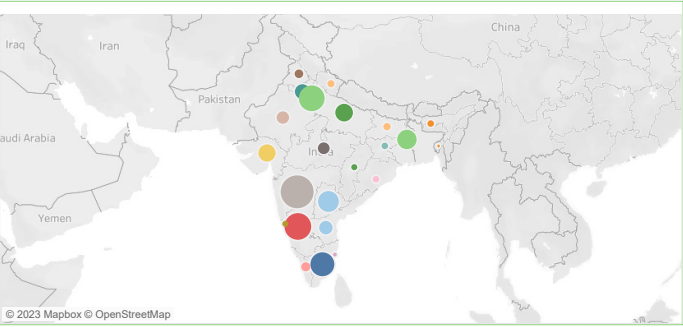
Count of State

1,45,500



- State
- anand
  - AndhraPradesh
  - Assam
  - Bihar
  - Chhattisgarh
  - Delhi
  - Goa
  - Gujarat
  - Haryana
  - Jharkhand
  - Karnataka
  - Kerela
  - MadhyaPradesh
  - Maharashtra
  - noida
  - Odisha
  - others
  - Pondicherry
  - Punjab
  - Rajasthan
  - TamilNadu
  - Telengana
  - Tripura
  - Uttarakhand
  - Uttarpradesh
  - WestBengal

State. Color shows details about State. Size shows count of State. The marks are labeled by State.



Bar graph

