

Flight Simulation Summary

Aircraft: CJ1 | Config: Flatwing
Route: KSZT -> KSAN | Distance: 934.4 NM | Bearing: 182.0 deg
ISA Dev: +10 deg C | Winds/Temps: No Wind

Results Summary

Flatwing

Total Distance (NM): 931.0

Total Time (min): 162.0

Total Fuel Burned (lb): 1,915

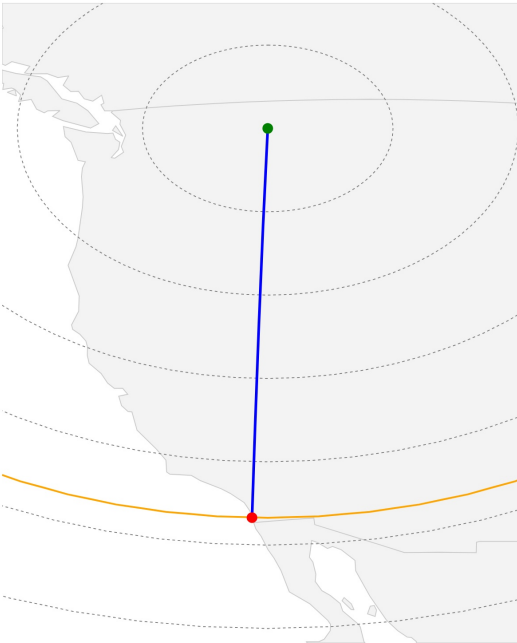
Fuel Remaining (lb): 1,424

Cruise TAS (kts): 434

First Level-Off Alt (ft): 38,742

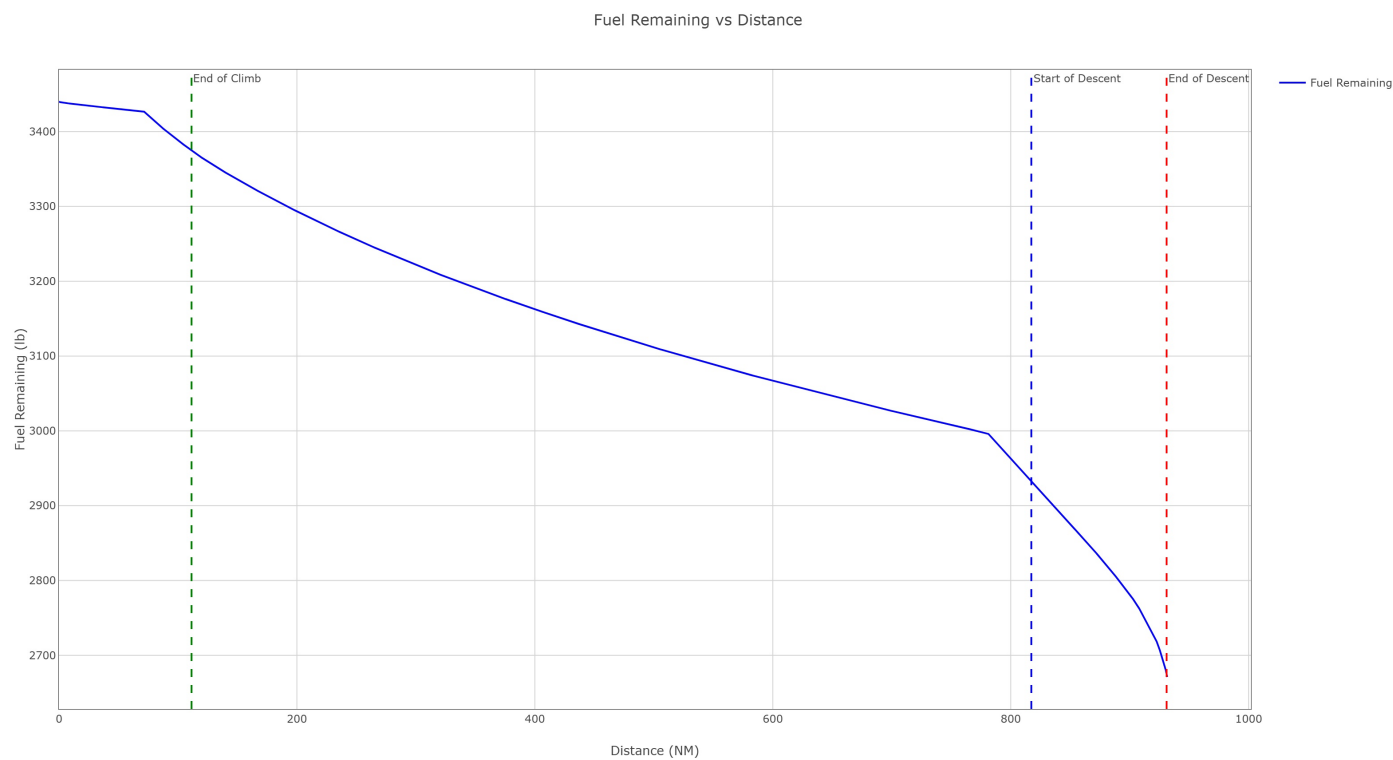
Route Map

Flight Route

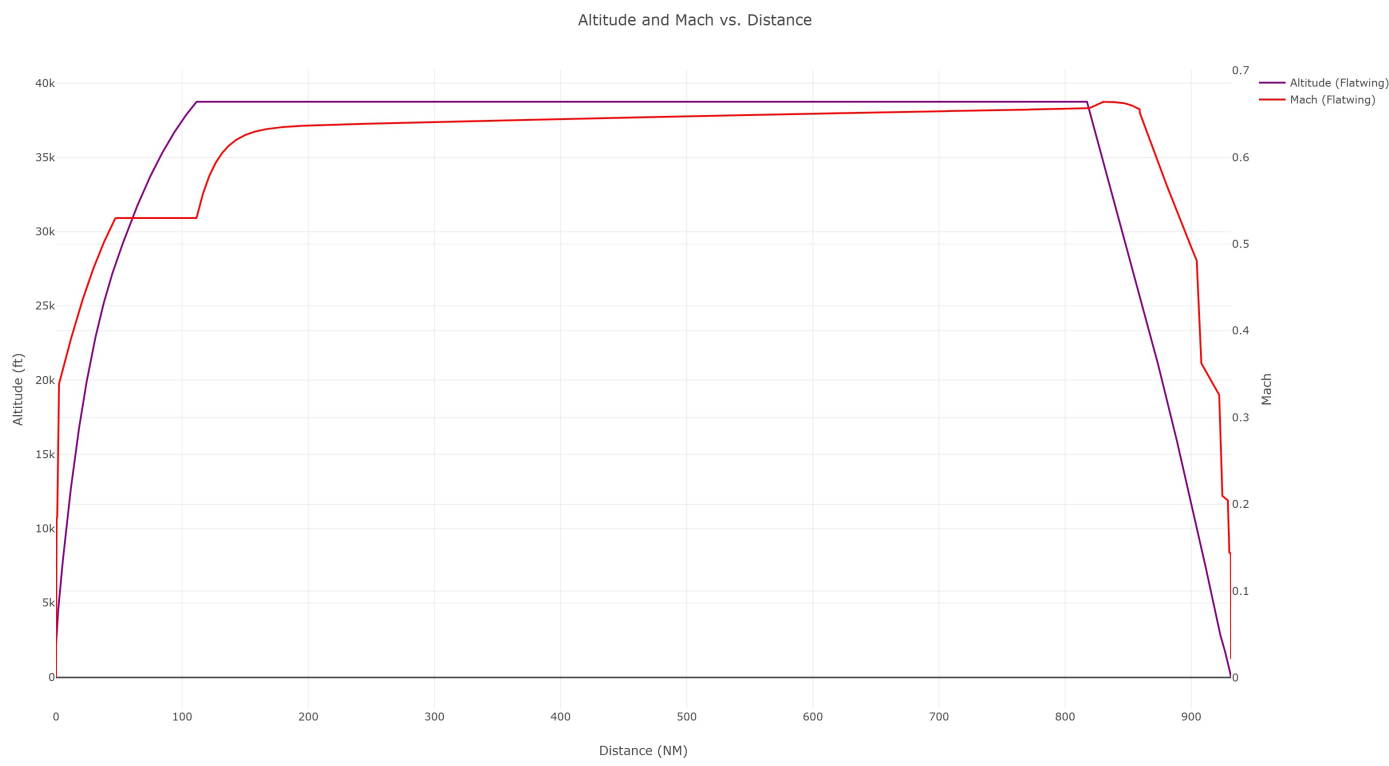


- Destination: 934.4 NM
- Route
- Departure
- Arrival

Fuel Remaining vs Distance



Altitude and Mach vs Distance



Altitude, TAS and IAS vs Distance

