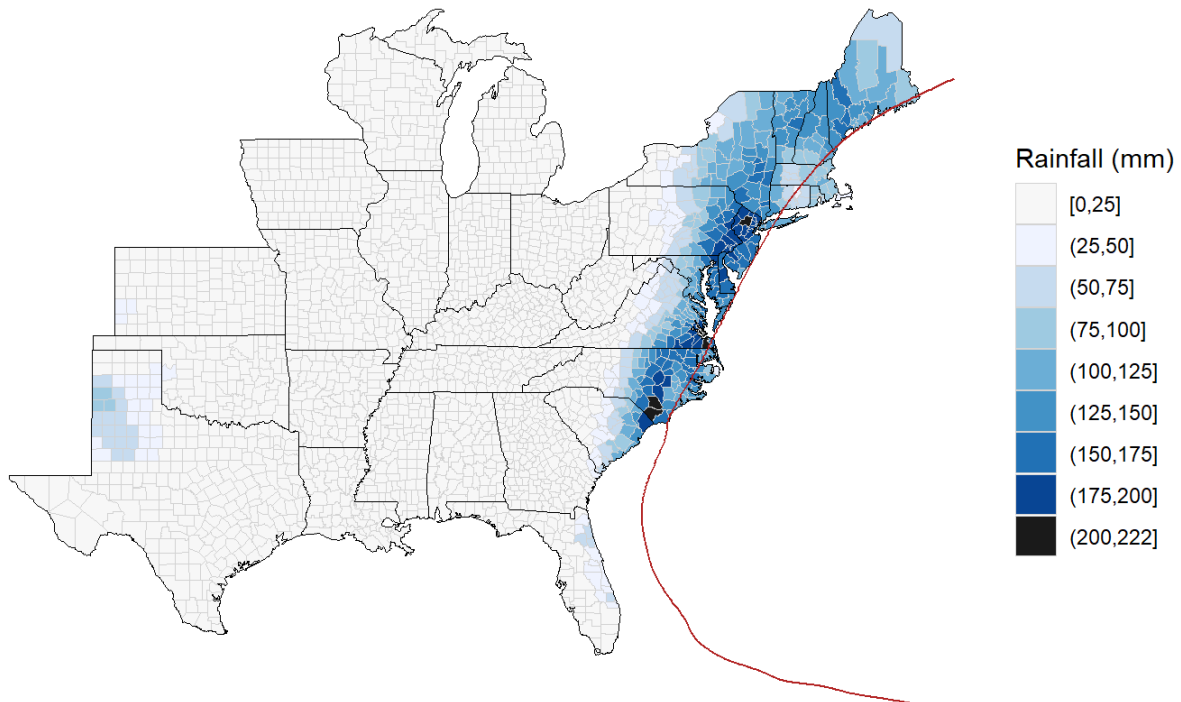


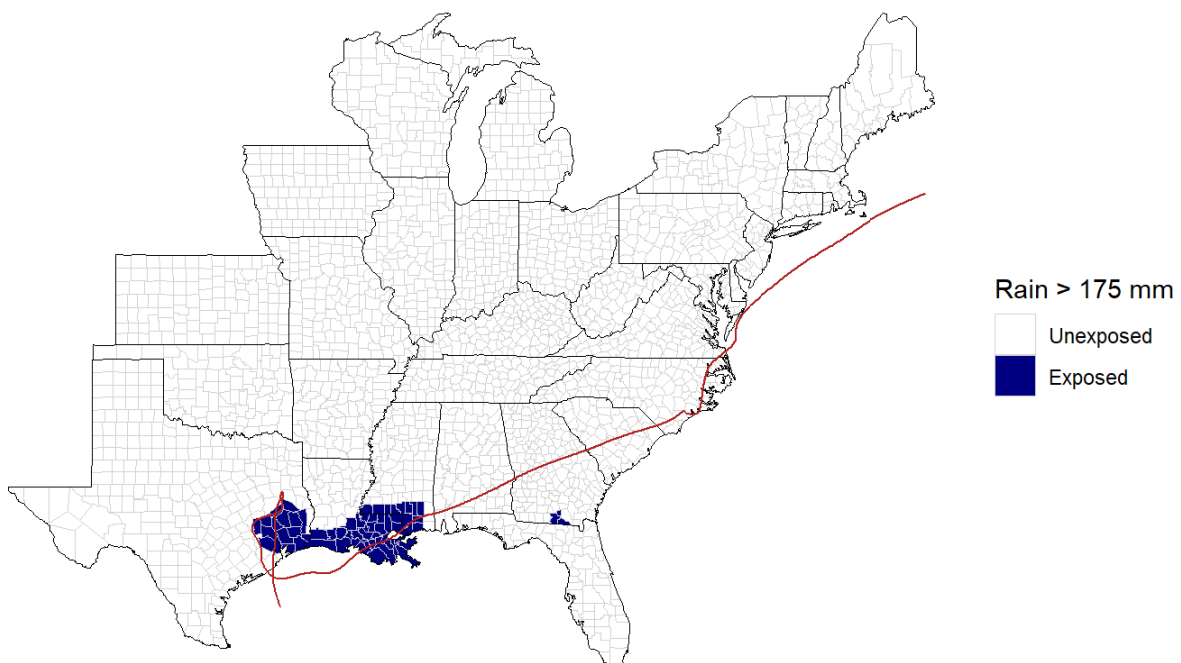
Mapping

Example plot of Floyd-1999 and Allison-2001

Floyd-1999

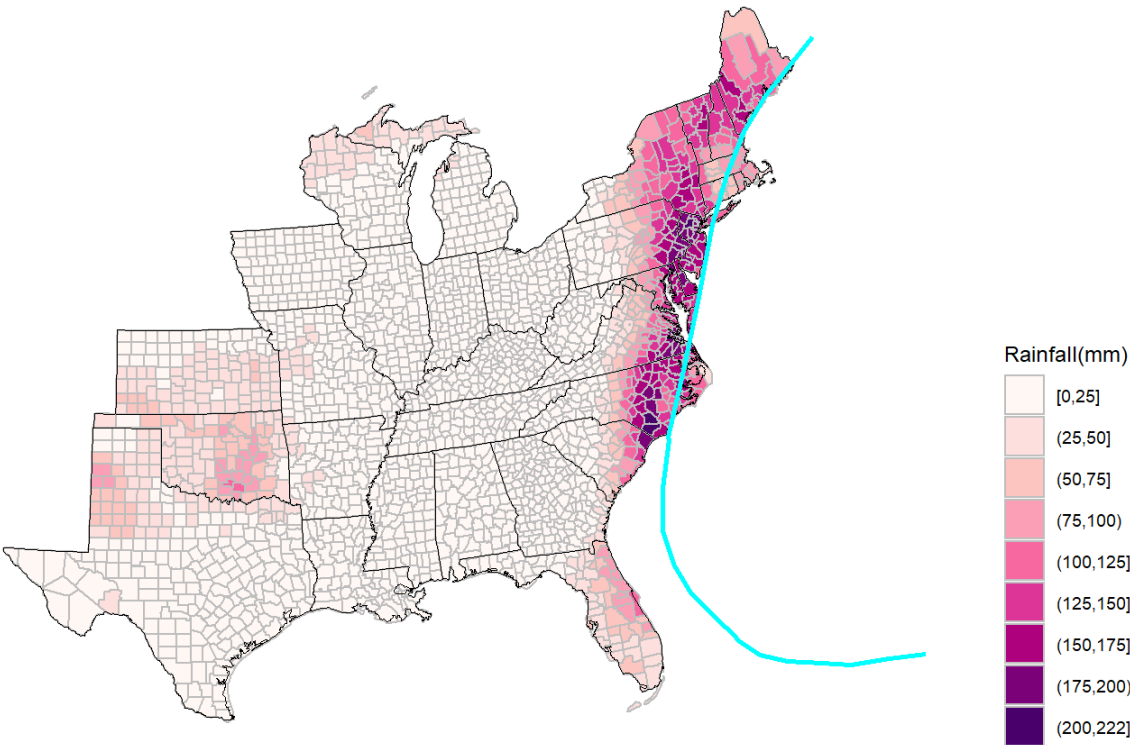


Allison-2001



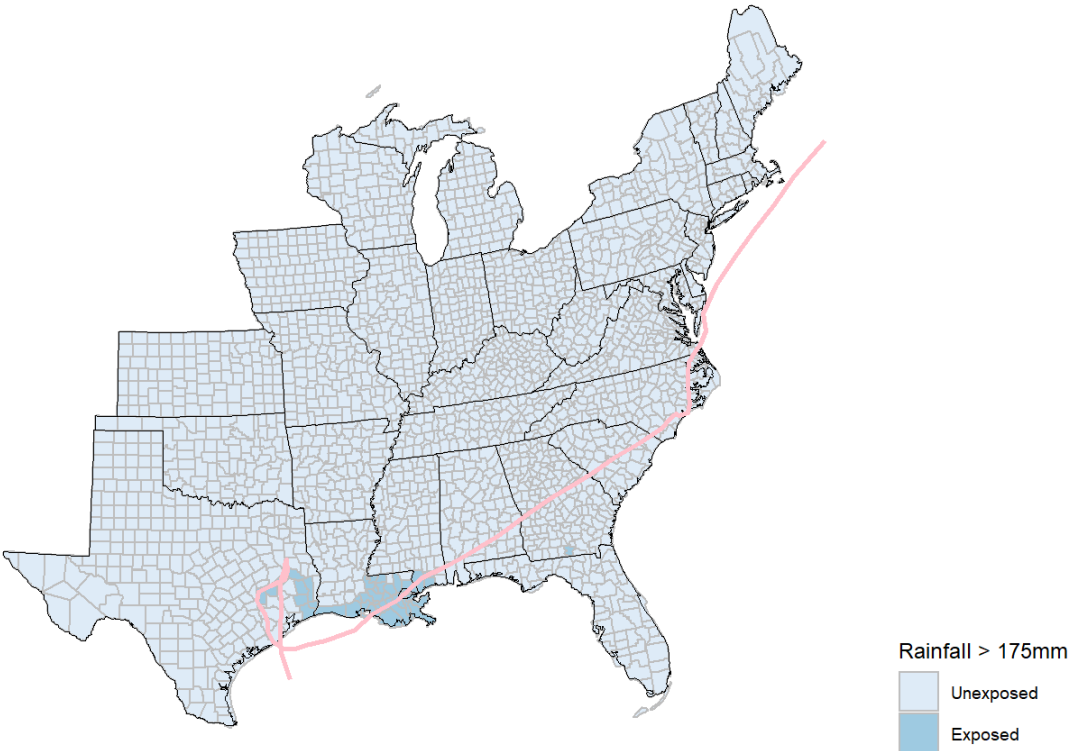
Usmap Floyd-1999(plot-11)

Floyd-1999



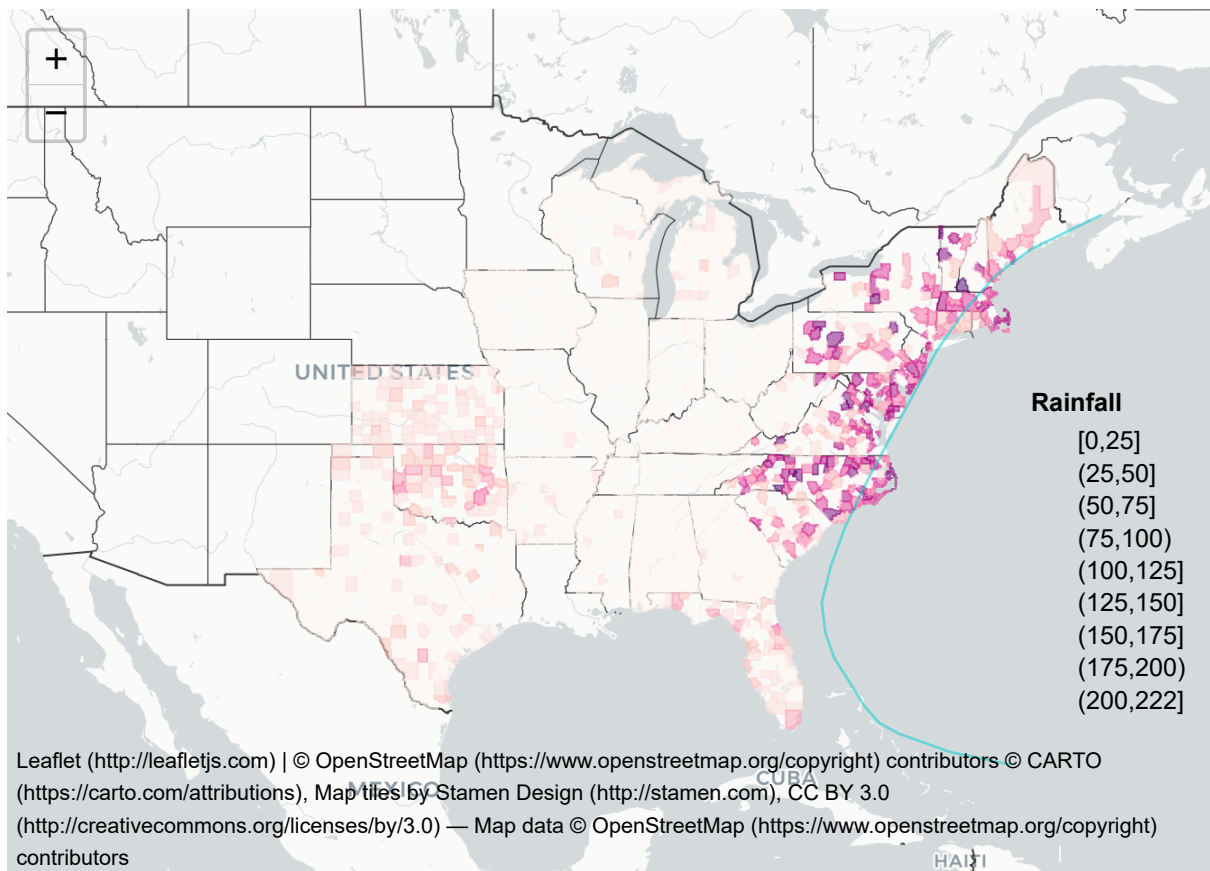
Usmap Allison-2001(plot-21)

Allison-2001



Leaflet Floyd-1999(plot-12)

```
## OGR data source with driver: ESRI Shapefile
## Source: "E:\MA615\Maps\Individual\Mapping_Assignment\gadm36_USA_shp", layer: "gadm36_USA_2"
## with 3148 features
## It has 13 fields
```



Leaflet Allison-2001(plot-22)

