
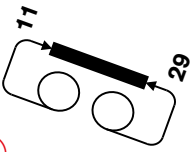
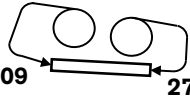
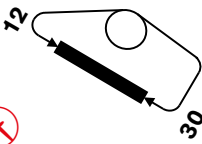
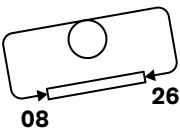

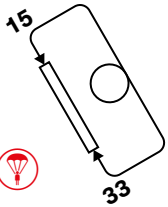
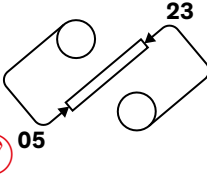

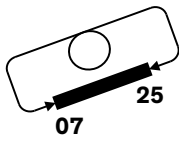
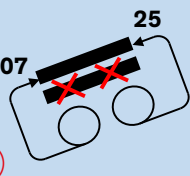

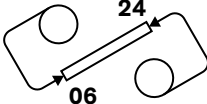




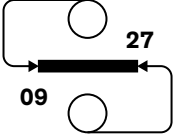

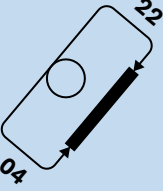


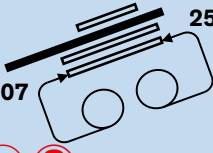


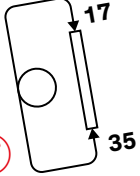


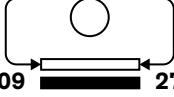

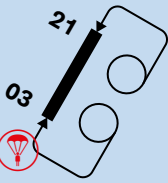


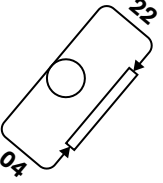
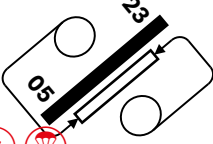


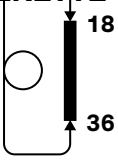
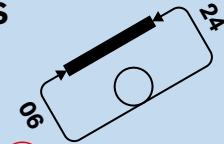
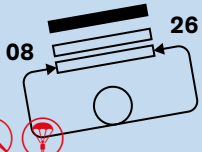
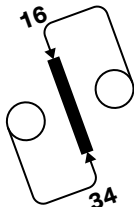
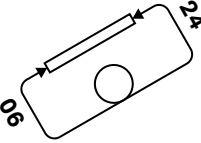
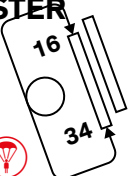
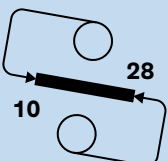
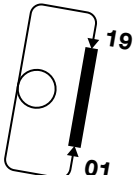
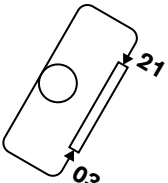
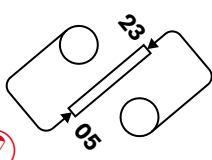

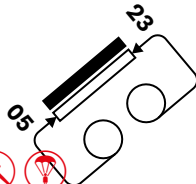
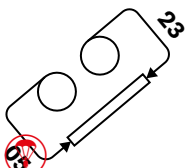
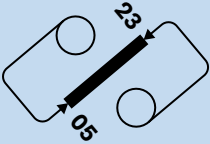
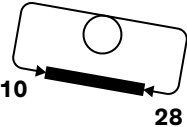
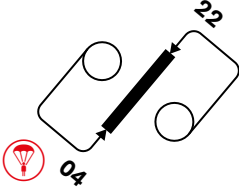
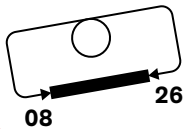
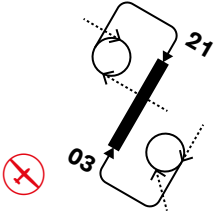
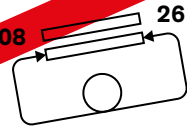
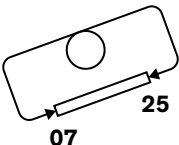

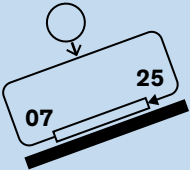
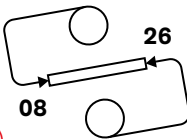
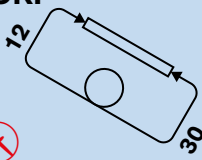
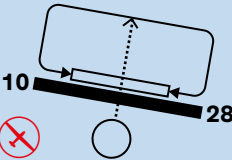
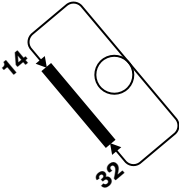
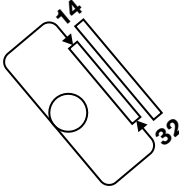

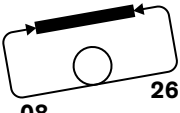

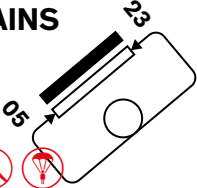
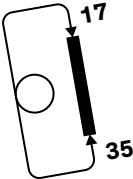


<p>ALPNACH 440M MSL 046° 56.630N / 008° 17.050E</p> <p>134.130 INFO 128.475 TWR</p> 	<p>AMBRI 988 MSL 046° 30.783N / 008° 41.367E</p> <p>118.530 AD</p> 
<p>AMLIKON 417M MSL 047° 34.450N / 009° 02.850E</p> <p>120.130 AD</p> 	<p>BAD RAGAZ 493M MSL 047° 00.900N / 009° 28.917E</p> <p>123.505 AD</p> 
<p>BELLECHASSE 433M MSL 046° 58.767N / 007° 07.950E</p> <p>122.380 AD</p> 	<p>BERN-BELP 510M MSL 046° 54.733N / 007° 29.950E</p> <p>125.130 ATIS 121.025 TWR 123.405 GLD</p> 
<p>BEX 400M MSL 046° 15.500N / 006° 59.183E</p> <p>122.155 AD</p> 	<p>BIEL-KAPPELEN 438 MSL 047° 05.350N / 007° 17.400E</p> <p>123.155 AD</p> 
<p>BIRRFELD 396M MSL 047° 26.600N / 008° 14.033E</p> <p>123.555 AD 119.830 GLD</p> 	<p>BRESSAUCOURT 568M MSL 047° 23.550N / 007° 01.733E</p> <p>122.055 AD</p> 
<p>BUOCHS 450M MSL 046° 58.467N / 008° 23.817E</p> <p>134.130 INFO 119.625 TWR</p> 	<p>BUTTWIL 723M MSL 047° 15.883N / 008° 18.150E</p> <p>122.155 AD</p> 

<p>COURTELARY 685M MSL 047° 11.017N / 007° 05.450E</p>  <p>124.605 AD</p>  	<p>DITTINGEN 536 MSL 047° 26.317N / 007° 29.483E</p>  <p>118.180 AD</p> 
<p>ECUVILLENS 700M MSL 046° 45.300N / 007° 4.567E</p>  <p>120.630 AD</p> 	<p>EMMEN 427M MSL 047° 05.530N / 005° 18.280E</p>  <p>134.130 INFO 120.425 TWR</p>
<p>FRICKTAL-SCHUPFART 545M MSL 047° 30.530N / 007° 57.000E</p>  <p>119.555 AD</p> 	<p>GRENCHE 430M MSL 047° 10.880N / 007° 24.980E</p>  <p>121.100 ATIS 120.100 TWR 127.575 GLD</p>  
<p>GRUYÈRES 688M MSL 046° 35.650N / 007° 05.670E</p>  <p>124.680 AD</p>  	<p>HAUSEN A/A 590 MSL 047° 14.320N / 008° 30.930E</p>  <p>130.755 AD</p> 
<p>KÄGISWIL 465M MSL 046° 54.450N / 008° 15.200E</p>  <p>134.130 INFO 128.475 TWR</p>  	<p>LA CÔTE 412M MSL 046° 24.383N / 006° 15.483E</p>  <p>123.655 AD</p>
<p>LANGENTHAL 480M MSL 047° 10.970N / 007° 44.480E</p>  <p>119.405 AD</p>  	<p>LAUSANNE-LA BLÉCHERETTE 623M MSL 046° 32.720N / 006° 37.000E</p>  <p>118.830 INFO 123.205 AD</p>

<p>LES EPLATURES 1026M MSL 047° 05.050N / 006° 47.620E</p> <p>118.125 TWR</p> 	<p>LOCARNO 198 MSL 046° 09.650N / 008° 52.720E</p> <p>133.455 ATIS 134.825 TWR 122.480 GLD</p> 
<p>LODRINO 259M MSL 046° 17.420N / 008° 59.520E</p> <p>119.625 AD</p> 	<p>LOMMIS 469M MSL 047° 31.470N / 009° 00.180E</p> <p>119.305 AD</p> 
<p>LUZERN-BEROMÜNSTER 654M MSL 047° 11.400N / 008° 12.280E</p> <p>122.455 AD</p> 	<p>MEIRINGEN 577M MSL 046° 44.530N / 008° 06.530E</p> <p>130.150 TWR</p> 
<p>MOLLIS 447M MSL 047° 04.720N / 009° 03.900E</p> <p>134.830 AD</p> 	<p>MONTRICHER 664 MSL 046° 35.420N / 006° 24.030E</p> <p>133.205 AD</p> 
<p>MÔTIERS 732M MSL 046° 55.000N / 006° 36.900E</p> <p>126.655 AD</p> 	<p>MÜNSTER 1328M MSL 046° 28.820N / 008° 15.800E</p> <p>122.080 AD</p> 
<p>NEUCHÂTEL 435M MSL 046° 57.450N / 006° 51.880E</p> <p>123.605 AD</p> 	<p>OLTEN 416M MSL 047° 20.670N / 007° 53.370E</p> <p>118.780 AD</p> 

<p>PAYERNE 445M MSL 046° 50.600N / 006° 54.900E</p> <p>128.675 TWR</p> 	<p>RARON 636 MSL 046° 18.270N / 007° 49.300E</p> <p>129.880 AD</p> 
<p>REICHENBACH 723M MSL 046° 36.820N / 007° 40.670E</p> <p>127.705 AD</p> 	<p>SAANEN 1008M MSL 046° 29.180N / 007° 14.920E</p> <p>119.430 AD</p> 
<p>SAMEDAN 1707M MSL 046° 32.067N / 009° 53.033E</p> <p>136.600 ATIS 135.325 AFIS</p> 	<p>SAN VITTORE 265M MSL 046° 14.028N / 009° 05.655E</p> <p>122.075 ATIS</p> 
<p>SCHAFFHAUSEN 463M MSL 047° 41.430N / 008° 31.620E</p> <p>121.055 AD</p> 	<p>SCHÄNIS 416 MSL 045° 55.850N / 006° 06.383E</p> <p>120.605 AD</p> 
<p>SION 482M MSL 047° 10.300N / 009° 02.370E</p> <p>130.630 ATIS 118.275 TWR 123.680 GLD</p> 	<p>SITTERDORF 506M MSL 047° 30.530N / 009° 15.770E</p> <p>118.355 AD</p> 
<p>SPECK-FEHRALTORF 536M MSL 047° 22.580N / 008° 45.450E</p> <p>120.355 AD</p> 	<p>ST. GALLEN-ALTENRHEIN 398M MSL 047° 29.100N / 009° 33.720E</p> <p>123.780 ATIS 135.430 TWR 120.180 GLD</p> 

<p>ST. STEPHAN 1007M MSL 046° 29.920N / 007° 24.780E</p> <p>120.055 AD</p> 	<p>THUN 560M MSL 046° 45.380N / 007° 36.030E</p> <p>123.255 GLD</p> 
<p>TRIENGEN 486M MSL 047° 13.600N / 008° 04.680E</p> <p>124.530 AD</p> 	<p>WANGEN-LACHEN 407M MSL 047° 12.280N / 008° 52.050E</p> <p>123.205 AD</p> 
<p>WINTERTHUR 457M MSL 047° 30.900N / 008° 46.320E</p> <p>134.980 AD</p> 	<p>YVERDON-LES-BAINS 433M MSL 046° 45.720N / 006° 36.800E</p> <p>131.130 AD</p> 
<p>ZWEISIMMEN 933M MSL 046° 33.180N / 007° 22.370E</p> <p>121.230 AD</p> 	<p>BALE-MULHOUSE 270M MSL 047° 35.231N / 007° 31.421E</p> <p>134.680 FIS TMA T1-T3 130.900 INFO</p>
<p>GENEVA 430M MSL 046° 14.269N / 006° 6.487E</p> <p>124.755 GLD ATIS 119.175 ALPS RADAR 126.350 INFO</p>	<p>ZURICH 432M MSL 047° 27.564N / 008° 32.558E</p> <p>120.880 GLD INFO 119.225 ALPS RADAR 124.700 INFO</p>

AD	Aerodrome
GLD	Glider Activity
MIL	Military Aerodrome
CIV	Civile Aerodrome

PPR	Prior Permission Required
R	Restricted (CLSD to visiting ACFT)

ATIS	Automatic Terminal Information Service
AFIS	Aerodrome Flight Information Service
TWR	Tower (Aerodrome Control)
INFO	Information

MSL	Mean Sea Level
-----	----------------

Nicht aufgeführte Flugplätze:
Dübendorf (MIL)

Quellen:
VFR Manual Switzerland 2024-04-18, AD INFO
RADIO FACILITY INDEX, COM 2-APP 1, 04/18 APR 24
ABBREVIATIONS, VFR GEN 2-1
OpenAIP (7. Jan. 2023)

Flugplatzdaten Segelflug CH
Release: 1.24
2024-04-18

