

Forest Park Southeast, Central West End, Botanical Heights,

Monthly Crime Report: March 2022

Washington University Medical Center

History of Crime Reporting

- ▶ Since the 1929 the Uniform Crime Report (UCR) has used a Summary Reporting System (SRS) to collect monthly counts of the number of crimes
- ▶ In 1982 the Bureau of Justice Statistics and the FBI sponsored a study with the objective of revising the existing form of reporting crime. Through this, the National Incident Based Reporting System (NIBRS) was created
- ▶ The FBI UCR Program transitioned to a NIBRS only data collection by January 1, 2021. Other states have followed suit and SLMPD has been working to make this same transition

NIBRS vs SRS

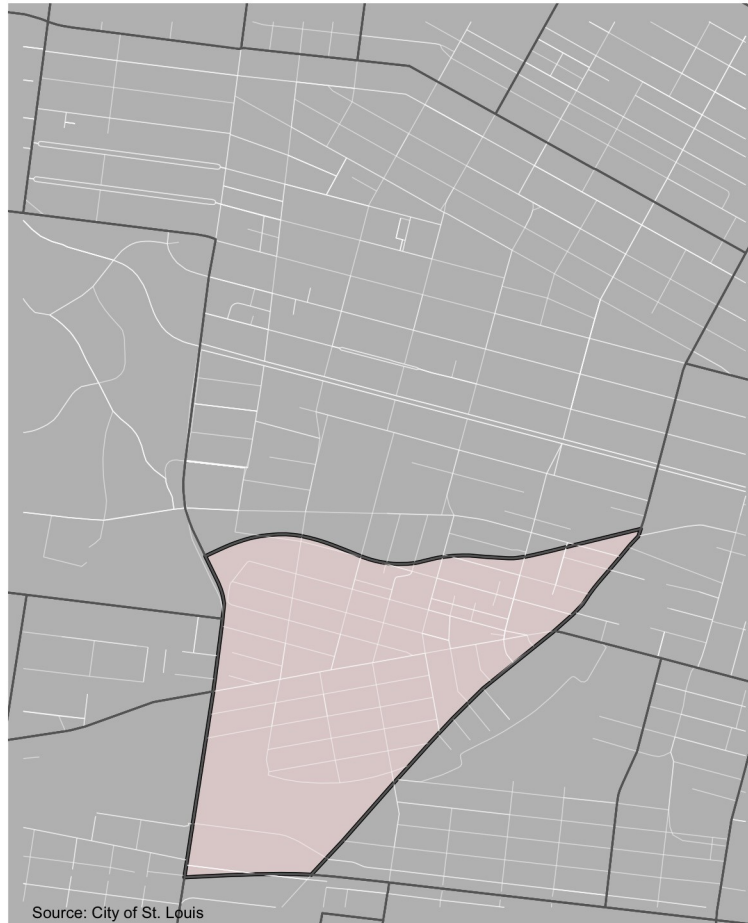
- ▶ NIBRS captures details on each single crime incident—as well as on separate offenses within the same incident—including information on victims, known offenders, relationships between victims and offenders, arrestees, and property involved in crimes
- ▶ Standardizes crime reporting across all local, state, and tribal law enforcement agencies
- ▶ SRS only counted the most serious offense (i.e. if a murder and robbery occurred, only the murder is counted) while NIBRS counts up to 10 crimes per incident
- ▶ Current NIBRS reporting are not directly comparable to the previous UCR “hierarchy” numbers. With this change, you will likely see increases in crime statistics. This increase does not mean that crime is necessarily increasing, but rather that crime is being reported in a non-hierarchical format, with more detail and counting each individual crime

NIBRS and SLMPD

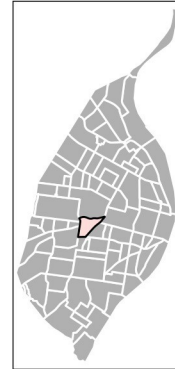
- ▶ Unforeseen technology delays and the incompatibility in comparing crime (NIRBS V. UCR) has caused delays in making the crime information available
- ▶ The City of St Louis Information Technology Division (I.T.) has created a series of internal 2021 NIBRS reports
- ▶ Because of this transition information is limited to counts of each crime by neighborhood

Core Neighborhoods

Forest Park Southeast



Source: City of St. Louis



Forest Park Southeast: Month Summary Notes

- ▶ **63 total crimes in March 2022**
- ▶ **232% change** compared to March 2021 (19 total crimes)
 - ▶ **10 crime(s) against persons** in March 2022
 - ▶ **900% change** compared to March 2021 (1 crimes against persons)
 - ▶ **5 crime(s) against society** in March 2022
 - ▶ **400% change** compared to March 2021 (1 crimes against society)
 - ▶ **38 crime(s) against property** in March 2022
 - ▶ **171% change** compared to March 2021 (14 crimes against property)
 - ▶ **10 unspecified crime(s)** in March 2022
 - ▶ **233% change** compared to March 2021 (3 unspecified crimes)

Forest Park Southeast: Year to Date Summary Notes

- ▶ **156 total crimes in 2022**
- ▶ **-4% change** compared to this time in 2021 (163 total crimes)
 - ▶ **16 crime(s) against persons** in 2022
 - ▶ **167% change** compared to this time in 2021 (6 crimes against persons)
 - ▶ **8 crime(s) against society** in 2022
 - ▶ **33% change** compared to this time in 2021 (6 crimes against society)
 - ▶ **110 crime(s) against property** in 2022
 - ▶ **-20% change** compared to this time in 2021 (138 crimes against property)
 - ▶ **22 unspecified crime(s)** in 2022
 - ▶ **69% change** compared to this time in 2021 (6 unspecified crimes)

Forest Park Southeast

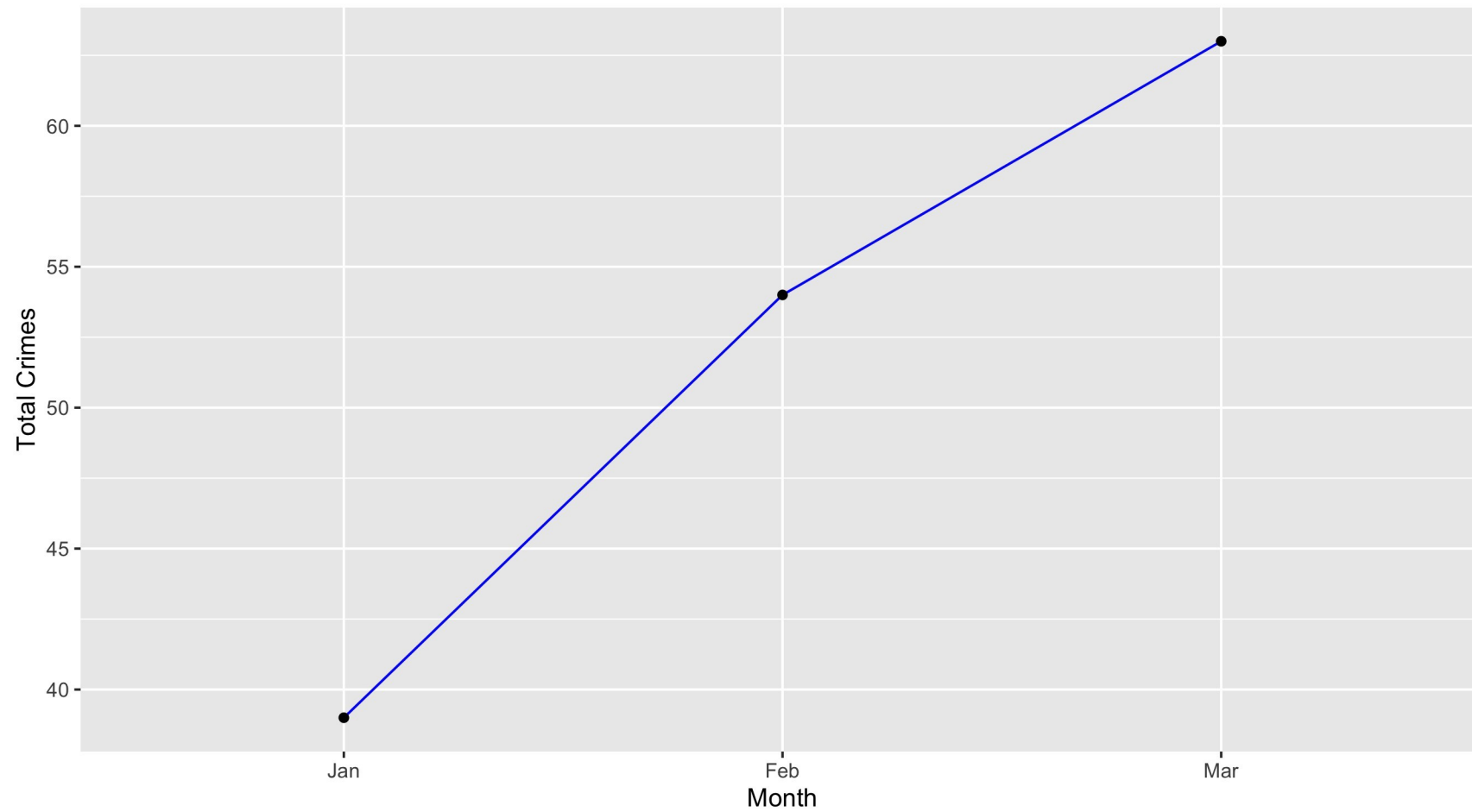
2022

Type of Crime	Jan	Feb	Mar	Total
Person	3	3	10	16
Property	29	43	38	110
Society	1	2	5	8
Unspecified	6	6	10	22
Total	39	54	63	156

2021

Type of Crime	Jan	Feb	Mar	Total
Person	4	1	1	6
Property	35	89	14	138
Society	5	0	1	6
Unspecified	9	1	3	13
Total	53	91	19	163

Forest Park Southeast



Forest Park Southeast: Property Crimes

Crime	Jan	Feb	Mar	Total
Robbery	0	0	0	0
Arson	0	0	0	0
Extortion/Blackmail	0	0	0	0
Burglary/Breaking and Entering	0	1	1	2
Pocket-picking	0	0	0	0
Purse-snatching	0	0	0	0
Shoplifting	1	0	0	1
Theft From Building	3	2	1	6
Theft From Coin-Operated Machine or Device	0	0	0	0
Theft From MV	7	12	14	33
Theft From MV Parts/Accessories	2	2	3	7
All Other Larceny	1	3	2	6
MV Theft	4	3	1	8
Counterfeiting/Forgery	0	0	0	0
False Pretense/Swindle/Confidence Game	0	0	0	0
Credit Card/ATM Fraud	0	0	0	0
Impersonation	0	0	0	0
Welfare Fraud	0	0	0	0
Wire Fraud	0	0	0	0

Forest Park Southeast: Property Crimes

Crime	Jan	Feb	Mar	Total
Identity Theft	0	0	0	0
Hacking/Computer Invasion	0	0	0	0
Embezzlement	0	0	0	0
Stolen Property Offenses	0	0	1	1
Destruction/Damage/Vandalism of Property	11	20	15	46
Bribery	0	0	0	0
Bad Checks	0	0	0	0
Total	29	43	38	110

Forest Park Southeast: Society Crimes

Crime	Jan	Feb	Mar	Total
Drug/Narcotic Violations	0	1	1	2
Drug Equipment Violations	0	0	1	1
Pornography/Obscene Material	0	0	0	0
Betting/Wagering	0	0	0	0
Operating/Promoting/Assisting Gambling	0	0	0	0
Gambling Equipment Violations	0	0	0	0
Sports Tampering	0	0	0	0
Prostitution	0	0	0	0
Assisting or Promoting Prostitution	0	0	0	0
Purchasing Prostitution	0	0	0	0
Weapons Law Violations	0	1	2	3
Animal Cruelty	0	0	0	0
Curfew/Loitering/Vagrancy Violations	0	0	0	0
Disorderly Conduct	1	0	0	1
Driving Under the Influence	0	0	0	0
Drunkenness	0	0	0	0
Family Offenses, Nonviolent	0	0	0	0
Liquor Law Violations	0	0	0	0
Peeping Tom	0	0	0	0
Trespass of Real Property	0	0	1	1
Total	1	2	5	8

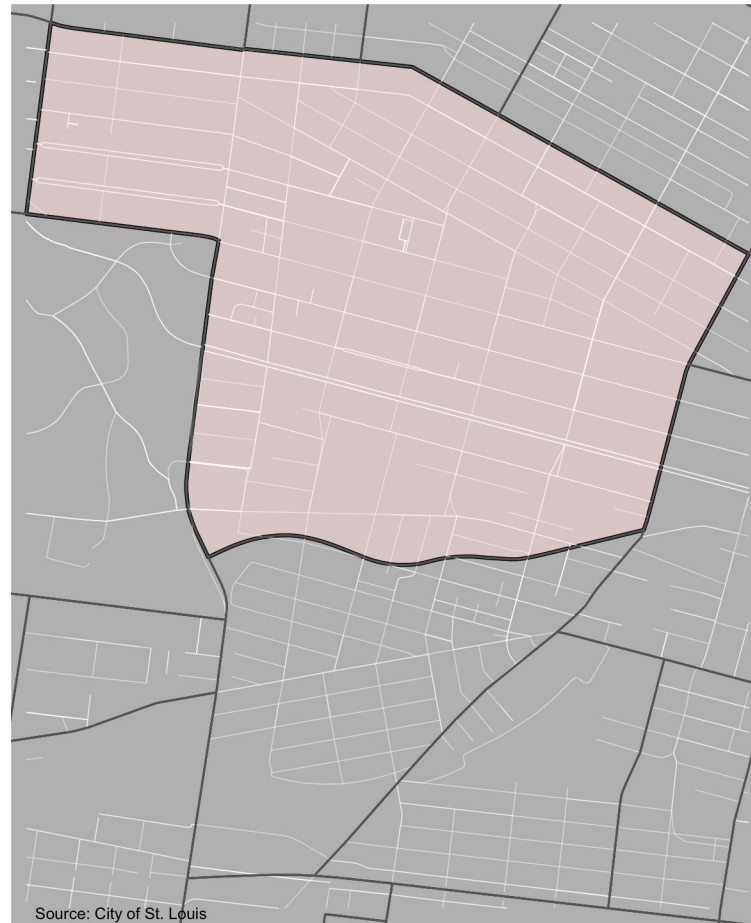
Forest Park Southeast: Person Crimes

Crime	Jan	Feb	Mar	Total
Murder and Nonnegligent Manslaughter	0	0	0	0
Negligent Manslaughter	0	0	0	0
Justifiable Homicide	0	0	0	0
Suicide	0	0	0	0
Kidnapping/Abduction	0	0	0	0
Rape	0	0	0	0
Sodomy	0	0	0	0
Sexual Assault with an Object	0	0	0	0
Fondling	0	0	0	0
Aggravated Assault	0	1	3	4
*Aggravated Assault with Firearm	0	0	3	3
Simple Assault	3	1	4	8
Intimidation	0	1	0	1
Incest	0	0	0	0
Statutory Rape	0	0	0	0
Human Trafficking, Commercial Sex Acts	0	0	0	0
Human Trafficking, Involuntary Servitude	0	0	0	0
Total	3	3	10	16

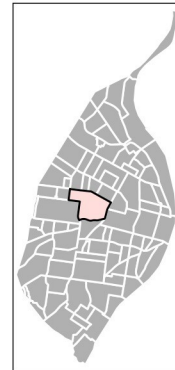
Forest Park Southeast: Unspecified Crimes

Crime	Jan	Feb	Mar	Total
All Other Offenses	6	6	10	22
Total	6	6	10	22

Central West End



Source: City of St. Louis



Central West End: Month Summary Notes

- ▶ **176 total crimes in March 2022**
- ▶ **39% change** compared to March 2021 (127 total crimes)
 - ▶ **37 crime(s) against persons** in March 2022
 - ▶ **825% change** compared to March 2021 (4 crimes against persons)
 - ▶ **17 crime(s) against society** in March 2022
 - ▶ **6% change** compared to March 2021 (16 crimes against society)
 - ▶ **96 crime(s) against property** in March 2022
 - ▶ **16% change** compared to March 2021 (83 crimes against property)
 - ▶ **26 unspecified crime(s)** in March 2022
 - ▶ **8% change** compared to March 2021 (24 unspecified crimes)

Central West End: Year to Date Summary Notes

- ▶ **508 total crimes in 2022**
- ▶ **26% change** compared to this time in 2021 (404 total crimes)
 - ▶ **79 crime(s) against persons** in 2022
 - ▶ **93% change** compared to this time in 2021 (41 crimes against persons)
 - ▶ **42 crime(s) against society** in 2022
 - ▶ **-34% change** compared to this time in 2021 (64 crimes against society)
 - ▶ **328 crime(s) against property** in 2022
 - ▶ **33% change** compared to this time in 2021 (246 crimes against property)
 - ▶ **59 unspecified crime(s)** in 2022
 - ▶ **11% change** compared to this time in 2021 (41 unspecified crimes)

Central West End

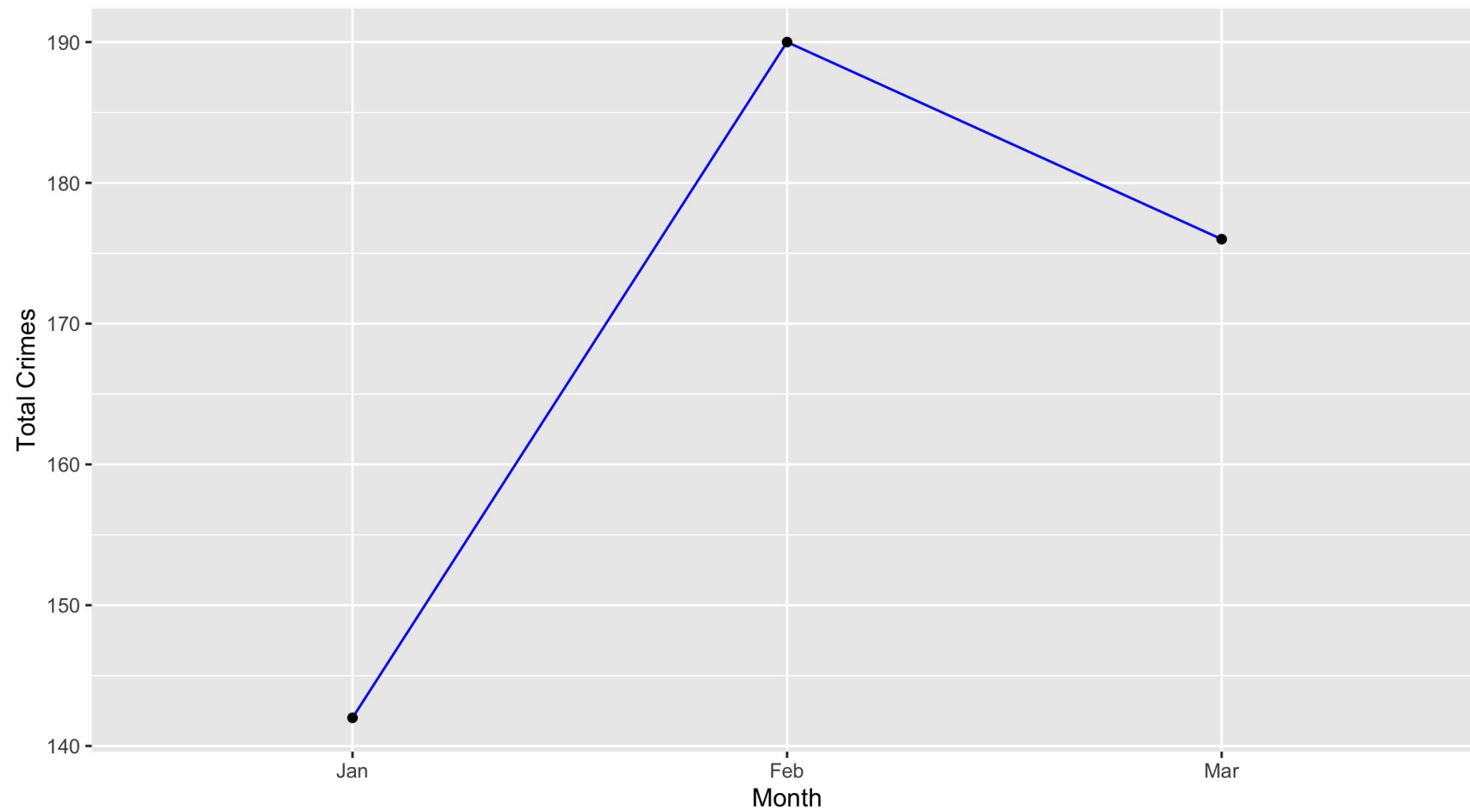
2022

Type of Crime	Jan	Feb	Mar	Total
Person	12	30	37	79
Property	101	131	96	328
Society	9	16	17	42
Unspecified	20	13	26	59
Total	142	190	176	508

2021

Type of Crime	Jan	Feb	Mar	Total
Person	21	16	4	41
Property	95	68	83	246
Society	24	24	16	64
Unspecified	20	9	24	53
Total	160	117	127	404

Central West End



Central West End: Property Crimes

Crime	Jan	Feb	Mar	Total
Robbery	3	1	3	7
Arson	0	0	0	0
Extortion/Blackmail	0	0	0	0
Burglary/Breaking and Entering	6	6	9	21
Pocket-picking	0	0	0	0
Purse-snatching	0	0	0	0
Shoplifting	1	3	1	5
Theft From Building	16	10	7	33
Theft From Coin-Operated Machine or Device	0	0	0	0
Theft From MV	24	27	25	76
Theft From MV Parts/Accessories	6	20	9	35
All Other Larceny	5	4	10	19
MV Theft	9	15	10	34
Counterfeiting/Forgery	1	2	0	3
False Pretense/Swindle/Confidence Game	0	0	0	0
Credit Card/ATM Fraud	2	0	2	4
Impersonation	0	0	0	0
Welfare Fraud	0	0	0	0
Wire Fraud	0	0	0	0

Central West End: Property Crimes

Crime	Jan	Feb	Mar	Total
Identity Theft	0	0	0	0
Hacking/Computer Invasion	0	0	0	0
Embezzlement	0	0	0	0
Stolen Property Offenses	0	0	1	1
Destruction/Damage/Vandalism of Property	28	43	19	90
Bribery	0	0	0	0
Bad Checks	0	0	0	0
Total	101	131	96	328

Central West End: Society Crimes

Crime	Jan	Feb	Mar	Total
Drug/Narcotic Violations	0	2	4	6
Drug Equipment Violations	0	0	1	1
Pornography/Obscene Material	0	0	0	0
Betting/Wagering	0	0	0	0
Operating/Promoting/Assisting Gambling	0	0	0	0
Gambling Equipment Violations	0	0	0	0
Sports Tampering	0	0	0	0
Prostitution	0	0	0	0
Assisting or Promoting Prostitution	0	0	0	0
Purchasing Prostitution	0	0	0	0
Weapons Law Violations	5	6	3	14
Animal Cruelty	0	0	0	0
Curfew/Loitering/Vagrancy Violations	0	0	1	1
Disorderly Conduct	2	4	7	13
Driving Under the Influence	0	1	0	1
Drunkeness	0	0	0	0
Family Offenses, Nonviolent	0	0	0	0
Liquor Law Violations	0	0	0	0
Peeping Tom	0	0	0	0
Trespass of Real Property	2	3	1	6
Total	9	16	17	42

Central West End: Person Crimes

Crime	Jan	Feb	Mar	Total
Murder and Nonnegligent Manslaughter	0	0	2	2
Negligent Manslaughter	0	0	0	0
Justifiable Homicide	0	0	0	0
Suicide	0	0	0	0
Kidnapping/Abduction	0	0	0	0
Rape	0	0	1	1
Sodomy	0	1	0	1
Sexual Assault with an Object	0	0	0	0
Fondling	0	0	0	0
Aggravated Assault	3	7	8	18
*Aggravated Assault with Firearm	1	6	6	13
Simple Assault	5	16	19	40
Intimidation	3	0	0	3
Incest	0	0	1	1
Statutory Rape	0	0	0	0
Human Trafficking, Commercial Sex Acts	0	0	0	0
Human Trafficking, Involuntary Servitude	0	0	0	0
Total	12	30	37	79

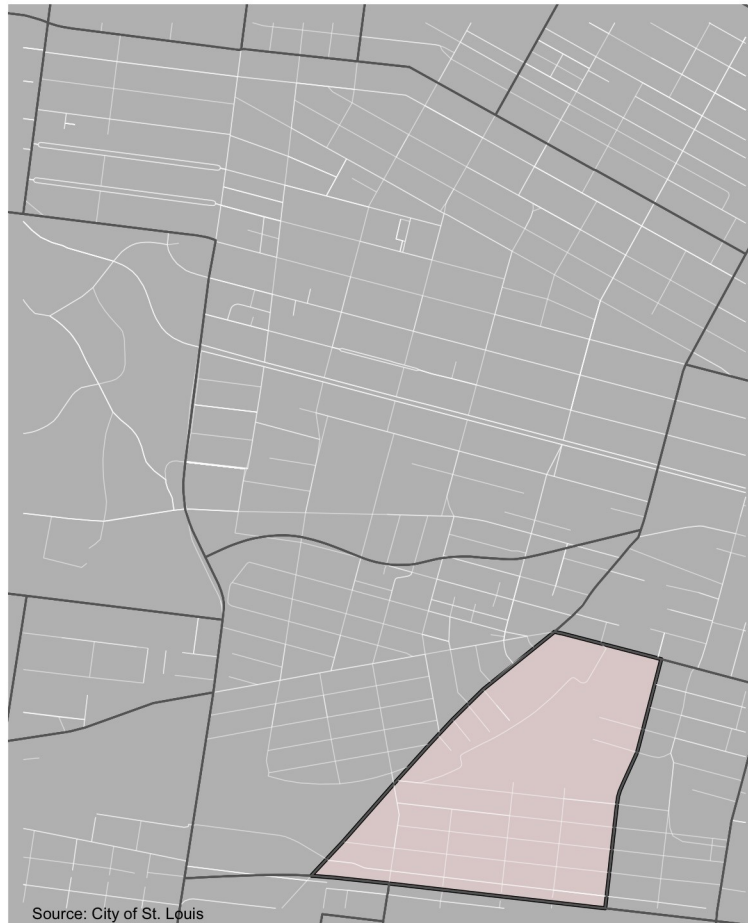
Central West End: Unspecified Crimes

Crime	Jan	Feb	Mar	Total
All Other Offenses	20	13	26	59
Total	20	13	26	59

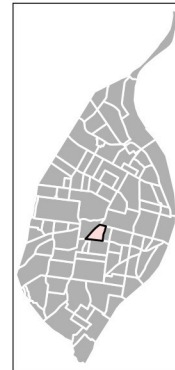


Neighboring Geographies

Botanical Heights



Source: City of St. Louis



Botanical Heights: Month Summary Notes

- ▶ **22 total crimes in March 2022**
- ▶ **100% change** compared to March 2021 (11 total crimes)
 - ▶ **5 crime(s) against persons** in March 2022
 - ▶ **Infinite change** compared to March 2021 (0 crimes against persons)
 - ▶ **1 crime(s) against society** in March 2022
 - ▶ **0% change** compared to March 2021 (1 crimes against society)
 - ▶ **15 crime(s) against propety** in March 2022
 - ▶ **67% change** compared to March 2021 (9 crimes against property)
 - ▶ **1 unspecified crime(s)** in March 2022
 - ▶ **0% change** compared to March 2021 (1 unspecified crimes)

Botanical Heights: Year to Date Summary Notes

- ▶ **60 total crimes in 2022**
- ▶ **76% change** compared to this time in 2021 (34 total crimes)
 - ▶ **10 crime(s) against persons** in 2022
 - ▶ **150% change** compared to this time in 2021 (4 crimes against persons)
 - ▶ **3 crime(s) against society** in 2022
 - ▶ **-25% change** compared to this time in 2021 (4 crimes against society)
 - ▶ **43 crime(s) against property** in 2022
 - ▶ **95% change** compared to this time in 2021 (22 crimes against property)
 - ▶ **4 unspecified crime(s)** in 2022
 - ▶ **0% change** compared to this time in 2021 (4 unspecified crimes)

Botanical Heights

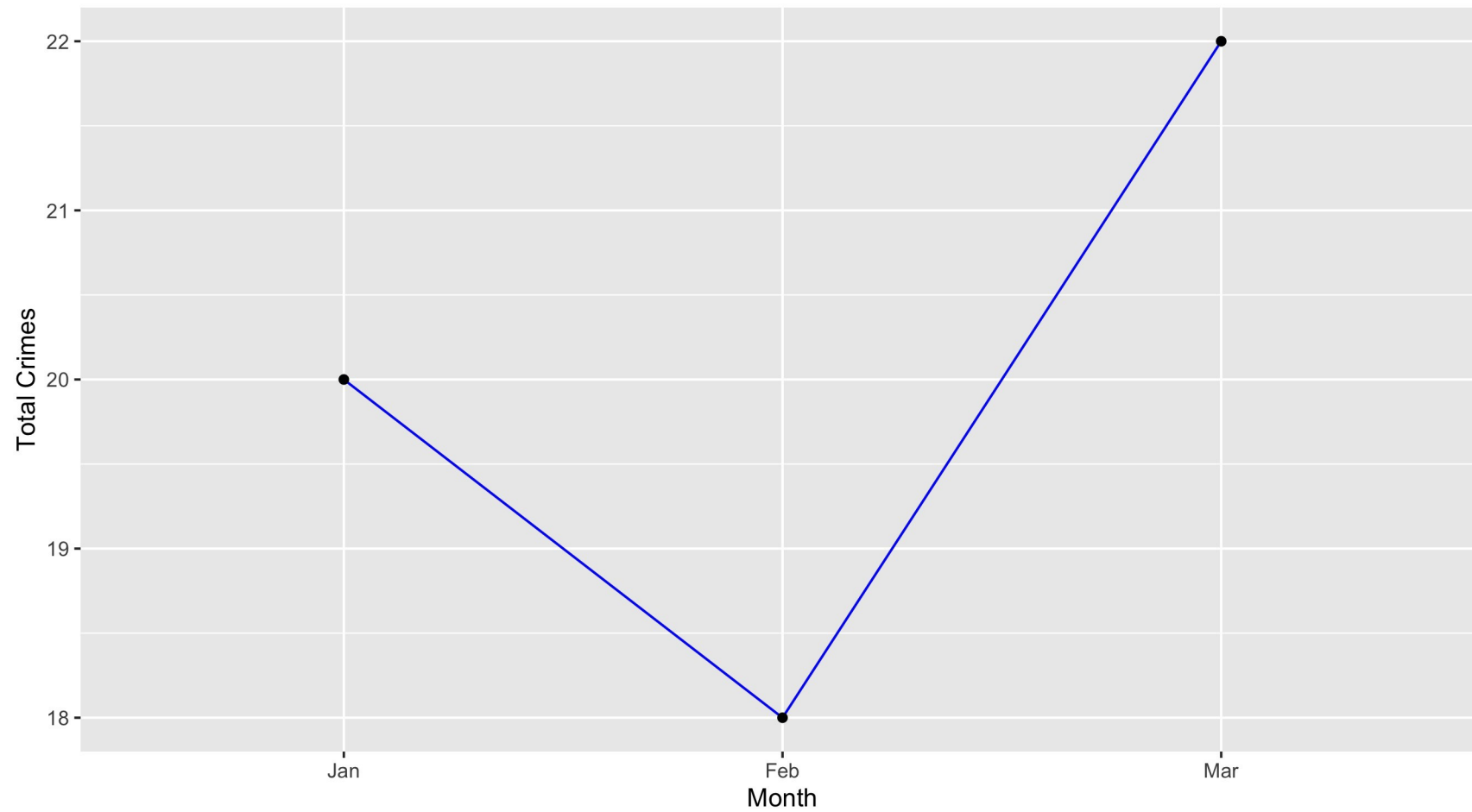
2022

Type of Crime	Jan	Feb	Mar	Total
Person	4	1	5	10
Property	14	14	15	43
Society	2	0	1	3
Unspecified	0	3	1	4
Total	20	18	22	60

2021

Type of Crime	Jan	Feb	Mar	Total
Person	1	3	0	4
Property	4	9	9	22
Society	1	2	1	4
Unspecified	3	0	1	4
Total	9	14	11	34

Botanical Heights



Botanical Heights: Property Crimes

Crime	Jan	Feb	Mar	Total
Robbery	0	0	0	0
Arson	0	0	0	0
Extortion/Blackmail	0	0	0	0
Burglary/Breaking and Entering	1	1	2	4
Pocket-picking	0	0	0	0
Purse-snatching	0	0	0	0
Shoplifting	1	0	0	1
Theft From Building	0	0	0	0
Theft From Coin-Operated Machine or Device	0	0	0	0
Theft From MV	5	5	4	14
Theft From MV Parts/Accessories	1	1	1	3
All Other Larceny	1	1	1	3
MV Theft	1	2	0	3
Counterfeiting/Forgery	0	0	0	0
False Pretense/Swindle/Confidence Game	0	0	0	0
Credit Card/ATM Fraud	0	0	0	0
Impersonation	0	0	0	0
Welfare Fraud	0	0	0	0
Wire Fraud	0	0	0	0

Botanical Heights: Property Crimes

Crime	Jan	Feb	Mar	Total
Identity Theft	0	0	0	0
Hacking/Computer Invasion	0	0	0	0
Embezzlement	0	0	0	0
Stolen Property Offenses	0	0	0	0
Destruction/Damage/Vandalism of Property	4	4	7	15
Bribery	0	0	0	0
Bad Checks	0	0	0	0
Total	14	14	15	43

Botanical Heights: Society Crimes

Crime	Jan	Feb	Mar	Total
Drug/Narcotic Violations	0	0	0	0
Drug Equipment Violations	0	0	0	0
Pornography/Obscene Material	0	0	0	0
Betting/Wagering	0	0	0	0
Operating/Promoting/Assisting Gambling	0	0	0	0
Gambling Equipment Violations	0	0	0	0
Sports Tampering	0	0	0	0
Prostitution	0	0	0	0
Assisting or Promoting Prostitution	0	0	0	0
Purchasing Prostitution	0	0	0	0
Weapons Law Violations	0	0	1	1
Animal Cruelty	0	0	0	0
Curfew/Loitering/Vagrancy Violations	0	0	0	0
Disorderly Conduct	1	0	0	1
Driving Under the Influence	0	0	0	0
Drunkenness	0	0	0	0
Family Offenses, Nonviolent	0	0	0	0
Liquor Law Violations	0	0	0	0
Peeping Tom	0	0	0	0
Trespass of Real Property	1	0	0	1
Total	2	0	1	3

Botanical Heights: Person Crimes

Crime	Jan	Feb	Mar	Total
Murder and Nonnegligent Manslaughter	0	0	0	0
Negligent Manslaughter	0	0	0	0
Justifiable Homicide	0	0	0	0
Suicide	0	0	0	0
Kidnapping/Abduction	0	0	0	0
Rape	0	0	0	0
Sodomy	0	0	0	0
Sexual Assault with an Object	0	0	0	0
Fondling	0	0	0	0
Aggravated Assault	2	0	2	4
*Aggravated Assault with Firearm	2	0	2	4
Simple Assault	0	1	1	2
Intimidation	0	0	0	0
Incest	0	0	0	0
Statutory Rape	0	0	0	0
Human Trafficking, Commercial Sex Acts	0	0	0	0
Human Trafficking, Involuntary Servitude	0	0	0	0
Total	4	1	5	10

Botanical Heights: Unspecified Crimes

Crime	Jan	Feb	Mar	Total
All Other Offenses	0	3	1	4
Total	0	3	1	4