

Fairfield Board of Education

Bus Routes - Color Codes

BOE Board of Education

DES C. J. Donald Elementary School

GOES Glen Oaks Elementary School

RES Robinson Elementary School

~~**FHMS** Forest Hills Middle School~~

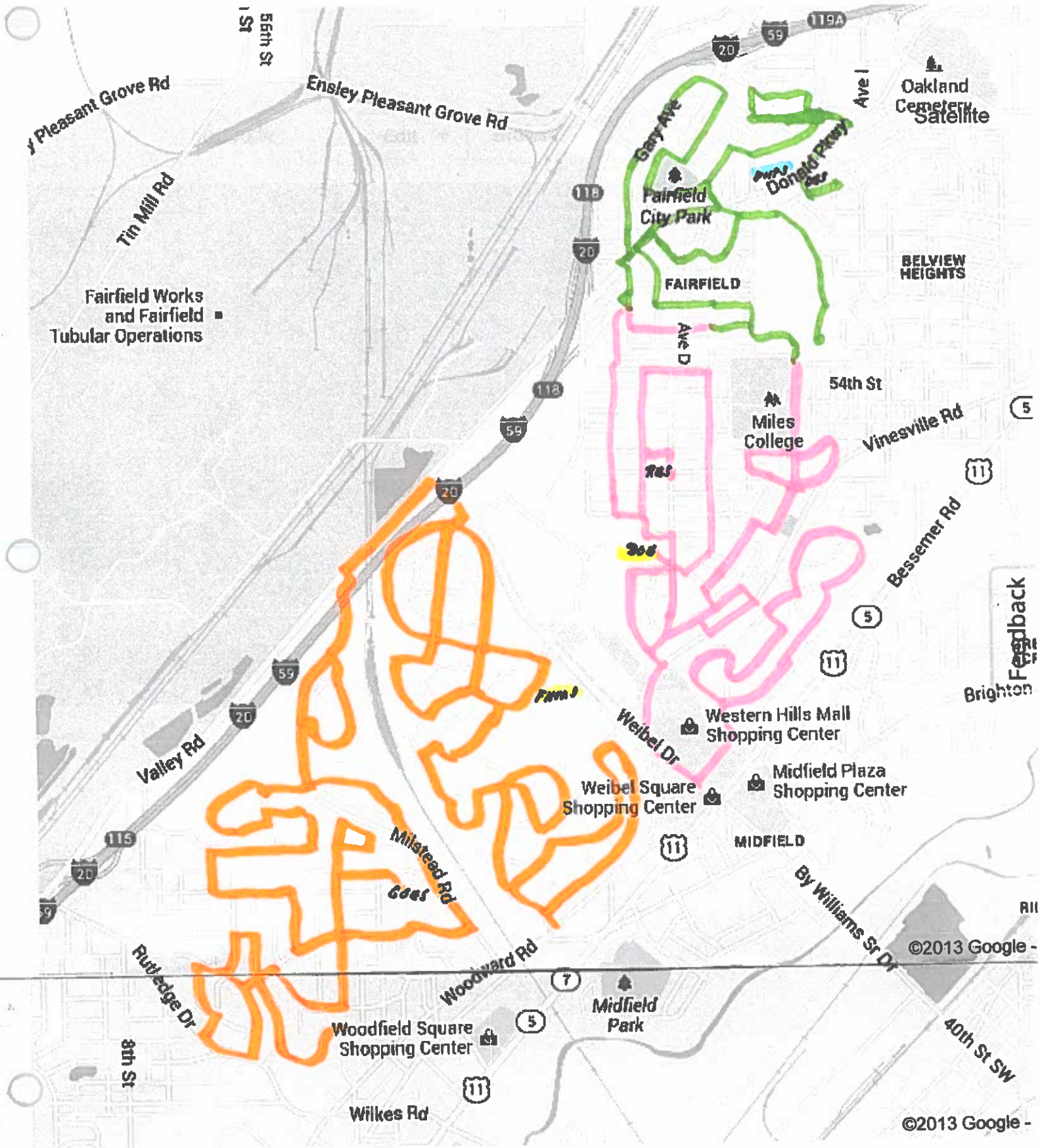
FHPS Fairfield High Preparatory School

ORIENTATION MAP

ADD NEW

Edit ▾

Browse



**GLEN OAKS ELEMENTARY SCHOOL
GLENN OAKS COMMUNITY
ROUTE 1(A) BUS 14-01
BUS DRIVER:**

PICK-UP TIMES	BUS STOPS	DROP-OFF TIMES
6:45 am	Partridge Ave and Westfield Drive	2:56 pm
6:46 am	929 Westfield Drive	2:58 pm
6:47 am	817 Westfield Drive	3:00 pm
6:49 am	619 Westfield Drive	3:03 pm
6:51 am	1000 Hillandale Dr. (Oakland Dr. side)	3:05 pm
6:53 am	900 Glen Oaks Drive (Hillandale Dr. Side)	3:06 pm
6:54 am	1000 Glen Oaks Drive	3:07 pm
6:55 am	800 Glen Crest Dr. (Park Ave. side)	3:08 pm
6:56 am	846 Park Ave.	3:09 pm
6:57 am	824 Fairfax Drive	3:11 pm
6:58 am	407 Glen Crest Drive	3:12 pm
6:59 am	345 Glen Crest Drive	3:13 pm
7:02 am	1184 Red Oak Circle	3:16 pm
7:05 am	Millstead Road and Post Oak Circle	3:17 pm
7:06 am	1101 Cambridge Circle	3:19 pm
7:08 am	1420 Cambridge Blvd	3:20 pm
7:10 am	924 Live Oak Circle	3:23 pm
7:11 am	400 Live Oak Circle	3:24 pm
7:13 am	1033 Grand oaks Road	3:25 pm
7:14 am	1016 Griswold Road (Glenfair Dr. Side)	3:26 pm
7:16 am	604 Glen Park Drive	3:29 pm
7:17 am	644 Glen Park Drive	3:30 pm
7:19 am	700 Fairfax Drive	2:55 pm
7:21 am	Chateau Glen Oaks-Stop sign facing Building 440	2:53 pm
7:27 am	GLEN OAKS ELEMENTARY SCHOOL	2:52 pm

GLEN OAKS ELEMENTARY SCHOOL (GOES)

GLEN OAKS COMMUNITY

ROUTE - BUS 1

1. 6:45 am Parkridge Ave and Westfield Drive
2. 6:46 am 929 Westfield Drive
3. 6:46 am 853 Westfield Drive
4. 6:47 am 817 Westfield Drive
5. 6:48 am 619 Westfield Drive
- Left on Swann Dr - go 1 block
- Left on Oakland Drive - go 1 block
- Left on Glen Oaks Drive
6. 6:49am 1020 Glen Oaks Drive
7. 6:50 am 1100 Glen Oaks Drive
- Right on Rutledge Drive
8. 6:51 am 1029 Rutledge Drive
- Right on Oakland Drive
9. 6:52 am 1000 Hillandale Dr (Oakland Dr. side)
- Left on Hillandale Drive
10. 6:53 am 900 Glen Oaks Drive (Hillandale Dr. side)
- Right on Glen Oaks Drive
11. 6:54 am 1000 Glen Oaks Drive
- Left on Glen Crest Dr. @ stop sign
- Right on Park Ave.
12. 6:55 am 800 Glen Crest Dr. (Park Ave. side)
13. 6:55 am 846 Park Ave.
- Left on Fairfax Drive
14. 6:56 am 824 Fairfax Drive
- Right on Glen Crest Drive
15. 6:57 am 407 Glen Crest Drive
16. 6:58 am 345 Glen Crest Drive

17. 6:59 am 221 Glen Crest Drive
18. 6:59am Glen Crest Drive and Millstead Road
Left on Millstead Road - go to first right
Right on Red Oak Circle
19. 7:01 am 1184 Red Oak Circle
20. 7:02 am 1120 Red Oak Circle
Right on Millstead Road
21. 7:03 am Millstead Road and Post Oak Circle
Right on Cambridge Way
Immediate Right on Cambridge Blvd.
22. 7:04 am 1496 Cambridge Blvd.
23. 7:05 am 1101 Cambridge Circle
24. 7:06 am 1420 Cambridge Blvd
Left on Millstead Road and go to first right
Right on Oak Hill Road - go to second right
Right on Live Oak Circle
25. 7:07 am 924 Live Oak Circle
26. 7:08 am 636 Live Oak Circle
27. 7:09 am 400 Live Oak Circle
Left at the T (still Live Oak Circle)
Immediate Right on Grand Oaks Road
28. 7:10 am 1033 Grand Oaks Road
Right on Glenfair Drive
29. 7:11 am 1016 Griswold Road (Glenfair Dr. side)
Right on Griswold Road
30. 7:12 am 800 Griswold Road
Left on Muir Dr. to T at top of hill
Left on Highland Drive
31. 7:13 am 500 Westfield Dr. (Highland Drive side)
Right on Glen Park Drive
32. 7:14 am 604 Glen Park Drive
33. 7:15 am 644 Glen Park Drive

Left on Glen Crest Drive - go to second left

Left on Fairfax Drive

34. 7:16 am 700 Fairfax Drive

To GOES if needed. Right on Highland drive to 2nd right

Exit GOES to left, go to 1st right and turn right on Fairfax Dr.

Add 4 minutes to route time if stop is needed

35. 7:17 am 1200 Highland Ave. (Fairfax Dr. side)

First right into Chateau Glen Oaks

36. 7:18 am Chateau Glen Oaks (at stop sign facing Building 440)

Make 2 quick lefts

Left on Fairfax Dr. and immediate pick up

37. 7:20 am Glen Fair Apartments on Fairfax Drive

Left on Highland Ave

39. 7:23 am GOES on right

ALLOW 2 MINUTES TO DISCHARGE STUDENTS AND CHECK BUS FOR ARTICLES

GRAN OAKS Community - GOES

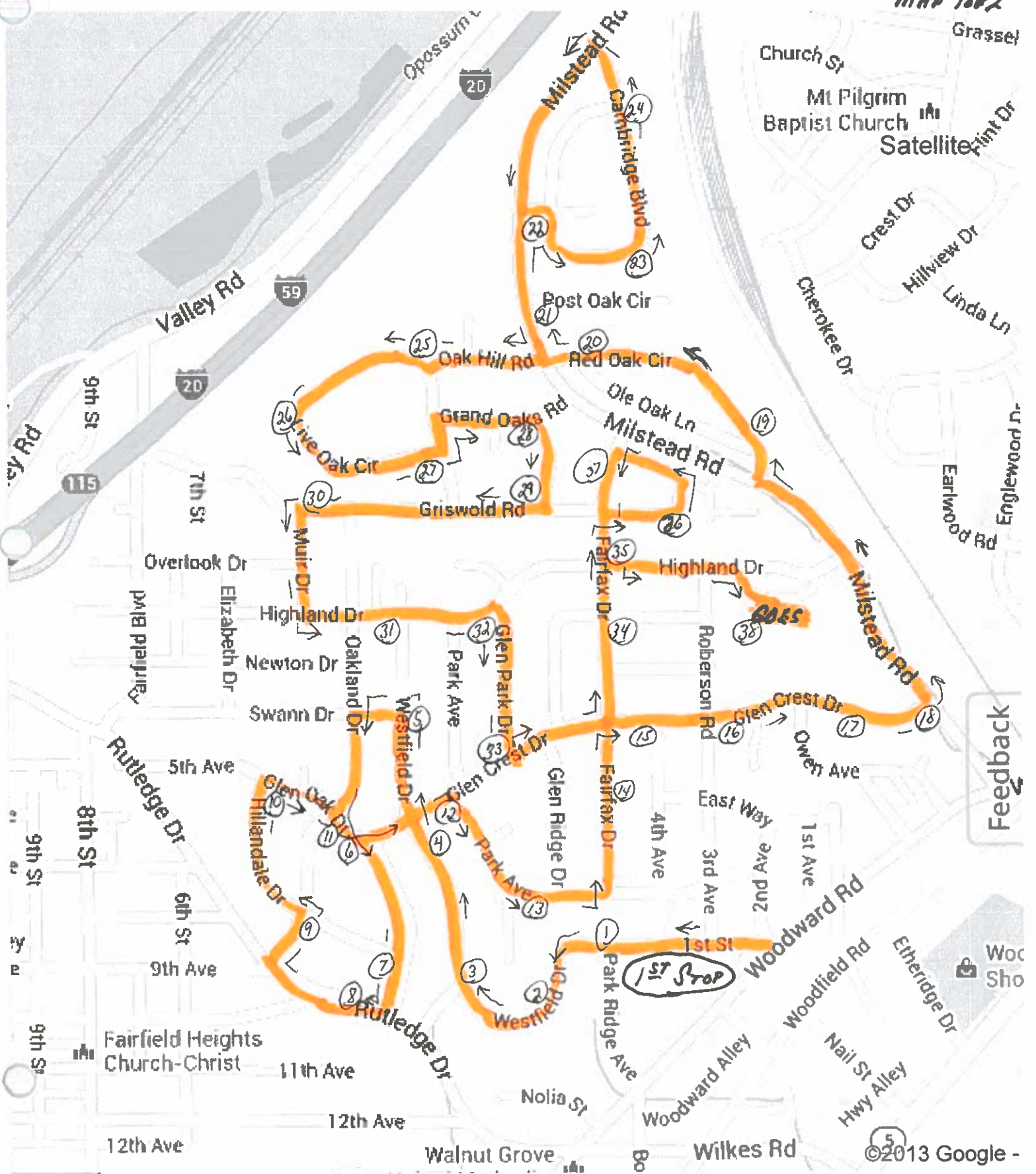
ADD NEW

Edit

Browse

291
1

MND 1002



GLEN OAKS ELEMENTARY SCHOOL - (GOES)

FAIR OAKS AND FOREST HILLS COMMUNITIES

ROUTE - BUS 3

Exit BOE right on Ave. D

Left on **Terrace Court** then Right on **Martin Luther King Drive**

Cross Aaron Aronov Drive and go to 4th right at Fire Station

Right on **Englewood Drive** then right on **White Oaks Road**

1. 6:45 am 7421 White Oaks Road
2. 6:46 am 7329 Westmoreland Drive (White Oaks Rd. side)

Right on Westmoreland Drive

3. 6:47 am 7305 Westmoreland Drive
4. 6:47 am 7205 Westmoreland Drive
5. 6:48 am 7105 Westmoreland Drive

Right on Wedgewood Drive

Ridge on Pine Tree Lane

6. 6:49 am 7112 Pine Tree Lane
7. 6:50 am 7208 Pine Tree Lane
8. 6:51 am 109 Maddox Way (Pine Tree Ln. side)
9. 6:52 am 7316 Pine Tree Lane
10. 6:52 am 7344 Pine Tree Lane

Right on Englewood Drive

11. 6:53 am 125 Englewood Drive
12. 6:54 am 7313 Earlwood Road (Englewood Dr. side)
13. 6:55 am 317 Englewood Drive

Right on Fair Oaks Drive

14. 6:56 am 308 Fair Oaks Drive
15. 6:57 am 220 Fair Oaks Drive

Right on Westmoreland Drive

16. 6:58 am 7416 Westmoreland Drive
17. 6:58 am 7440 Westmoreland Drive

Left on Fair Oaks Drive

18. 6:59 am 401 Fair Oaks Drive

Left on Earlwood Road

19. 6:59 am 500 Fair Oaks Dr. (Earlwood Road side)

Right on Fair Oaks Drive

20. 7:00 am 528 Fair Oaks Drive

Left on Cherokee Drive

21. 7:01 am 517 Fair Oaks Drive (Cherokee Drive side)

Right on Crest Drive

22. 7:02 am 509 Crest Drive

Right on Hillview Drive

23. 7:03 am 424 Hillview Drive

24. 7:03 am 312 Hillview Drive

Left on Ridgewood Ave at triangle

Right on Seminole Circle (at Mt. Pilgrim Bapt Church)

25. 7:04 am Grasselli Rd. and Seminole Circle (Apts. on Seminole Circle side)

Right on Grasselli Road

Right on Ridgewood Ave.

26. 7:06 am Grasselli Road and Ridgewood Ave. (Apts Office)

27. 7:06 am 209 Ridgewood Ave.

28. 7:07 am Ridgewood Ave. and Seminole Circle (Mt. Pilgrim Bapt. Church)

29. 7:08 am 445 Ridgewood Ave.

Right on Cherokee Drive

30. 7:09 am 6601 Cherokee Drive

Right on Church Street

31. 7:10 am 300 Church Street

Left on Forest Drive

32. 7:11 am Grasselli Road and Forest Drive (Rainbow Food Mart)

Left on Grasselli Road

33. 7:12 am 6601 Grasselli Road

34. 7:12 am 720 Autauga Way (Seminole Circle side)
35. 7:13 am 617 Seminole Circle
36. 7:14 am 549 Seminole Circle
37. 7:15 am 541 Seminole Drive (Seminole Circle side)

Right on Grasselli Road

Right on Forest Drive

38. 7:16 am 500 Seminole Drive (Forest Drive side)
39. 7:16 am 6601 Forest Drive
40. 7:17 am Forest Drive and Oceola Circle

Left on Aaron Aronov Drive

Left on Valley Road at the T

Left on Millstead Road (1st left after going under train tressels)

Right on Fairfax Drive @ tennis courts

Left on Highland Drive

41. 7:23 am GOES on right

ALLOW 2 MINUTES TO DISCHARGE STUDENTS AND CHECK FOR ARTICLES

GOES - FAIR OAKS & FOREST HILLS

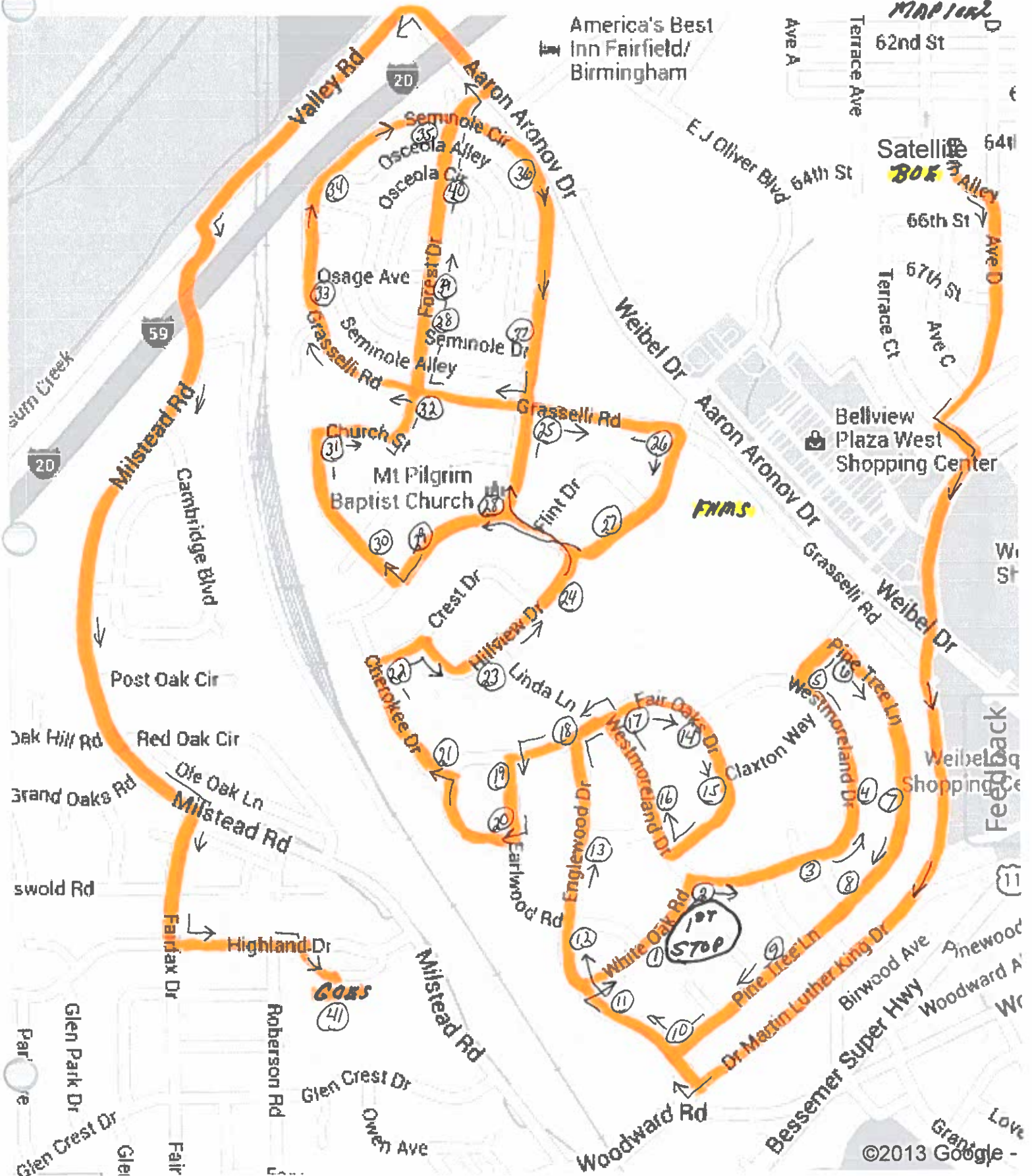
ADD NEW

Edit

Browse

Bus 3

MAP 1000



RES, FEMS, AND FHPS
BELWOOD AND INTERURBAN HEIGHTS
ROUTE - BUS 5

Exit BOE . Right on Ave. D

Left on **Terrace Court**, then Right on **Martin Luther King Drive**

Left on **Aaron Aronov Drive**, then Left at **Western Hills Mall** (1st left after main entrance)

Circle perimeter right of mall to **back entrance** to Belwood community. Take left.

○ Right on Beacon Drive

1. 6:45 am 729 Beacon Drive

2. 6:46 am 809 Beacon Drive

3. 6:47 am 837 Beacon Drive

Right on Belwood Circle (turns into Greenbriar Road)

4. 6:48 am 625 Greenbriar Road

Right on Belwood Circle go to the 1st left

Left on Belwood Circle (also Belwood Circle)

5. 6:49 am 771 Belwood Circle

Right on Sherwood Road

6. 6:50 am 732 Sherwood Road

Right on Belwood Circle

7. 6:51 am 739 Belwood Circle

Left on Willowbrook Road

8. 6:52 am 566 Willowbrook Road

Left on Beacon Drive

9. 6:52 am 724 Belwood Circle (Beacon Dr. side)

Right on Belwood Circle

Right in back entrance to mall. Go left around perimeter to front and exit.

Right on Aaron Aronov Drive

Right on Martin Luther King Drive

Left on Terrace Court

10. 6:57 am 307 67th Street (Terrace Court side)
Circle right onto 66th Street
11. 6:58 am 6601 Ave. C (66th Street side)
Right on Ave. D
12. 6:59 am 328 67th Street (Ave D side)
Sharp left on Myron Massey Blvd.
13. 7:00 am 6801 Myron Massey Blvd
14. 7:01 am Myron Massey Blvd. and 66th Street
Right on **66th Street**. Then right on **Martin Luther King Drive**
15. 7:02 am 6611 Martin Luther King Drive
Right on **66th Place**. Then right on **Myron Massey Blvd**.
Left on 66th Street
Right on Court F
16. 7:04 am 6518 Court F
17. 7:05 am Court F and Jerry Coleman Street
Right on **Jerry Coleman Street**. Then **left on Myron Massey Blvd**.
18. 7:06 am Myron Massey Blvd and 61st Street
Right on 60th Place that bends left on Ave. H
Left on 60th Street
19. 7:07 am 60th Street and Court G
60th Street makes quick right then left at Myron Massey Blvd
20. 7:08 am 712 60th Street
Left on **Ave F**, then Left on **61st Street**
21. 7:09 am 713 61st Street
Left on Myron Massey Blvd
22. 7:10 am Myron Massey Blvd and 55th Street (Parking area)
Right on **Ave. F**. Then left on **54th Street**

23. 7:12 am 54th Street and Ave. E (Church of God)
Right on Court B
24. 7:14 am Court B and 53rd Street (Fire and Police Station)
Sharp Left on **Belrosa Terrace** at triangle, then immediate left on **Terrace Ave.**
25. 7:15 am 5523 Terrace Ave.
26. 7:16 am Terrace Ave. and 59th Street
27. 7:17 am Terrace Ave. and 62nd Street
Left on Jerry Coleman Street
28. 7:18 am Jerry Coleman Street and Ave. C (Galilee Bapt parking)
Left on Ave. C
29. 7:19 am Ave. C and 57th Street (Jones Chaple AME Church parking)
Right on **56th Street**. Then Right on **Ave. E**
30. 7:21 am Ave. E and 58th Street (Crumbey Bethel Primitive Bapt)
31. 7:22 am Ave. E and 61st Street
32. 7:23 am 6513 Ave. E (St. Paul AME Church)
Right on **66th Street**. Then Right on **Ave. D**
Left on **64th Street**. Then Right on **Ave. C**
Right on 60th Street
Right on Ave. D to RES
33. 7:26 am **RES** on right

ALLOW 2 MINUTES TO DISCHARGE STUDENTS
Go to FHMS. Exit RES right on Ave. D (see mapquest for directions)
- ~~34~~ 7:32 am **FHMS** on right.

ALLOW 3 MINUTES TO DISCHARGE STUDENTS.
Go to FHPS. Exit left on Grasselli Road (see mapquest in front of manual for directions)
- ~~35~~ 7:45 am **FHPS** on the left. DISCHARGE STUDENTS AND CHECK FOR ARTICLES
Return to BOE (see mapquest in front of manual for directions)

PHPS
FHM

RES - Belwood & Interurban Heights

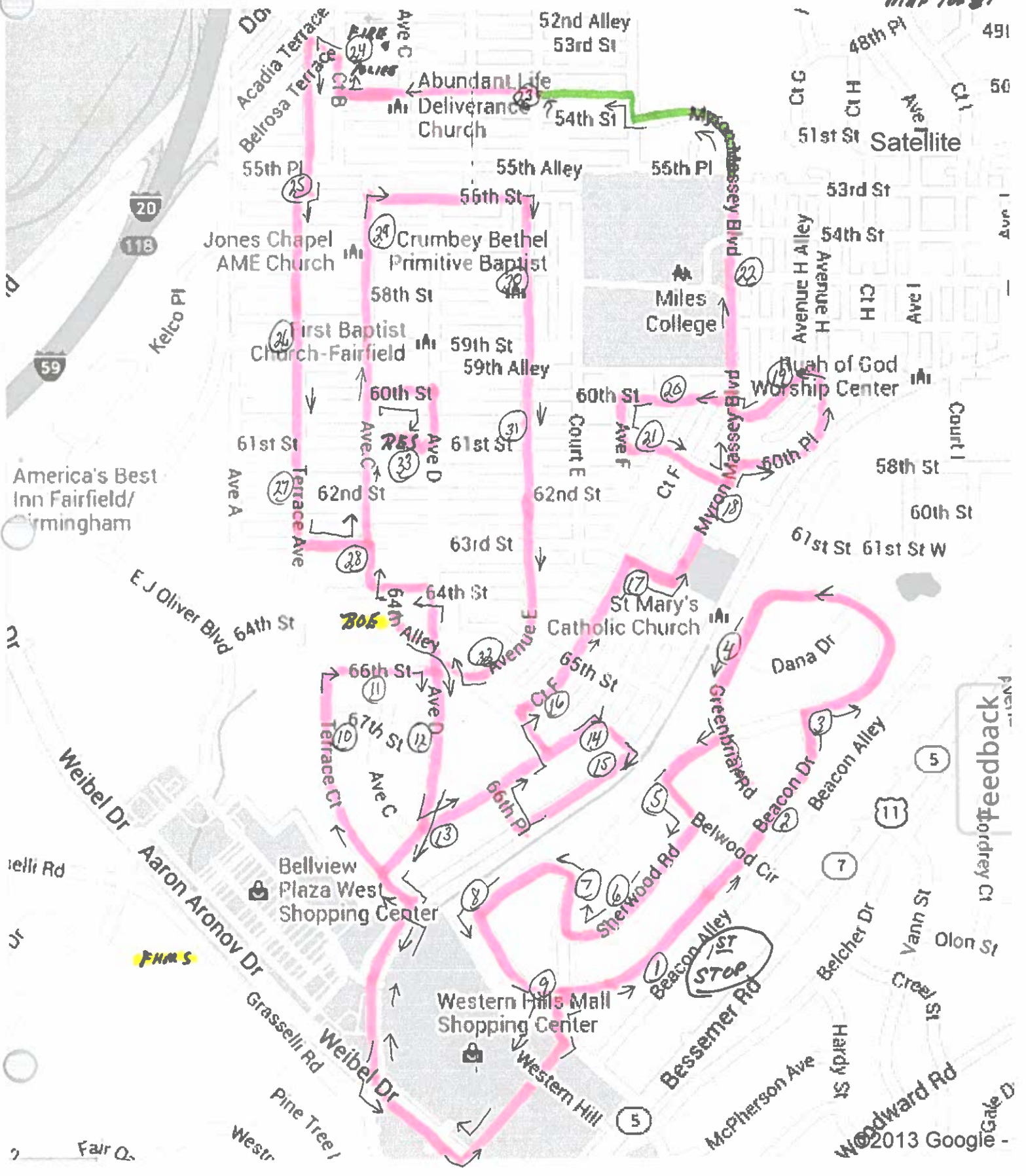
ADD NEW

Edit

Browse

BUS
54

Map 10001



feedback

DES, FPM, AND FHPS
DOWNTOWN AND DONALD COMMUNITIES
ROUTE - BUS 3

Exit BOE left on Ave D. Then right on **64th Street**.

Left on **Court F**. Then right on **Jerry Coleman Street (63rd Street)**.

Left on Myron Massey Blvd.

1. 7:00 am Myron Massey Blvd. and 55th Place

2. 7:01 am Myron Massey Blvd. and Ave. F

Right on Ave. F. Then left on 53rd Street (blind spot)

3. 7:03 am 512 53rd Street

4. 7:04 am 53rd Street and Ave D (Pleasant Grove Bapt. parking)

Right on Ave. C

Right on Valley Road. Then 1st right on Hillside Drive.

5. 7:05 am Valley Road and Hillside Drive

6. 7:06 am 5174 Hillside Drive

Left on Farrell Ave.

7. 7:07 am Farrell Ave. and Oak Place

Right on Lloyd Nolan Parkway

Right on Court G

8. 7:08 am 4912 Court G

Turn around at circle and reverse route

Left on Lloyd Nolan Parkway

9. 7:10 am 660 Lloyd Nolan Parkway

10. 7:11 am 526 Lloyd Nolan Parkway

Left on Debardeleben Ave. @ corner of City Park



11. 7:13 am Debardeleben Ave. and Cross Street

Right on Carnegie Ave.

Right then immediate left on Lloyd Nolan Parkway (at Post Office)

12. 7:14 am Lloyd Nolan Parkway and 44th Street

13. 7:15 am Lloyd Nolan Parkway and 41st Street

- Left on 41st Street. Then left on Gary Ave. at red light.
14. 7:16 am Gary Ave. and 43rd Street
15. 7:18 am Gary Ave. and 49th Street
16. 7:19 am 5112 Gary Ave. (Kid's Inc.)
- Gary Ave. merges with Valley Rd.
- Immediate Left on 52nd Street @ red light
- Stright to Court B (52nd Street turns into Court B)
- Right on 53rd Street and around triangle back to Court B
- Left on Court B for pick up
17. 7:21 am Court B and 53rd Street (Fire and Police Station)
- Right on Valley Road for 2 red lights
- Left on Lloyd Nolan Parkway
- Right on Debardeleben Ave.
18. 7:23 am Debardeleben Ave. and 43rd Street
- Right on 43rd Street
19. 7:24 am 704 43rd Street
20. 7:25 am 4128 Court G
- Left on 40th Place and immediate Right on 40th Way
- Left on 40 th Street
21. 7:26 am 40th Way and 40th Street
22. 7:27 am 40 th Street and 39th Place
- Left on Ave. F, then immediate left on 40th Place
- Right on Valley Road to DES
23. 7:30 am **DES** on left
- ALLOW 2 MINUTES TO DISCHARGE STUDENTS
- Go to FHMS (See mapquest for directions) exit DES to the left on Valley Rd.
-  7:45 am **FHMS** - ALLOW 3 MINUTES TO DISCHARGE STUDENTS
- Go to FHPS (See mapquest in front of manual for directions)
-  8:00 am **FHPS** - DISCHARGE STUDENTS AND CHECK FOR ARTICLES
- RETURN TO BOE (See mapquest in front of manual for directions)

FHPS
FHPS
DES - DOWNTOWN & DONALD COMMUNITIES

ADD NEW

Edit

Browse

BUS
38

MAP 1 OF 1

